# **SECTION 2: PART A**

# **SERVICE SPECIFICATION FOR ROUTE Nos. 73 & N73**

# CONTENTS

|      |                               | Page |
|------|-------------------------------|------|
| 1.   | Tenders Required              | 2    |
| 2.   | Proposed Changes              | 2    |
| 3.   | Terminals                     | 3    |
| 4.   | Days of Operation             | 4    |
| 5.   | Vehicle Type                  | 5    |
| 6.   | Frequencies                   | 6    |
| 7.   | Minimum Performance Standards | 13   |
| 8.   | Running Times                 | 14   |
| 9.   | Layovers                      | 14   |
| 10.  | Timing Constraints            | 15   |
| 11.  | Control Strategy              | 15   |
| 12.  | Operational Considerations    | 16   |
| 13.  | Stopping Arrangements         | 16   |
| 14.  | Timing Points and Mileages    | 17   |
| 15.  | Vehicle Livery                | 17   |
| 16.  | Stands and Blinds             | 18   |
| Appe | <u>endices</u>                |      |
| A.   | Route Record                  | 19   |

This document should be read in conjunction with the Corporation's Guide for Tenderers (Part A: Explanatory Notes - Service Requirements). Where appropriate, reference is made to the relevant section.

#### 1. TENDERS REQUIRED

This document describes the service for which the Corporation requires Tenders and Tenderers **must** submit a fully compliant bid. In addition, Tenderers **may** wish to draw upon their local knowledge to submit alternative bids which offer improved value for money in meeting passenger needs. These might incorporate, for example, different timings, frequencies, route structures and / or vehicles. The Corporation will welcome such bids and give them careful consideration.

For more information, please refer to Section 2.1 of Part A of the Guide for Tenderers.

#### 2. PROPOSED CHANGES

At this time, the Corporation expects to implement a change to the existing service prior to the commencement of the new Route Agreement for Route Nos. 73 & N73.

- Since 16<sup>th</sup> January 2010, Route Nos. 73 & N73 have been temporarily withdrawn between Oxford Circus, Holles Street and Tottenham Court Road due to the closure of one lane in Oxford Street (in the eastbound direction) between Tottenham Court Road and Newman Street. Works are expected to continue until November 2010 so this should not affect the new contract. Towards Victoria Bus Station, buses are diverted from Oxford Street via Regent Street, Langham Place, Portland Place, Devonshire Street, Great Portland Street, Albany Street, Osnaburgh Terrace, Osnaburgh Street and Euston Road to re-join line of routeing. Buses operating towards Stoke Newington Common are unaffected.
- From 20<sup>th</sup> March 2010, in order to improve the day/night interface and to provide a more frequent service, ex Victoria Bus Station, 0048 and 0055 departures are re-timed to 0050 and 0110 respectively. Ex Stoke Newington Common, 2400 departure is re-timed to 0010. Therefore, between Route Nos. 73 & N73, ex Victoria Bus Station, services will depart every 7-8 minutes until 0040 (73), 0050 (73), 0100 (N73), 0110 (73) and 0130 (N73) on weeknights and an additional departure at 0016 (N73) on weekend nights. Ex Stoke Newington, services will depart every 7-8 minutes until 2352 (73), 0001 (N73), 0010 (73) and 0031 (N73) on weeknights and an additional departure at 0016 on weekend nights.

Tenderers should note that the following alterations (subject to consultation) are proposed as part of this Service Specification for introduction with the new Route Agreement:

- Double deck, dual door, 87 capacity vehicles are specified on Route Nos. 73 & N73, subject to a satisfactory route test.
- Route No. 73 is re-structured to operate between Victoria Bus Station and Stoke Newington Common at all times. The section between Stoke Newington Common and Seven Sisters Station is withdrawn.
- Mondays to Fridays AM peak frequencies are increased from every 3-4 minutes (17 buses per hour) to every 3-4 minutes (18 buses per hour).
- Ex Victoria Bus Station, three peak flow journeys are specified during the Mondays to Fridays AM peak to provide a frequency of every 2-3 minutes (21 buses per hour) between 0800 and 0900.

#### 2. PROPOSED CHANGES - continued

- Ex Stoke Newington Common, six peak flow journeys are specified during the Mondays to Fridays AM peak to provide a frequency of every 2-3 minutes (24 buses per hour). The journeys are timed to arrive at Angel Station between 0745 and 0845.
- All evening frequencies are increased from every 7-8 minutes (8 buses per hour) to every 6 minutes.
- Saturday shopping period frequencies are increased from every 6 minutes to every 5 minutes.
- Sunday very early morning frequencies are increased from every 15 minutes to every 12 minutes.
- Sunday shopping period frequencies are increased from every 7-8 minutes (8 buses per hour) to every 6 minutes.
- Changes to the traffic day for Route No. 73 in line with demand and to improve the day/night interface.
- First departures on Saturdays and Sundays are standardised with Mondays to Fridays.
- Weekend night frequencies on Route No. N73 are increased from every 15 minutes to every 12 minutes.
- Journeys on Route No. N73 between Tottenham, Swan/Seven Sisters Station and Walthamstow Central Station are back projected/extended to Stoke Newington High Street, Church Street/Stoke Newington, Brooke Road.
- Some journeys on Route No. N73 are either withdrawn or re-timed to remove duplication with Route No. 73.
- Tenderers must identify the cost of the Nightly element of this service separately.

# 3. TERMINALS

Route No. 73 will operate between Victoria Bus Station and Stoke Newington Common.

Route No. N73 will operate between Victoria Bus Station and Walthamstow Central Station.

Full details of the route to be followed, the permitted terminal workings and the available stands are shown at Appendix A. Tenderers should particularly note the information relating to the shared usage of stands, the taking of meal reliefs and the use of ferry vehicles.

# 4. DAYS OF OPERATION

One timetable must be offered for Route Nos. 73 & N73 which will operate as follows:

| DAY OF OPERATION   |   |
|--|---|
| Mondays to Fridays   | Section 6.1   |
| Saturdays & Good Friday  | Section 6.2   |
| Sundays  | Section 6.3   |
| Christmas Day  | No service  |
| Boxing Day   | Section 6.4   |
| Other Public Holidays  | Sunday service  |
| Sunday nights/Monday mornings to Thursday nights/Friday mornings   | Section 6.5   |
| Friday nights/Saturday mornings to Saturday nights/Sunday mornings | Section 6.6   |
| New Year's Eve night/New Year's Day morning*                       | Friday nights/Saturday<br>mornings to Saturday<br>nights/Sunday mornings<br>service |
| New Year's Eve night/New Year's Day morning*                       | Nightly service   |
| Christmas Eve night/Christmas Day morning                          | No service  |
| Christmas Day night/Boxing Day morning                             | No service  |

<sup>\*</sup> The New Year's Eve service level should be regarded as a minimum and any frequency increases and/or diversions will be discussed with the successful Tenderer on an annual basis.

#### 5. VEHICLE TYPE

Please refer to Section 2.5 of Part A of the Guide for Tenderers.

Route No. 73 is currently approved for articulated vehicles which are a maximum of 18 metres long and 2.55 metres wide. A formal route test will be required for double deck vehicles. This will be arranged with the successful Tenderer.

Route No. N73 is currently approved for vehicles which are a maximum of 10.6 metres long and 2.55 metres wide. A formal route test will be required for vehicles which exceed these dimensions. This will be arranged with the successful Tenderer.

The service requirement set out in Section 6 assumes that dual door, double deck buses with a minimum capacity of 87 of which approximately 60 should be seated, will be used on Route Nos. 73 & N73. Luggage space should also be provided.

Tenderers must submit proposals based on new vehicles. These must be of a low floor design and be accessible to wheelchairs by means of a powered ramp.

Bids for both conventional diesel powered vehicles and diesel-electric hybrid vehicles should be submitted and separate prices for both types are required.

Bids based on a mix of hybrid and conventional vehicles would be welcomed, subject to a minimum of 10 hybrid powered vehicles being offered for this route (full hybrid operation should be offered for routes with a vehicle requirement of less than 10).

Tenderers should refer to the vehicle design (including accessibility) features contained in Schedule II to Annex B of the Framework Agreement and Section 2 Part B of the Master ITT (Version 2 issued June 2005).

Tenderers may also submit bids based on using existing vehicles. Tenderers are asked to specify what refurbishment would be carried out on existing buses and the expected timescale of those works. See Master ITT (Version 2 issued June 2005).

#### 6. FREQUENCIES

The level of service (e.g. every 15 minutes) required by the Corporation is described in terms of the interval between departures. Whilst a completely regular service at the specified frequency should be possible at most times, occasionally a bus may be timetabled to depart up to five minutes earlier or later than the regular time.

Tenderers should note that when the specified frequency changes (e.g. between the peak and midday periods), the scheduled interval between buses should never be greater than that provided by the lower of the two frequencies AT ANY POINT ON THE ROUTE.

Tenderers should note that unless otherwise stated **all** journeys should operate between the terminal points defined in each direction.

# 6.1 Mondays to Fridays

# 1. <u>Victoria Bus Station to Stoke Newington Common</u>

| Every 10 mini | utes                       |
|---------------|----------------------------|
| Every 8 mini  | utes                       |
| Every 5 mini  | utes                       |
| Every 2-3 m   | inutes (21 buses per hour) |
| Every 3-4 m   | inutes (18 buses per hour) |
| Every 4 mini  | utes                       |
| Every 5 mini  | utes                       |
| Every 4 mini  | utes                       |
| Every 5 mini  | utes                       |
| Every 6 mini  | utes                       |
|               |                            |

First departure from Victoria Bus Station no later than 0510. Last departure from Victoria Bus Station no earlier than 0110.

Tenderers should ensure that buses are scheduled to be no more than 5 minutes apart at Islington, Angel, High Street between 0740 and 0845, no more than 3 minutes apart between 0846 and 0945 and no more than 5 minutes apart between 1455 and 1655.

# 2. Stoke Newington Common to Victoria Bus Station

| 0430 - 0545 | Every 10 minutes                      |
|-------------|---------------------------------------|
| 0546 - 0600 | Every 8 minutes                       |
| 0601 - 0615 | Every 5 minutes                       |
| 0616 - 0720 | Every 3-4 minutes (18 buses per hour) |
| 0721 - 0820 | Every 2-3 minutes (24 buses per hour) |
| 0821 - 0920 | Every 3-4 minutes (18 buses per hour) |
| 0921 - 1415 | Every 5 minutes                       |
| 1416 - 1715 | Every 4 minutes                       |
| 1716 - 2000 | Every 5 minutes                       |
| 2001 - 0015 | Every 6 minutes                       |

First departure from Stoke Newington Common no later than 0435. Last departure from Stoke Newington Common no earlier than 0010.

Tenderers should ensure that buses are scheduled to be no more than 3 minutes apart at Oxford Circus, Oxford Street between 0715 and 0915 and no more than 4 minutes apart between 1510 and 1630.

# 6.2 Saturdays & Good Friday

# 1. <u>Victoria Bus Station to Stoke Newington Common</u>

| 0505 - 0800 | Every 10 minutes |
|-------------|------------------|
| 0801 - 0830 | Every 6 minutes  |
| 0831 - 2005 | Every 5 minutes  |
| 2006 - 0115 | Every 6 minutes  |

First departure from Victoria Bus Station no later than 0510. Last departure from Victoria Bus Station no earlier than 0110.

Tenderers should ensure that buses are scheduled to be no more than 5 minutes apart at Islington, Angel, High Street between 0905 and 1105.

# 2. Stoke Newington Common to Victoria Bus Station

| 0430 - 0715 | Every 10 minutes |
|-------------|------------------|
| 0716 - 0745 | Every 6 minutes  |
| 0746 - 1810 | Every 5 minutes  |
| 1811 - 0015 | Every 6 minutes  |

First departure from Stoke Newington Common no later than 0435. Last departure from Stoke Newington Common no earlier than 0010.

Tenderers should ensure that buses are scheduled to be no more than 5 minutes apart at Oxford Circus, Oxford Street between 0825 and 1105.

# 6.3 Sundays

# 1. <u>Victoria Bus Station to Stoke Newington Common</u>

| 0505 - 0655 | Every 12 minutes                     |
|-------------|--------------------------------------|
| 0656 - 0915 | Every 10 minutes                     |
| 0916 - 0945 | Every 7-8 minutes (8 buses per hour) |
| 0946 - 0115 | Every 6 minutes                      |

First departure from Victoria Bus Station no later than 0510. Last departure from Victoria Bus Station no earlier than 0110.

Tenderers should ensure that buses are scheduled to be no more than 6 minutes apart at Islington, Angel, High Street between 1020 and 1130.

# 2. Stoke Newington Common to Victoria Bus Station

| 0430 - 0600 | Every 12 minutes                     |
|-------------|--------------------------------------|
| 0601 - 0750 | Every 10 minutes                     |
| 0751 - 0820 | Every 7-8 minutes (8 buses per hour) |
| 0821 - 0015 | Every 6 minutes                      |

First departure from Stoke Newington Common no later than 0435. Last departure from Stoke Newington Common no earlier than 0010.

Tenderers should ensure that buses are scheduled to be no more than 6 minutes apart at Oxford Circus, Oxford Street between 1050 and 1130.

# 6.4 Boxing Day

# 1. <u>Victoria Bus Station to Stoke Newington Common</u>

0815 - 0915 Every 10 minutes 0916 - 0945 Every 7-8 minutes (8 buses per hour) 0946 - 0115 Every 6 minutes

First departure from Victoria Bus Station no later than 0820. Last departure from Victoria Bus Station no earlier than 0110.

Tenderers should ensure that buses are scheduled to be no more than 6 minutes apart at Islington, Angel, High Street between 1020 and 1130.

# 2. Stoke Newington Common to Victoria Bus Station

0820 - 0015 Every 6 minutes

First departure from Stoke Newington Common no later than 0825. Last departure from Stoke Newington Common no earlier than 0010.

Tenderers should ensure that buses are scheduled to be no more than 6 minutes apart at Oxford Circus, Oxford Street between 1050 and 1130.

# 6.5 Sunday nights/Monday mornings to Thursday nights/Friday mornings

# 1. <u>Victoria Bus Station to Walthamstow Central Station</u>

0125 - 0505 Every 30 minutes

First departure from Victoria Bus Station no later than 0130. Last departure from Victoria Bus Station no earlier than 0500.

# 2. Stoke Newington High Street, Church Street to Walthamstow Central Station

2340 - 0150 Every 30 minutes

First departure from Stoke Newington High Street, Church Street no later than 2345.

Last departure from Stoke Newington High Street, Church Street no earlier than 0145.

### 3. Walthamstow Central Station to Victoria Bus Station

0005 - 0415 Every 30 minutes

First departure from Walthamstow Central Station no later than 0010. Last departure from Walthamstow Central Station no earlier than 0410.

# 4. Walthamstow Central Station to Stoke Newington, Brooke Road

0435 - 0615 Every 30 minutes

First departure from Walthamstow Central Station no later than 0440. Last departure from Walthamstow Central Station no earlier than 0610.

Tenderers must identify the cost of the Nightly element of this service separately.

## 6.6 Friday nights/Saturday mornings to Saturday nights/Sunday mornings

# 1. <u>Victoria Bus Station to Walthamstow Central Station</u>

0115 - 0505 Every 12 minutes

First departure from Victoria Bus Station no later than 0120. Last departure from Victoria Bus Station no earlier than 0500.

# 2. Stoke Newington High Street, Church Street to Walthamstow Central Station

2340 - 0205 Every 12 minutes

First departure from Stoke Newington High Street, Church Street no later than 2345.

Last departure from Stoke Newington High Street, Church Street no earlier than 0200.

# 3. Stoke Newington High Street, Church Street to Walthamstow Central Station

0610 One journey

# 4. Walthamstow Central Station to Victoria Bus Station

2355 - 0415 Every 12 minutes

First departure from Walthamstow Central Station no later than 2400. Last departure from Walthamstow Central Station no earlier than 0410.

#### 5. Walthamstow Central Station to Stoke Newington, Brooke Road

0415 - 0615 Every 12 minutes

First departure from Walthamstow Central Station no later than 0420. Last departure from Walthamstow Central Station no earlier than 0610.

Tenderers must identify the cost of the Nightly element of this service separately.

#### 7. MINIMUM PERFORMANCE STANDARDS

Please refer to Section 2.7 of Part A of the Guide for Tenderers.

Tenderers should note that the objective of the Operator of Route No. 73 shall be to operate all scheduled mileage and adhere **fully** to the published timetable. The Operator must use its best endeavours to achieve this.

The **minimum** standards of acceptable performance for Route No. 73 shall be:

Average Excess Wait Time: No more than 1.20 minutes Minimum Operated Mileage: No less than 98.00%

The **minimum** standards of acceptable performance for Route No. N73 shall be:

Departing on Time No less than 85.00% Minimum Operated Mileage No less than 99.00%

or as notified by the Corporation from time to time. The Operator will be required to achieve or better the standards.

It is unlikely that the minimum number of QSI surveys for performance measurement will be conducted on Route No. N73 at present. However, this may change at a later date.

#### **QSI Thresholds**

The QSI threshold is the standard of performance to be achieved by the operator in order to qualify for an automatic contract extension (in accordance with Schedule IX of the Framework Agreement).

Average Excess Wait Time Threshold = 1.05 minutes

It is unlikely that the minimum number of QSI surveys for Threshold measurement will be conducted on Route No. N73 at present. However, this may change at a later date when a Threshold figure may be published.

# Summary of proposed QSI coverage: Route Nos. 73 & N73

Note: While London Buses undertakes to carry out QSI surveys at the times and locations specified below, it may prove impossible to rearrange a survey cancelled or nullified at short notice.

#### **Survey locations**

Towards Stoke Newington Common Towards Victoria Bus Station

Victoria Stoke Newington
Oxford Circus Islington Angel
Euston Euston

Islington Angel Oxford Circus

Total scheduled manual QSI surveys per quarter = 128.

#### 8. RUNNING TIMES

The current timetables for Route Nos. 73 & N73 can be viewed by prospective Tenderers on Caesar. Attention is drawn to the variations in running times at different times of the day. Please refer to Section 2.8 of Part A of the Guide for Tenderers for further information.

Tenderers should carefully check the existing running times to ensure that they are appropriate in present traffic conditions. Tenderers should particularly check the existing running times for the Saturday afternoon shopping period and the Sunday shopping period on Route No. 73.

Tenderers should carefully check the existing running times **during Saturday and Sunday nights** on Route No. N73 to ensure that they are appropriate in present traffic conditions.

When reviewing existing, and devising new, running times Tenderers should refer to:

- the minimum performance standards for Route Nos. 73 & N73 in Section 7 above;
- the historical performance data provided in Section 1 Part B of the introduction to this ITT.

Tenderers should allow for realistic increases in daily running times for operation with low-floor, dual door, double-deck buses. As a guide, the Corporation estimates that running times should increase by approximately 3% for dual door, double deck buses when compared to articulated operation.

Tenderers may consider if school summer holiday schedules, incorporating running time reductions, are desirable for this route. In this event, schedules and costs must be submitted separately.

#### 9. LAYOVERS

Under normal circumstances, layover time on stands and at bus stations should be restricted to that required to provide a reliable service. Longer layovers for any other purpose may only be taken with the permission of the Corporation.

#### 10. TIMING CONSTRAINTS

Route No. 73 should interwork with Route No. N73 to form a seamless 24 hour service between Victoria Bus Station and Newington Green.

Route No. 73 should be separated from Route No. 476 between Euston Station and Stoke Newington Common during all periods, where possible.

Route No. N73 should interwork with Route No. 476 to form a seamless 24 hour service between Euston Station and Seven Sisters Station, Tottenham High Road.

Route No. N73 should interwork with Route No. 230 to form a seamless 24 hour service between Tottenham, Swan and Walthamstow Central Station.

Tenderers submitting bids should bear this requirement in mind when compiling schedules. This requirement will be negotiated with the successful Tenderer for this route to ensure that optimal interworking/separation is delivered within its schedules.

#### 11. CONTROL STRATEGY

Route Nos. 73 & N73 can suffer from the effects of traffic congestion, making some form of route control essential in order to achieve or better the minimum performance standards for this route.

Tenderers should submit proposals on the control strategy they intend to adopt and the type of control they would intend to use by completing the form provided in Section 3: Part 7 of this ITT. The cost of this control should be included within the main Tender price.

Tenderers should also indicate how they intend to facilitate driver changeovers and meal reliefs for this route.

Further information is provided in Section 2.11 of Part A of the Guide for Tenderers.

#### 12. OPERATIONAL CONSIDERATIONS

Tenderers should note the following operating considerations affecting Route Nos. 73 & N73:

- Route No. 73 can suffer from major disruption in the Tottenham area during home matches of Tottenham Football Club.
- Route No. 73 can suffer from unpredictable traffic delays throughout the route at all times, particularly during peak periods.
- There is limited stand space at Victoria Station.
- TfL is committed to reduce bus flows by 10% on Oxford Street in 2010.

Tenderers should also note the following factors/events which may have an impact on Route Nos. 73 & N73 in the foreseeable future:

- The re-building of the Victoria Line Station has commenced. Works are likely to last until the end of 2015. During this period routeings and stopping and standing arrangements in the area may be subject to change. Any such changes will be discussed with the successful Tenderer as appropriate.
- Ongoing LUL and Crossrail works at Tottenham Court Road are being carried out that will involve various closures and diversions around St. Giles Circus that will affect operation to varying degrees over the life of the contract until forecast completion in 2017.
- Crossrail will connect the City, Canary Wharf, the West End and Heathrow Airport to commuter areas east and west of the capital. Major construction of the railway will begin in 2010, with services commencing in 2017. The construction impacts of Crossrail could affect Route Nos. 73 & N73 and it is anticipated that some passenger demand for Route Nos. 73 & N73 would shift to this line when it opens. Route Nos. 73 & N73 will be reviewed closer to the opening date.

The above factors have been included to assist Tenderers and represents the information currently available to the Corporation. Tenderers should make their own enquiries about events which may impact upon the route and should form their own views about their likely effect upon it.

#### 13. STOPPING ARRANGEMENTS

Buses operating on Route Nos. 73 & N73 must serve all stops on the line of route designated for the route.

#### 14. TIMING POINTS & MILEAGES

### **Timing Points**

The required timing points (and codes) are shown in Caesar.

#### Mileages for Route Nos. 73 & N73

| Victoria Bus Station to Stoke Newington Common      | 8.5 miles  |
|---|------------|
| Stoke Newington Common to Victoria Bus Station      | 8.4 miles  |
| Victoria Bus Station to Walthamstow Central Station | 13.3 miles |
| Walthamstow Central Station to Victoria Bus Station | 13.4 miles |
| Stoke Newington High Street, Church Street to       | 5.7 miles  |
| Walthamstow Central Station                         |            |
| Walthamstow Central Station to                      | 5.2miles   |
| Stoke Newington, Brooke Road                        |            |

#### Tenderers should note that:

- these measurements are believed to be accurate to within 0.5 miles, but no warranty or representation as to accuracy is given;
- out of service stand workings have not been measured and are not included within the above measurements;
- if alternative or additional measurements are used by the Tenderer, these must be stated in the tender submission;
- point to point measurements pertaining to recognised curtailment points or alternative terminals will be agreed with the successful Tenderer once the contract has been awarded.

#### 15. VEHICLE LIVERY

All vehicles to be used on Route Nos. 73 & N73 from the commencement of the new Route Agreement must be in a livery that is exclusively Corporation red. The paint should be matched accurately to the colour as defined by the following manufacturer's specifications:

#### ICI London Bus Red P498 FPF 3

Other manufacturers should also be able to produce this specification from the ICI colour chart.

This requirement does not include the lower panels which may be in a different colour but which shall not exceed 50cm in height, or the rooftop which should be painted white so as to reduce temperatures inside the vehicle during the summer months.

The positioning and size of Operators' logos are to be agreed between the Operator and the Corporation and, where possible, these should be above the front doors on the nearside of the vehicles and above the drivers' offside cab windows.

All livery proposals must be submitted to the Contracts Tendering Manager for approval.

#### 16. STANDS AND BLINDS

Tenderers should note that under normal circumstances, the specific restrictions relating to each stand will apply to the whole stand at all times. Any variation to such standing arrangements must be agreed by the Corporation. In addition, Tenderers should note the following general requirements:

- 1) Drivers MUST switch off engines during layover periods at bus stations or on stands.
- 2) No meal reliefs may be taken on any stand (on or off line of route) without the permission of the Corporation.
- 3) No crew ferry vehicles may enter any stand (on or off line of route) without the permission of the Corporation.
- 4) Destination blind displays to be used are shown under each stand description. Tenderers may suggest, within their bids, alternative blind displays.
- 5) The intermediate (also known as via) blind display to be used on the nearside of the vehicle is shown in the box below:

73 via King's Cross

N73 via Stoke Newington

For further information, please refer to Annex C of the Framework Agreement: General Conditions relating to the use of London Buses' Bus Stations and Stands.

# **LONDON BUSES - ROUTE DESCRIPTION**

**ROUTE 73: Victoria Station - Stoke Newington** 

**Date of Structural Change:** 3 September 2011. **Date of Service Change:** 3 September 2011.

Reason for Issue: New Tender.

# STREETS TRAVERSED

Towards Stoke Newington: Victoria Bus Station, Bay D, Wilton Road, Victoria Street, Grosvenor Gardens, Grosvenor Place, Hyde Park Corner, Park Lane, Cumberland Gate, Tyburn Way, Marble Arch, Oxford Street, Tottenham Court Road, Euston Road, Euston Bus Station, Grafton Place, Churchway, Euston Road, Pentonville Road, Baron Street, White Lion Street, Islington High Street, Upper Street, Islington Green, Essex Road, Newington Green Road, Newington Green (West Side), Albion Road, Stoke Newington Church Street, Stoke Newington High Street, Northwold Road, Stoke Newington Common.

<u>Towards Victoria Station:</u> Stoke Newington Common, Rectory Road, Brooke Road, Stoke Newington High Street, Stoke Newington Church Street, Albion Road, Newington Green (North Side), Newington Green (East Side), Newington Green (South Side), Newington Green Road, Essex Road, Islington Green, Upper Street, Islington High Street, Pentonville Road, King's Cross Bridge, Gray's Inn Road, Euston Road, Gower Street, Bedford Square, Bloomsbury Street, New Oxford Street, Oxford Street, Park Lane, Hyde Park Corner, Duke Of Wellington Place, Grosvenor Place, Lower Grosvenor Place, Buckingham Palace Road, Terminus Place, Victoria Bus Station, Bay D.

#### STANDING AND TURNING POINTS

# **VICTORIA BUS STATION, STAND D**

Private stand for 5 buses in Bay D in Victoria Bus Station on Victoria Station Forecourt. Buses proceed from Victoria Bus Station via Bay D to stand, departing via Victoria Bus Station to Bay D. Set down in Victoria Bus Station, Bay D, at Stop D and pick up in Victoria Bus Station, Bay D, at Stop D.

AVAILABILITY: At any time.

OPERATING RESTRICTIONS: No more than 4 buses on Route 73 should be scheduled

to stand at any one time.

MEAL RELIEFS: No meal relief vehicles to stand at any time. FERRY VEHICLES: No ferry vehicles to park on stand at any time.

DISPLAY: Victoria.

OTHER INFORMATION: Drivers must move buses forward as preceding buses

depart. Toilets available on 73 bay at Victoria Bus

Station.

# HYDE PARK CORNER, ACHILLES WAY (from STOKE NEWINGTON)

Public stand for two buses on the south side (offside) of Achilles Way, commencing 18 metres west of the southbound carriageway of Park Lane and extending 20 metres west. Buses proceed from Park Lane via Achilles Way to stand, departing via Achilles Way to Park Lane. Set down in Park Lane, at Stop B and pick up in Park Lane, at Stop Y.

AVAILABILITY: At any time.

OPERATING RESTRICTIONS: Unscheduled curtailments only.

MEAL RELIEFS: No meal relief vehicles to stand at any time. FERRY VEHICLES: No ferry vehicles to park on stand at any time.

DISPLAY: Park Lane, Hilton Hotel.

# MARBLE ARCH, TYBURN WAY

Public stand for three buses on west side of Tyburn Way, commencing 1 metre south of lamp standard No 20512 and extending 33 metres south.

#### From Stoke Newington.

Buses proceed from Oxford Street via Park Lane, Cumberland Gate and Tyburn Way to stand, departing via Tyburn Way and Marble Arch to Oxford Street. Set down in Park Lane, at Stop R and pick up in Oxford Street, at Stop K.

#### From Victoria Station.

Buses proceed from Park Lane via Cumberland Gate and Tyburn Way to stand, departing via Tyburn Way and Marble Arch to Park Lane. Set down in Park Lane, at Stop W and pick up in Park Lane, at Stop R.

AVAILABILITY: At any time.

OPERATING RESTRICTIONS: Unscheduled curtailments only.

MEAL RELIEFS: No meal relief vehicles to stand at any time. FERRY VEHICLES: No ferry vehicles to park on stand at any time.

DISPLAY: Marble Arch.

OTHER INFORMATION: Limited stand space; buses should stand for minimal time

only.

# OXFORD CIRCUS, HOLLES STREET, WEST SIDE (from STOKE NEWINGTON)

Public stand for 6 buses (or 4 articulated buses) on west side of Holles Street commencing 14 metres south of Cavendish Square and extending 76 metres south.

Buses proceed from Oxford Street via Regent Street, Hanover Street, Hanover Square, Harewood Place and Holles Street to stand, departing via Holles Street, Cavendish Square, Henrietta Place and Vere Street to Oxford Street. Set down in Holles Street, at Alighting Point and pick up in Oxford Street, at Stop OF.

AVAILABILITY: At any time.

OPERATING RESTRICTIONS: Unscheduled curtailments only.

MEAL RELIEFS: No meal relief vehicles to stand at any time. FERRY VEHICLES: No ferry vehicles to park on stand at any time.

DISPLAY: Oxford Circus.

#### OXFORD CIRCUS, JOHN PRINCES STREET (SOUTH EAST) (from Victoria Station)

Public stand for two buses on east side of John Princes Street, commencing at the party wall of Nos 2/3 and extending 28 metres north.

Buses proceed from Oxford Street via Regent Street, Margaret Street and John Prince's Street to stand, departing via John Prince's Street to Oxford Street. Set down in Oxford Street, at Stop OF and pick up in Oxford Street, at Stop OR.

AVAILABILITY: At any time.

OPERATING RESTRICTIONS: Unscheduled curtailments only.

MEAL RELIEFS: No meal relief vehicles to stand at any time. FERRY VEHICLES: No ferry vehicles to park on stand at any time.

DISPLAY: Oxford Circus.

#### WARREN STREET STATION, GRAFTON WAY (from Victoria Station)

Public stand for one bus on south side of Grafton Way, commencing 1 metre east from lamp standard 3 and extending 18 metres south east.

Buses proceed from Tottenham Court Road via Hampstead Road, Euston Road, Gower Street and Grafton Way to stand, departing via Grafton Way, Tottenham Court Road, Hampstead Road and Euston Road to Gower Street. Set down in Tottenham Court Road, at Stop X and pick up in Gower Street, at Stop N.

AVAILABILITY: At any time.

OPERATING RESTRICTIONS: Unscheduled curtailments only

MEAL RELIEFS: No meal relief vehicles to stand at any time. FERRY VEHICLES: No ferry vehicles to park on stand at any time.

DISPLAY: Euston.

# WARREN STREET STATION, GRAFTON WAY (from STOKE NEWINGTON)

Public stand for one bus on south side of Grafton Way, commencing 1 metre east from lamp standard 3 and extending 18 metres south east.

Buses proceed from Euston Road via Gower Street and Grafton Way to stand, departing via Grafton Way to Tottenham Court Road. Set down in Euston Road, at Stop P and pick up in Tottenham Court Road, at Stop X.

AVAILABILITY: At any time.

OPERATING RESTRICTIONS: Unscheduled curtailments only

MEAL RELIEFS: No meal relief vehicles to stand at any time. FERRY VEHICLES: No ferry vehicles to park on stand at any time.

DISPLAY: Warren Street.

# **EUSTON BUS STATION, NORTH STAND**

Private stand for two buses on route 253 on north side of centre lane in Euston Bus Station.

# From Stoke Newington.

Buses proceed from Euston Road via Churchway, Grafton Place and Euston Bus Station to stand, departing to Euston Bus Station. Set down in Euston Road, at Stop B and pick up in Euston Bus Station, at Stop D.

#### From Victoria Station.

Buses proceed from Euston Bus Station direct to stand, departing via Euston Bus Station, Grafton Place and Churchway to Euston Road. Set down in Euston Bus Station, at Stop D and pick up in Euston Road, at Stop P.

AVAILABILITY: At any time.

OPERATING RESTRICTIONS: No more than 1 bus on Route 73 should be scheduled to

stand at any one time.

MEAL RELIEFS: No meal relief vehicles to stand at any time. FERRY VEHICLES: No ferry vehicles to park on stand at any time.

DISPLAY: Euston.

#### KINGS CROSS, YORK WAY

Public stand for 10 buses on west side of York Way commencing opposite and 31 metres south of Wharfdale Road extending 112 metres south.

#### From Stoke Newington.

Buses proceed from Pentonville Road via King's Cross Bridge, Gray's Inn Road and York Way to stand, departing via York Way, Goods Way and Midland Road to Euston Road. Set down in Pentonville Road, at Stop X and pick up in Euston Road, at Stop E.

#### From Victoria Station.

Buses proceed from Euston Road via York Way to stand, departing via York Way, Wharfdale Road, Caledonian Road and King's Cross Bridge to Gray's Inn Road. Set down in Euston Road, at Stop E and pick up in Gray's Inn Road, at Stop R.

AVAILABILITY: At any time.

OPERATING RESTRICTIONS: Unscheduled curtailments only.

MEAL RELIEFS: No meal relief vehicles to stand at any time. FERRY VEHICLES: No ferry vehicles to park on stand at any time.

DISPLAY: Kings Cross.

#### **ISLINGTON ANGEL, WHITE LION STREET (from STOKE NEWINGTON)**

Stand on north side of White Lion Street.

Buses proceed from Pentonville Road via Baron Street and White Lion Street to stand, departing to White Lion Street. Set down in Pentonville Road, at Stop R and pick up in White Lion Street, at Stop U.

AVAILABILITY: At any time.

OPERATING RESTRICTIONS: Unscheduled curtailments only

MEAL RELIEFS: No meal relief vehicles to stand at any time. FERRY VEHICLES: No ferry vehicles to park on stand at any time.

DISPLAY: Islington Angel.

# ISLINGTON GREEN, ESSEX ROAD (from Victoria Station)

Located on north side of Essex Road, approx 50m north of junction with Upper Street. Buses proceed from Islington Green direct to stand, departing via Islington Green, Essex Road and Cross Street to Upper Street. Set down in Islington Green, at Stop AP and pick up in Upper Street, at Stop F.

AVAILABILITY: At any time.

OPERATING RESTRICTIONS: Unscheduled curtailments only

MEAL RELIEFS: No meal relief vehicles to stand at any time. FERRY VEHICLES: No ferry vehicles to park on stand at any time.

DISPLAY: Islington Green.

#### MILDMAY PARK, DOVE ROAD

Public stand for three buses on south side of Dove Road, commencing at a point 52.4 metres east of Essex Road and extending 38.8 metres east.

#### From Stoke Newington.

Buses proceed from Newington Green (East Side) via Mildmay Park, Southgate Road and Dove Road to stand, departing via Dove Road and Essex Road to Newington Green Road. Set down in Newington Green (east Side), at Stop NE and pick up in Newington Green Road, at Stop CJ.

#### From Victoria Station.

Buses proceed from Newington Green (West Side) via Newington Green (North Side), Newington Green (East Side), Mildmay Park, Southgate Road and Dove Road to stand, departing via Dove Road to Essex Road. Set down in Newington Green (west Side), at Stop NK and pick up in Essex Road, at Stop CG.

AVAILABILITY: At any time.

OPERATING RESTRICTIONS: Unscheduled curtailments only

MEAL RELIEFS: No meal relief vehicles to stand at any time. FERRY VEHICLES: No ferry vehicles to park on stand at any time.

DISPLAY: Essex Road, Balls Pond Road.

#### **NEWINGTON GREEN**

#### From Stoke Newington.

Buses proceed from Newington Green (East Side) via Newington Green (South Side) departing to Newington Green (West Side). Set down in Newington Green (east Side), at Stop NE and pick up in Newington Green (west Side), at Stop NK.

#### From Victoria Station.

Buses proceed from Newington Green (West Side) via Newington Green (North Side) departing to Newington Green (East Side). Set down in Newington Green (west Side), at Stop NK and pick up in Newington Green (east Side), at Stop NE.

AVAILABILITY: At any time.

OPERATING RESTRICTIONS: Turning Point Only - Buses must not stand

DISPLAY: Newington Green.

#### STOKE NEWINGTON COMMON, SOUTH SIDE

Public stand in Stoke Newington Common in 2 parts.

1 - On south side, commencing behind the 33m bus stop cage and extending 53m east.

2 - Overflow stand on north side (offside), commencing at lamp standard No 4 and extending 45 metres east.

Buses proceed from Stoke Newington Common direct to stand, departing to Stoke Newington Common. Set down in Stoke Newington Common, at Stop J and pick up in Stoke Newington Common, at Stop K.

AVAILABILITY: At any time.

OPERATING RESTRICTIONS: No more than 5 buses on Route 73 should be scheduled

to stand at any one time.

MEAL RELIEFS: No meal relief vehicles to stand at any time. FERRY VEHICLES: No ferry vehicles to park on stand at any time.

DISPLAY: Stoke Newington.

OTHER INFORMATION: Toilets available on stand 24 hours.

# **LONDON BUSES - ROUTE DESCRIPTION**

**ROUTE N73: Victoria Station - Walthamstow Central Station** 

**Date of Structural Change:** 3 September 2011. **Date of Service Change:** 3 September 2011.

Reason for Issue: New Tender.

# STREETS TRAVERSED

Towards Walthamstow Central Station: Victoria Bus Station, Bay D, Wilton Road, Victoria Street, Grosvenor Gardens, Grosvenor Place, Hyde Park Corner, Park Lane, Cumberland Gate, Tyburn Way, Marble Arch, Oxford Street, Tottenham Court Road, Euston Road, Euston Bus Station, Grafton Place, Churchway, Euston Road, Pentonville Road, Baron Street, White Lion Street, Islington High Street, Upper Street, Islington Green (East Side), Essex Road, Newington Green Road, Newington Green (West Side), Albion Road, Stoke Newington Church Street, Stoke Newington High Street, Stamford Hill, Tottenham High Road, Monument Way, Monument Way Bus Lane, Monument Way, Hale Road, Tottenham Hale Station Forecourt, Watermead Way, Hale Road, Ferry Lane, Forest Road, Hoe Street, Selborne Road, Walthamstow Central Bus Station.

Towards Victoria Station: Walthamstow Central Bus Station, Selborne Road, Hoe Street, Forest Road, Ferry Lane, Broad Lane, Tottenham High Road, Stamford Hill, Northwold Road, Rectory Road, Brooke Road, Stoke Newington High Street, Stoke Newington Church Street, Albion Road, Newington Green (North Side), Newington Green (East Side), Newington Green (South Side), Newington Green Road, Essex Road, Islington Green (East Side), Upper Street, Islington High Street, Pentonville Road, King's Cross Bridge, Gray's Inn Road, Euston Road, Gower Street, Bedford Square (East Side), Bloomsbury Street, New Oxford Street, Oxford Street, Park Lane, Hyde Park Corner, Duke Of Wellington Place, Grosvenor Place, Lower Grosvenor Place, Buckingham Palace Road, Terminus Place, Victoria Bus Station, Bay D.

#### STANDING AND TURNING POINTS

### **VICTORIA BUS STATION, STAND D**

Private stand for 5 buses in Bay D in Victoria Bus Station on Victoria Station Forecourt. Buses proceed from Victoria Bus Station via Bay D to stand, departing via Victoria Bus Station to Bay D. Set down in Victoria Bus Station, Bay D, at Stop D and pick up in Victoria Bus Station, Bay D, at Stop D.

AVAILABILITY: At any time.

OPERATING RESTRICTIONS: No more than 2 buses on Route N73 should be

scheduled to stand at any one time.

MEAL RELIEFS: No meal relief vehicles to stand at any time. FERRY VEHICLES: No ferry vehicles to park on stand at any time.

DISPLAY: Victoria.

OTHER INFORMATION: LBSL toilet facilities available 24hrs a day.

# HYDE PARK CORNER, ACHILLES WAY (from Walthamstow Central Station)

Public stand for two buses on the south side (offside) of Achilles Way, commencing 18 metres west of the southbound carriageway of Park Lane and extending 20 metres west. Buses proceed from Park Lane (Southbound Then Northbound) via Achilles Way to stand, departing via Achilles Way to Park Lane (Southbound). Set down in Park Lane, at Stop B and pick up in Park Lane, at Stop Y.

AVAILABILITY: At any time.

OPERATING RESTRICTIONS: Unscheduled curtailments only.

MEAL RELIEFS: No meal relief vehicles to stand at any time. FERRY VEHICLES: No ferry vehicles to park on stand at any time.

DISPLAY: Park Lane, Hilton Hotel.

# MARBLE ARCH, TYBURN WAY

Public stand for three buses on west side of Tyburn Way, commencing 1 metre south of lamp standard No 20512 and extending 33 metres south.

#### From Victoria Station.

Buses proceed from Park Lane via Cumberland Gate and Tyburn Way to stand, departing via Tyburn Way and Marble Arch to Park Lane. Set down in Park Lane, at Stop W and pick up in Park Lane, at Stop R.

#### From Walthamstow Central Station.

Buses proceed from Oxford Street via Park Lane, Cumberland Gate and Tyburn Way to stand, departing via Tyburn Way and Marble Arch to Oxford Street. Set down in Oxford Street, at Stop BX and pick up in Oxford Street, at Stop K.

AVAILABILITY: At any time.

OPERATING RESTRICTIONS: Unscheduled curtailments only.

MEAL RELIEFS: No meal relief vehicles to stand at any time. FERRY VEHICLES: No ferry vehicles to park on stand at any time.

DISPLAY: Marble Arch.

# OXFORD CIRCUS, JOHN PRINCES STREET (SOUTH EAST) (from VICTORIA STATION)

Public stand for two buses on east side of John Princes Street, commencing at the party wall of Nos 2/3 and extending 28 metres north.

Buses proceed from Oxford Street via Regent Street, Margaret Street and John Prince's Street to stand, departing via John Prince's Street to Oxford Street. Set down in Oxford Street, at Stop OF and pick up in Oxford Street, at Stop OR.

AVAILABILITY: At any time.

OPERATING RESTRICTIONS: Unscheduled curtailments only.

MEAL RELIEFS: No meal relief vehicles to stand at any time. FERRY VEHICLES: No ferry vehicles to park on stand at any time.

DISPLAY: Oxford Circus.

# OXFORD CIRCUS, HOLLES STREET, WEST SIDE (from Walthamstow Central Station)

Public stand for 6 buses (or 4 articulated buses) on west side of Holles Street commencing 14 metres south of Cavendish Square and extending 76 metres south.

Buses proceed from Oxford Street via Regent Street, Hanover Street, Hanover Square (South And West And North Sides), Harewood Place and Holles Street to stand, departing via Holles Street, Cavendish Square (South Side), Henrietta Place and Vere Street to Oxford Street. Set down in Holles Street, at Alighting Point and pick up in Oxford Street, at Stop OF.

AVAILABILITY: At any time.

OPERATING RESTRICTIONS: Unscheduled curtailments only.

MEAL RELIEFS: No meal relief vehicles to stand at any time. FERRY VEHICLES: No ferry vehicles to park on stand at any time.

DISPLAY: Oxford Circus.

#### **EUSTON BUS STATION, REAR STAND**

Private stand for two buses on Route 476 in rear corner of Euston Bus Station.

#### From Victoria Station.

Buses proceed from Euston Bus Station direct to stand, departing via Euston Bus Station, Grafton Place and Churchway to Euston Road. Set down in Euston Bus Station, at Stop D and pick up in Euston Road, at Stop H.

#### From Walthamstow Central Station.

Buses proceed from Euston Road via Churchway, Grafton Place and Euston Bus Station to stand, departing to Euston Bus Station. Set down in Euston Bus Station, at Alighting Point and pick up in Euston Bus Station, at Stop D.

AVAILABILITY: At any time.

OPERATING RESTRICTIONS: Unscheduled curtailments only.

MEAL RELIEFS: No meal relief vehicles to stand at any time. FERRY VEHICLES: No ferry vehicles to park on stand at any time.

DISPLAY: Euston.

# KINGS CROSS, YORK WAY

Public stand for 10 buses on west side of York Way commencing opposite and 31 metres south of Wharfdale Road extending 112 metres south.

#### From Victoria Station.

Buses proceed from Euston Road via York Way to stand, departing via York Way, Wharfdale Road, Caledonian Road and King's Cross Bridge to Gray's Inn Road. Set down in Euston Road, at Stop E and pick up in Gray's Inn Road, at Stop R.

#### From Walthamstow Central Station.

Buses proceed from Pentonville Road via King's Cross Bridge, Gray's Inn Road and York Way to stand, departing via York Way, Goods Way and Midland Road to Euston Road. Set down in Pentonville Road, at Stop X and pick up in Euston Road, at Stop E.

AVAILABILITY: At any time.

OPERATING RESTRICTIONS: Unscheduled curtailments only.

MEAL RELIEFS: No meal relief vehicles to stand at any time. FERRY VEHICLES: No ferry vehicles to park on stand at any time.

DISPLAY: King's Cross.

# ISLINGTON, ANGEL (GOSWELL ROAD) (from Walthamstow Central Station)

Public stand on north west side of Goswell Road in two portions:

- 1 for three buses, commencing opposite the part wall of no.332 and extending 30 metres north west.
- 2 for two buses, commencing opposite no.356 and extending 21 metres north west. Buses proceed from Upper Street via Islington High Street, City Road, Wakley Street and Goswell Road to stand, departing via Goswell Road, City Road and Islington High Street to Upper Street. Set down in Upper Street, at Stop F and pick up in Upper Street, at Stop X.

AVAILABILITY: At any time.

OPERATING RESTRICTIONS: Unscheduled curtailments only.

MEAL RELIEFS: No meal relief vehicles to stand at any time. FERRY VEHICLES: No ferry vehicles to park on stand at any time.

DISPLAY: Islington Angel.

#### **NEWINGTON GREEN, SOUTH SIDE**

Public stand for two buses on south side of Newington Green, commencing 29 metres east of the centre of Newington Green Road and extending 27 metres east.

#### From Victoria Station.

Buses proceed from Newington Green (West Side) via Newington Green (North Side), Newington Green (East Side) and Newington Green (South Side) to stand, departing via Newington Green (South Side) to Newington Green Road. Set down in Newington Green (east Side), at Stop NE and pick up in Newington Green Road, at Stop CA.

#### From Walthamstow Central Station.

Buses proceed from Newington Green (North Side) via Newington Green (East Side) and Newington Green (South Side) to stand, departing via Newington Green (South Side) to Newington Green (West Side). Set down in Newington Green (east Side), at Stop NE and pick up in Newington Green (west Side), at Stop NK.

AVAILABILITY: At any time.

OPERATING RESTRICTIONS: Unscheduled curtailments only.

MEAL RELIEFS: No meal relief vehicles to stand at any time. FERRY VEHICLES: No ferry vehicles to park on stand at any time.

DISPLAY: Newington Green.

# STOKE NEWINGTON COMMON, SOUTH SIDE

Public stand in Stoke Newington Common in 2 parts.

- 1 On south side, commencing behind the 33m bus stop cage and extending 53m east.
- 2 Overflow stand on north side (offside), commencing at lamp standard No 4 and extending 45 metres east.

#### From Victoria Station.

Buses proceed from Stoke Newington High Street via Northwold Road and Stoke Newington Common to stand, departing via Stoke Newington Common and Rectory Road to Brooke Road. Set down in Stoke Newington Common, at Alighting Point and pick up in Brooke Road, at Stop U.

#### From Walthamstow Central Station.

Buses proceed from Northwold Road via Stoke Newington Common to stand, departing via Stoke Newington Common, Rectory Road and Brooke Road to Stoke Newington High Street. Set down in Stoke Newington Common, at Alighting Point and pick up in Stoke Newington High Street, at Stop X.

AVAILABILITY: At any time.

OPERATING RESTRICTIONS: Unscheduled curtailments only.

MEAL RELIEFS: No meal relief vehicles to stand at any time. FERRY VEHICLES: No ferry vehicles to park on stand at any time.

DISPLAY: Stoke Newington.

# STAMFORD HILL, ROOKWOOD ROAD, EAST SIDE

Public stand for 3 buses in two sections (16.5 and 24.5 metres) on east side of Rookwood Road outside Stamford Hill Bus Garage commencing level with lamp standard No. 3 and extending overall 77.5 metres north.

#### From Victoria Station.

Buses proceed from Stamford Hill via Egerton Road and Rookwood Road to stand, departing via Rookwood Road and Clapton Common to Stamford Hill. Set down in Stamford Hill, at Stop SD and pick up in Stamford Hill, at Stop SL.

#### From Walthamstow Central Station.

Buses proceed from Stamford Hill via Egerton Road and Rookwood Road to stand, departing via Rookwood Road and Clapton Common to Stamford Hill. Set down in Stamford Hill, at Stop SK and pick up in Stamford Hill, at Stop SE.

AVAILABILITY: At any time.

OPERATING RESTRICTIONS: Unscheduled curtailments only.

MEAL RELIEFS: No meal relief vehicles to stand at any time. FERRY VEHICLES: No ferry vehicles to park on stand at any time.

DISPLAY: Stamford Hill.

### TOTTENHAM, TOWN HALL APPROACH ROAD (from VICTORIA STATION)

Public stand for 2 buses on east side of Town Hall Approach Road commencing 26 metres north of lamp standard No. TA7A and extending 24 metres north.

Buses proceed from Tottenham High Road via Philip Lane and Town Hall Approach Road to stand, departing via Town Hall Approach Road to Tottenham High Road. Set down in Tottenham High Road, at Stop W and pick up in Tottenham High Road, at Stop Q.

AVAILABILITY: At any time.

OPERATING RESTRICTIONS: Unscheduled curtailments only

MEAL RELIEFS: No meal relief vehicles to stand at any time. FERRY VEHICLES: No ferry vehicles to park on stand at any time.

DISPLAY: Tottenham, Town Hall.

#### TOTTENHAM HALE STATION, BUS STATION (from VICTORIA STATION)

Private stand for 3 buses on east and north side of Tottenham Hale Station Forecourt commencing level with Alighting Stop R0304 and extending approximately 30 metres north. Buses proceed from Tottenham Hale Station Forecourt direct to stand, departing via Tottenham Hale Station Forecourt, Watermead Way, Hale Road and Ferry Lane to Broad Lane. Set down in Tottenham Hale Station Forecourt, at Stop AP and pick up in Broad Lane, at Stop X.

AVAILABILITY: At any time.

OPERATING RESTRICTIONS: Unscheduled curtailments only

MEAL RELIEFS: No meal relief vehicles to stand at any time. FERRY VEHICLES: No ferry vehicles to park on stand at any time.

DISPLAY: Tottenham Hale.

#### WALTHAMSTOW CENTRAL BUS STATION

Private stand for 13 buses in marked bays on east side of Walthamstow Central Bus Station on north side of Selborne Road. Overflow offside stand for 1 bus on west side of bus station in Tay-by opposite Stop A.

Buses proceed from Walthamstow Central Bus Station direct to stand, departing to Walthamstow Central Bus Station. Set down in Walthamstow Central Bus Station, at Alighting Point and pick up in Walthamstow Central Bus Station, at Stop D.

AVAILABILITY: At any time.

OPERATING RESTRICTIONS: No more than 1 bus on Route N73 should be scheduled

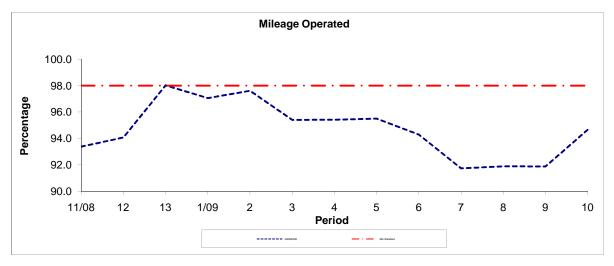
to stand at any one time.

MEAL RELIEFS: No meal relief vehicles to stand at any time. FERRY VEHICLES: No ferry vehicles to park on stand at any time.

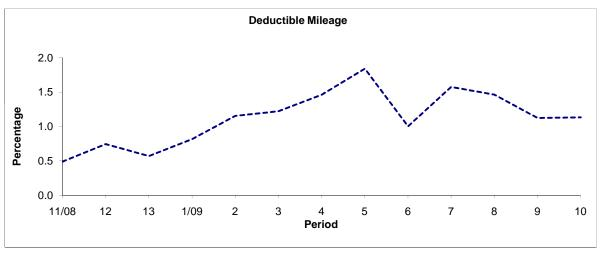
DISPLAY: Walthamstow Central.

OTHER INFORMATION: Toilet facilities available 24hours a day.

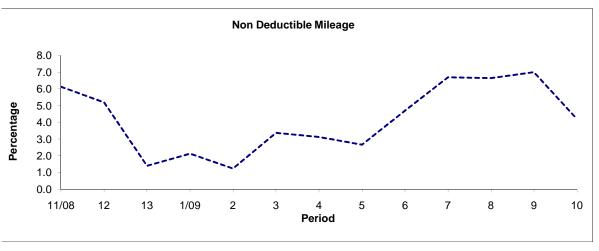
# PART B - PERFORMANCE STATISTICS Route 73



| Period       | 11/08 | 12    | 13    | 1/09  | 2     | 3     | 4     | 5     | 6     | 7     | 8     | 9     | 10    |
|--------------|-------|-------|-------|-------|-------|-------|-------|-------|-------|-------|-------|-------|-------|
| 2008/2009    | 93.38 | 94.06 | 98.02 | 97.06 | 97.61 | 95.40 | 95.42 | 95.50 | 94.29 | 91.73 | 91.89 | 91.87 | 94.67 |
| Min Standard | 98.00 | 98.00 | 98.00 | 98.00 | 98.00 | 98.00 | 98.00 | 98.00 | 98.00 | 98.00 | 98.00 | 98.00 | 98.00 |

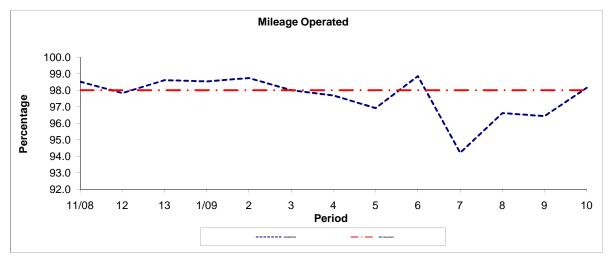


| Period    | 11/08 | 12   | 13   | 1/09 | 2    | 3    | 4    | 5    | 6    | 7    | 8    | 9    | 10   |
|-----------|-------|------|------|------|------|------|------|------|------|------|------|------|------|
| 2008/2009 | 0.49  | 0.74 | 0.57 | 0.81 | 1.15 | 1.22 | 1.46 | 1.84 | 1.00 | 1.58 | 1.46 | 1.12 | 1.13 |

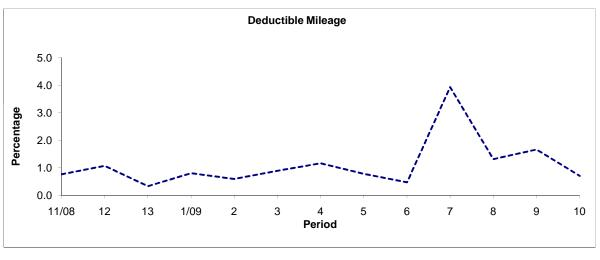


| Period    | 11/08 | 12   | 13   | 1/09 | 2    | 3    | 4    | 5    | 6    | 7    | 8    | 9    | 10   |
|-----------|-------|------|------|------|------|------|------|------|------|------|------|------|------|
| 2008/2009 | 6.13  | 5.19 | 1.41 | 2.13 | 1.24 | 3.38 | 3.12 | 2.66 | 4.71 | 6.70 | 6.65 | 7.00 | 4.20 |

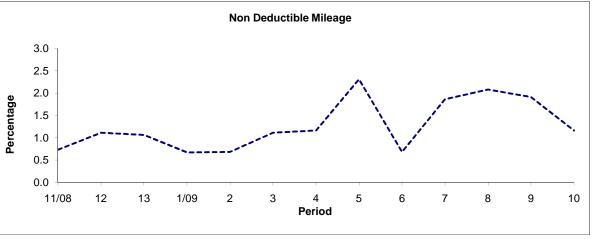
# PART B - PERFORMANCE STATISTICS Route N73



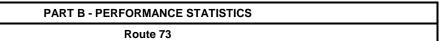
| Period       | 11/08 | 12    | 13    | 1/09  | 2     | 3     | 4     | 5     | 6     | 7     | 8     | 9     | 10    |
|--------------|-------|-------|-------|-------|-------|-------|-------|-------|-------|-------|-------|-------|-------|
| 2008/2009    | 98.51 | 97.82 | 98.61 | 98.53 | 98.73 | 98.00 | 97.68 | 96.91 | 98.85 | 94.21 | 96.61 | 96.43 | 98.14 |
| Min Standard | 98.00 | 98.00 | 98.00 | 98.00 | 98.00 | 98.00 | 98.00 | 98.00 | 98.00 | 98.00 | 98.00 | 98.00 | 98.00 |

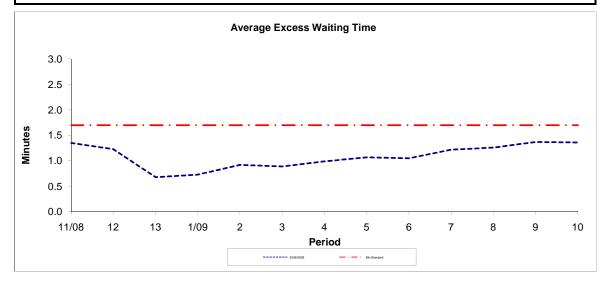


| Period    | 11/08 | 12   | 13   | 1/09 | 2    | 3    | 4    | 5    | 6    | 7    | 8    | 9    | 10   |
|-----------|-------|------|------|------|------|------|------|------|------|------|------|------|------|
| 2008/2009 | 0.76  | 1.07 | 0.33 | 0.80 | 0.59 | 0.89 | 1.16 | 0.78 | 0.47 | 3.93 | 1.31 | 1.66 | 0.70 |

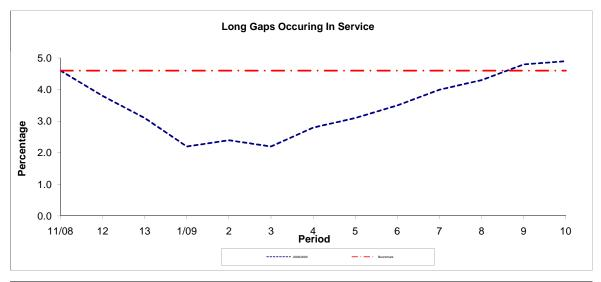


| Period    | 11/08 | 12   | 13   | 1/09 | 2    | 3    | 4    | 5    | 6    | 7    | 8    | 9    | 10   |
|-----------|-------|------|------|------|------|------|------|------|------|------|------|------|------|
| 2008/2009 | 0.73  | 1.11 | 1.06 | 0.67 | 0.68 | 1.11 | 1.16 | 2.31 | 0.68 | 1.86 | 2.08 | 1.91 | 1.16 |





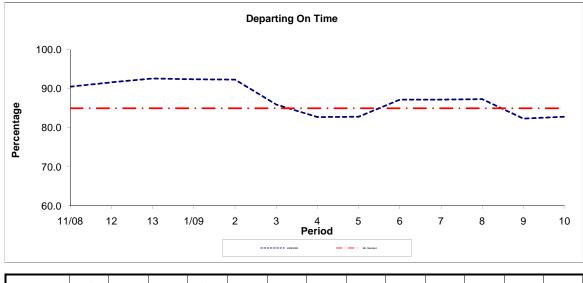
| Period       | 11/08 | 12   | 13   | 1/09 | 2    | 3    | 4    | 5    | 6    | 7    | 8    | 9    | 10   |
|--------------|-------|------|------|------|------|------|------|------|------|------|------|------|------|
| 2008/2009    | 1.35  | 1.23 | 0.68 | 0.73 | 0.92 | 0.89 | 0.99 | 1.07 | 1.05 | 1.22 | 1.26 | 1.37 | 1.36 |
| Min Standard | 1.70  | 1.70 | 1.70 | 1.70 | 1.70 | 1.70 | 1.70 | 1.70 | 1.70 | 1.70 | 1.70 | 1.70 | 1.70 |



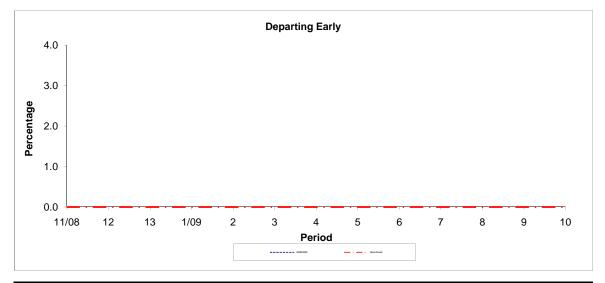
| Period    | 11/08 | 12   | 13   | 1/09 | 2    | 3    | 4    | 5    | 6    | 7    | 8    | 9    | 10   |
|-----------|-------|------|------|------|------|------|------|------|------|------|------|------|------|
| 2008/2009 | 4.60  | 3.80 | 3.10 | 2.20 | 2.40 | 2.20 | 2.80 | 3.10 | 3.50 | 4.00 | 4.30 | 4.80 | 4.90 |
| Benchmark | 4.60  | 4.60 | 4.60 | 4.60 | 4.60 | 4.60 | 4.60 | 4.60 | 4.60 | 4.60 | 4.60 | 4.60 | 4.60 |

Note: Reliability is based on 12 weeks rolling data

# PART B - PERFORMANCE STATISTICS Route N73



| Period       | 11/08 | 12    | 13    | 1/09  | 2     | 3     | 4     | 5     | 6     | 7     | 8     | 9     | 10    |
|--------------|-------|-------|-------|-------|-------|-------|-------|-------|-------|-------|-------|-------|-------|
| 2008/2009    | 90.50 | 91.60 | 92.60 | 92.40 | 92.30 | 85.90 | 82.70 | 82.80 | 87.20 | 87.20 | 87.30 | 82.30 | 82.80 |
| Min Standard | 85.00 | 85.00 | 85.00 | 85.00 | 85.00 | 85.00 | 85.00 | 85.00 | 85.00 | 85.00 | 85.00 | 85.00 | 85.00 |



| Period    | 11/08 | 12   | 13   | 1/09 | 2    | 3    | 4    | 5    | 6    | 7    | 8    | 9    | 10   |
|-----------|-------|------|------|------|------|------|------|------|------|------|------|------|------|
| 2008/2009 |       |      |      |      |      |      |      |      |      |      |      |      |      |
| Benchmark | 0.00  | 0.00 | 0.00 | 0.00 | 0.00 | 0.00 | 0.00 | 0.00 | 0.00 | 0.00 | 0.00 | 0.00 | 0.00 |

Note: Reliability is based on 12 weeks rolling data