7. Service Specification

Route: 96 QC43401

This Service Specification forms section 7 of the ITT and should be read in conjunction with the ITT document, Version 1 dated 29 September 2011.

You are formally invited to tender for the provision of the bus service detailed below and in accordance with this Service Specification. Tenderers must ensure that a Compliant Tender is submitted and this will only be considered for evaluation if all parts of the Tender documents, as set out in section 11, have been received by the Corporation by the Date of Tender. The Tender must be fully completed in the required format, in accordance with the Instructions to Tenderers. A Compliant Tender must comply fully with the requirements of the Framework Agreement; adhere to the requirements of the Service Specification; and reflect the price of operating the Services with new vehicles.

| Terminus Points | Bluewater Bus Station to Woolwich, Thomas Street |
|------------------------------|---|
| Contract Basis | Incentivised |
| Commencement Date | 25 th January 2014 |
| Vehicle Type | 87 capacity, dual door, double deck buses |
| Current Maximum Approved | 10.5 metres long and 2.55 metres wide |
| Dimensions | |
| New Vehicles Mandatory | Yes |
| Hybrid Price Required | Yes |
| Sponsored Route | No |
| Advertising Rights | Operator |
| Minimum Performance Standard | Average Excess Wait Time - No more than 1.10 |
| | minutes |
| Extension Threshold | Average Excess Wait Time Threshold - 0.95 minutes |
| Minimum Operated Mileage | No less than 98.00% |
| Standard | |

The Date of Tender for this ITT is: No later than 12 Noon on Monday 11th February 2013

Tenderers should refer to section 3 of Part A for the Service Specification Explanatory Notes and Appendix B of section 5 for the Example Service Specification of the ITT document.

SERVICE SPECIFICATION

- 1) SERVICE SPEC ROUTE SPECIFICATION INFORMATION
- 2) NOTES
- 3) SCHEDULE REQUIREMENTS & PINCHPOINTS
- 4) OPERATIONAL CONSIDERATIONS
- 5) ROUTE RECORD, CURRENT PERFORMANCE, QSI BY TIME OF DAY, IBUS MILEAGE & QSI POINTS

2) NOTES

Proposed Changes:

At this time, no changes are proposed to the existing service for introduction prior to the commencement of the new Route Agreement for Route No. 96.

Tenderers should note that the following alterations (subject to consultation) are proposed as part of this Service Specification for introduction with the new Route Agreement:

- The Boxing Day service should match the Sunday service.
- Tenderers must identify the cost of the Boxing Day element of this service separately.

Requirements for Registration:

The section of Route No. 96 between Bluewater Bus Station and the Kent County Boundary at the junction of Crayford Road and Whitehill Road will need to be registered with the Traffic Commissioner for the South Eastern and Metropolitan Traffic Area 56 days before the operation commences. The registration should be sent to:

The South Eastern and Metropolitan Traffic Area Office Hillcrest House 386 Harehills Lane LEEDS LS9 6NF

Copies of the registration should be sent to:

Local Bus Planner Transport Integration Kent County Council Gibson Drive, Kings Hill, West Malling, Kent, ME19 4QG

and to:

Bus and Coach Licensing Manager, Consultation Delivery TfL Surface Transport 11th Floor, Zone G8 Palestra 197 Blackfriars Road London SE1 8NJ e-mail: <u>lsp@tfl.gov.uk</u>

The cost of this and any future variation to this registration are to be met by the Operator.

3) SCHEDULE REQUIREMENTS & PINCHPOINTS

3.1) MONDAY TO FRIDAY SCHEDULE REQUIREMENTS & PINCHPOINTS

| Bluewater Bus | Station to Woo | olwich, | Woolwich, Thomas Street to Bluewater | | | | | | |
|-----------------|-----------------------|-----------|--------------------------------------|--------------------|-----------|--|--|--|--|
| Thomas Street | t | | Bus Station | | | | | | |
| First departure | no later than (|)430. | First departure | no later than 0 | 415. | | | | |
| 0425 - 0530 | Every 20 min | utes | 0410 - 0515 | Every 20 minutes | | | | | |
| 0531 - 0600 | Every 15 min | utes | 0516 - 0530 | Every 15 minu | utes | | | | |
| 0601 - 0630 | Every 10 min | utes | 0531 - 0600 | Every 10 minu | utes | | | | |
| 0631 - 0705 | Every 8 min | utes | 0601 - 0640 | Every 8 minu | utes | | | | |
| 0706 - 0905 | Every 7-8 mi | nutes | 0641 - 0840 | Every 7-8 minutes | | | | | |
| | (8 buses per | hour) | | (8 buses per hour) | | | | | |
| 0906 - 2005 | Every 8 minu | ites | 0841 - 1930 | Every 8 minutes | | | | | |
| 2006 - 2035 | Every 10 min | utes | 1931 - 2000 | Every 10 minutes | | | | | |
| 2036 - 0025 | Every 15 min | utes | 2001 - 0020 | Every 15 minutes | | | | | |
| Last departure | no earlier than | 0020. | Last departure no earlier than 0015. | | | | | | |
| Pinchpoints | | | | | | | | | |
| Plumstead | 0710 - 0910 8 minutes | | Bexleyheath, | 0705 - 0905 | 8 minutes | | | | |
| Corner | 1505 - 1630 | 8 minutes | Shopping Centre | 1500 - 1630 | 8 minutes | | | | |

3.2) SATURDAY AND GOOD FRIDAY SCHEDULE REQUIREMENTS & PINCHPOINTS

| Bluewater Bus | Station to Woo | olwich, | Woolwich, Thomas Street to Bluewater | | | | | | |
|-----------------|-----------------|-----------|--------------------------------------|-------------------------------------|-----------|--|--|--|--|
| Thomas Street | | | Bus Station | | | | | | |
| First departure | no later than (|)430. | First departure | First departure no later than 0415. | | | | | |
| 0425 - 0650 | Every 20 min | utes | 0410 - 0555 | Every 20 min | utes | | | | |
| 0651 - 0735 | Every 15 min | utes | 0556 - 0655 | Every 15 min | utes | | | | |
| 0736 - 0845 | Every 10 min | utes | 0656 - 0725 | Every 10 minutes | | | | | |
| 0846 - 1915 | Every 8 min | utes | 0726 - 1755 | Every 8 minutes | | | | | |
| 1916 - 2005 | Every 10 min | utes | 1756 - 1815 | Every 10 minutes | | | | | |
| 2006 - 0025 | Every 15 min | utes | 1816 - 0020 | Every 15 minutes | | | | | |
| Last departure | no earlier than | 0020. | Last departure no earlier than 0015. | | | | | | |
| Pinchpoints | | | | | | | | | |
| Plumstead | 0935 - 1135 | 8 minutes | Bexleyheath, | 0910 - 1110 | 8 minutes | | | | |
| Corner | | | Shopping Centre | | | | | | |

3) SCHEDULE REQUIREMENTS & PINCHPOINTS - continued

3.3) SUNDAY AND PUBLIC HOLIDAY SCHEDULE REQUIREMENTS & PINCHPOINTS

| Bluewater Bus | Station to Woo | olwich, | Woolwich, Thomas Street to Bluewater | | | | |
|-----------------|------------------|------------|--------------------------------------|------------------|------------|--|--|
| Thomas Street | t | | Bus Station | | | | |
| First departure | no later than C | 600. | First departure no later than 0505. | | | | |
| 0555 - 0700 | Every 30 minu | utes | 0500 - 0605 | Every 30 min | utes | | |
| 0701 - 0800 | Every 20 minu | utes | 0606 - 0705 | Every 20 minutes | | | |
| 0801 - 0900 | Every 15 minu | utes | 0706 - 0900 | Every 15 minutes | | | |
| 0901 - 1920 | Every 12 minutes | | 0901 - 1800 | Every 12 minutes | | | |
| 1921 - 0025 | Every 15 minutes | | 1801 - 0020 | Every 15 minutes | | | |
| Last departure | no earlier than | 0020. | Last departure no earlier than 0015. | | | | |
| Pinchpoints | | | | | | | |
| Plumstead | 1020 - 1145 | 12 minutes | Bexleyheath, | 1020 - 1145 | 12 minutes | | |
| Corner | | | Shopping | | | | |
| | | | Centre | | | | |

The Boxing Day service should match the Sunday service.

Tenderers must identify the cost of the Boxing Day element of this service separately

4) **OPERATIONAL CONSIDERATIONS**

- 4.1) Route No. 96 can suffer unpredictable traffic delays in the Bluewater, Bexleyheath, Welling and Woolwich areas.
- 4.2) Congestion around Bluewater can be particularly heavy in the Christmas shopping period, and tenderers are invited to submit separate proposals to improve control and / or schedule robustness in that period.
- 4.3) Crossrail will connect the City, Canary Wharf, the West End and Heathrow Airport to commuter areas east and west of the capital. Major construction of the railway began in 2010, with services expected to commence in 2018. The construction impacts of Crossrail could affect Route No. 96 and it is anticipated that some passenger demand for Route No. 96 may shift to this line when it opens. Route No. 96 will be reviewed closer to the opening date.

5) ROUTE RECORD, CURRENT PERFORMANCE, QSI BY TIME OF DAY, IBUS MILEAGE & QSI POINTS

- 5.1) ROUTE RECORD As per Busnet Printout.
- 5.2) CURRENT PERFORMANCE As per current print out.
- 5.3) QSI BY TIME OF DAY As per current print out.
- 5.4) IBUS MILEAGE & QSI POINTS As per current print out.

LONDON BUSES - ROUTE DESCRIPTION

ROUTE 96: Bluewater, Shopping Centre - Woolwich, Monk Street

Date of Structural Change: 25 January 2014.Date of Service Change: 25 January 2014.Reason for Issue: New Tender .

STREETS TRAVERSED

Towards Woolwich, Monk Street: Bluewater Bus Station, Bluewater Access Road, Bluewater Parkway, St Clements Way, St Clements Way Slip Road, St Clements Way, Watling Street, The Brent, East Hill, Overy Liberty, East Hill, Dartford High Street, Market Street, Market Street (North Side), Market Street, Lowfield Street, Instone Road, Highfield Road, West Hill, Dartford Road, Crayford Road, Roman Way, London Road, Watling Street, Broadway, Bexleyheath Broadway, Arnsberg Way, Mayplace Road West, Market Place, Friswell Place, Arnsberg Way, Bexleyheath Broadway, Crook Log, Park View Road, Welling High Street, Upper Wickham Lane, Wickham Lane, Plumstead High Street, Plumstead Road, Woolwich New Road, Thomas Street.

Special Journey towards Woolwich, Monk Street between Bluewater Parkway and The Brent:

when traffic conditions dictate operate from Bluewater Parkway, then via St Clements Way, London Road rejoining line of route at The Brent.

Towards Bluewater, Shopping Centre: Thomas Street, Woolwich New Road, Plumstead Road, Plumstead High Street, Wickham Lane, Upper Wickham Lane, Welling High Street, Park View Road, Crook Log, Bexleyheath Broadway, Arnsberg Way, Geddes Place, Mayplace Road West, Arnsberg Way, Bexleyheath Broadway, Watling Street, London Road, Crayford Road, Dartford Road, West Hill, Highfield Road North, Westgate Road, Home Gardens, East Hill, The Brent, East Hill, Watling Street, Bean Lane, Watling Street, Bean Lane, St Clements Way, Bluewater Parkway, Lime Tree Avenue, Bluewater Access Road, Bluewater Bus Station.

Special Journey towards Bluewater, Shopping Centre between The Brent and Bluewater Parkway:

when traffic conditions dictate operate from The Brent, then via London Road, St Clements Way rejoining line of route at Bluewater Parkway.

AUTHORISED STANDS, CURTAILMENT POINTS, & BLIND DESCRIPTIONS

Please note that only stands, curtailment points, & blind descriptions as detailed in this contractual document may be used.

BLUEWATER BUS STATION

Private stand for eight buses shared with Kent County Council and Arriva commercial services in centre of bus station in Bluewater Bus Station.

Buses proceed from Bluewater Bus Station direct to stand, departing to Bluewater Bus Station. Set down in Bluewater Bus Station, at Stop 7 (OC741 - Bluewater Shopping Centre, Last Stop on LOR: OC741 - Bluewater Shopping Centre) and pick up in Bluewater Bus Station, at Stop 10 (OC459 - Bluewater Shopping Centre, First Stop on LOR: OC459 - Bluewater Shopping Centre).

| AVAILABILITY: | At any time. |
|-------------------------|--|
| OPERATING RESTRICTIONS: | No more than 2 buses on Route 96 should be scheduled |
| | to stand at any one time. |
| MEAL RELIEFS: | No meal relief vehicles to stand at any time. |
| FERRY VEHICLES: | No ferry vehicles to park on stand at any time. |
| BLIND DISPLAY: | Bluewater. |
| OTHER INFORMATION: | -Contact Bluewater Park Bus Station for details. |

DARTFORD, HOME GARDENS (from WOOLWICH, MONK STREET)

Public stand for one bus on north side of Home Gardens, between bus stops C and D. Buses proceed from Home Gardens direct to stand, departing via Home Gardens, East Hill, Dartford High Street and Market Street to Market Street (North Side). Set down in Home Gardens, at Alighting Point (BP3358 - Dartford Station #, Last Stop on LOR: BP3358 -Dartford Station #) and pick up in Market Street (north Side), L (BP3354 - Market Street, First Stop on LOR: BP3354 - Market Street).

| AVAILABILITY: | At any time. |
|-------------------------|---|
| OPERATING RESTRICTIONS: | Unscheduled curtailments only. |
| MEAL RELIEFS: | No meal relief vehicles to stand at any time. |
| FERRY VEHICLES: | No ferry vehicles to park on stand at any time. |
| BLIND DISPLAY: | Dartford. |
| | |

CRAYFORD, ROMAN WAY (from WOOLWICH, MONK STREET)

Public stand for one bus on south east side of Roman Way (formerly Stadium Road), in rear of bay alongside Sainsbury's car park, commencing at a point 85 metres south west of the centre line of Crayford Road.

Buses proceed from Crayford Road via Roman Way to stand, departing to Roman Way. Set down in Roman Way, at Alighting Point (R0075 - Crayford Bridge / Sainsbury's, Last Stop on LOR: 6334 - Bexley Lane) and pick up in Roman Way, at Stop N (37371 - Crayford Bridge / Sainsbury's, First Stop on LOR: 37371 - Crayford Bridge / Sainsbury's).

AVAILABILITY:At any time.OPERATING RESTRICTIONS:Unscheduled curtailments only.MEAL RELIEFS:No meal relief vehicles to stand at any time.FERRY VEHICLES:No ferry vehicles to park on stand at any time.BLIND DISPLAY:Crayford.

BEXLEYHEATH SHOPPING CENTRE, FRISWELL PLACE (from WOOLWICH, MONK STREET)

Private stand for five buses in marked bays in parking area on south side of Arnsberg Way west of junction with Friswell Place.

Buses proceed from Bexleyheath Broadway via Arnsberg Way and Friswell Place Bus Stand to stand, departing via Friswell Place Bus Stand, Friswell Place, Arnsberg Way and Geddes Place to Market Place. Set down in Bexleyheath Broadway, at Stop B (6286 -Bexleyheath Asda, Last Stop on LOR: 6286 - Bexleyheath Asda) and pick up in Market Place, at Stop M (27306 - Market Place / Bexleyheath Clock Tower, First Stop on LOR: 27306 - Market Place / Bexleyheath Clock Tower).

| AVAILABILITY: | At any time. |
|-------------------------|---|
| OPERATING RESTRICTIONS: | Unscheduled curtailments only. |
| MEAL RELIEFS: | No meal relief vehicles to stand at any time. |
| FERRY VEHICLES: | No ferry vehicles to park on stand at any time. |
| BLIND DISPLAY: | Bexleyheath, Shopping Centre. |

BEXLEYHEATH SHOPPING CENTRE, GEDDES PLACE (from Bluewater, Shopping Centre)

Private stand for three buses in marked bays in parking area between Geddes Place and Arnsberg Way, commencing at east kerb line of Geddes Place.

Buses proceed from Arnsberg Way via Geddes Place South Bay to stand, departing via Geddes Place South Bay and Geddes Place to Mayplace Road West. Set down in Geddes Place South Bay, at Alighting Point (40020 - Geddes Place, Last Stop on LOR: 6323 - Bexleyheath / Civic Centre) and pick up in Mayplace Road West, at Stop P (23251 - Mayplace Rd West/bexleyheath Clock Tower, First Stop on LOR: 23251 - Mayplace Rd West/bexleyheath Clock Tower).

| At any time. |
|---|
| Unscheduled curtailments only |
| No meal relief vehicles to stand at any time. |
| No ferry vehicles to park on stand at any time. |
| Bexleyheath, Shopping Centre. |
| |

WELLING, NAGS HEAD LANE

Public stand for two buses on east side of Nags Head Lane, commencing at the lamp standard 3 metres north of the Nag's Head public house car park and extending 20 metres north.

From Bluewater, Shopping Centre.

Buses proceed from Upper Wickham Lane via Nag's Head Lane to stand, departing via Nag's Head Lane and Welling High Street to Park View Road. Set down in Upper Wickham Lane, at Stop M (6308 - Upper Wickham Lane / Coton Road, Last Stop on LOR: 6308 - Upper Wickham Lane / Coton Road) and pick up in Park View Road, at Stop BA (25819 - Guy, Earl Of Warwick, First Stop on LOR: 25819 - Guy, Earl Of Warwick).

From Woolwich, Monk Street.

Buses proceed from Upper Wickham Lane via Nag's Head Lane to stand, departing via Nag's Head Lane to Welling High Street. Set down in Upper Wickham Lane, at Stop F (6309 - Upper Wickham Lane / Burnell Avenue, Last Stop on LOR: 6309 - Upper Wickham Lane / Burnell Avenue) and pick up in Welling High Street, at Stop T (6805 - Welling Corner / Nags Head Lane, First Stop on LOR: 6308 - Upper Wickham Lane / Coton Road).

| AVAILABILITY: | At any time. |
|-------------------------|---|
| OPERATING RESTRICTIONS: | Unscheduled curtailments only. |
| MEAL RELIEFS: | No meal relief vehicles to stand at any time. |
| FERRY VEHICLES: | No ferry vehicles to park on stand at any time. |
| BLIND DISPLAY: | Welling Corner. |

PLUMSTEAD BUS GARAGE

Private stand in Stagecoach's Plumstead Bus Garage.

From Bluewater, Shopping Centre.

Buses proceed from Plumstead High Street via Plumstead Road, Pettman Crescent and Plumstead Bus Garage to stand, departing via Plumstead Bus Garage and Pettman Crescent to Plumstead Road. Set down in Plumstead High Street, at stop WK (26621 -Lakedale Road, Last Stop on LOR: 26621 - Lakedale Road) and pick up in Plumstead Road, at stop B (34577 - Plumstead High Street / Plumstead Stn #, First Stop on LOR: 34577 - Plumstead High Street / Plumstead Stn #).

From Woolwich, Monk Street.

Buses proceed from Plumstead Road via Pettman Crescent and Plumstead Bus Garage to stand, departing via Plumstead Bus Garage, Service Road and Pettman Crescent to Plumstead Road. Set down in Plumstead Road, at stop A (BP1283 - Plumstead Bus Garage, Last Stop on LOR: BP1283 - Plumstead Bus Garage) and pick up in Plumstead Road, at stop WL (36604 - Plumstead Road / Plumstead Station #, First Stop on LOR: 36604 - Plumstead Road / Plumstead Station #).

| AVAILABILITY: | At any time. |
|-------------------------|---|
| OPERATING RESTRICTIONS: | Unscheduled curtailments only |
| MEAL RELIEFS: | No meal relief vehicles to stand at any time. |
| FERRY VEHICLES: | No ferry vehicles to park on stand at any time. |
| BLIND DISPLAY: | Plumstead Station. |

WOOLWICH, MONK STREET

Public stand for five buses in Monk Street in three parts:

1 - For two buses on the west side commencing 52 metres north of Castile Road and extending 25 metres south.

2 - For two buses on the west side commencing 42 metres north of Calderwood Street extending 25 metres south.

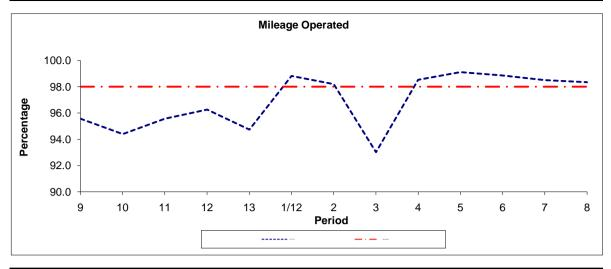
3 - For one bus on east side commencing 10 metres north of Calderwood Street extending 13.5 metres north.

Buses proceed from Thomas Street via Calderwood Street and Monk Street to stand, departing via Monk Street, Bus Turning Circle, Monk Street and Calderwood Street to Thomas Street. Set down in Thomas Street, at stop W (36541 - Thomas Street, Last Stop on LOR: 36541 - Thomas Street) and pick up in Thomas Street, at stop T (37149 - Thomas Street / Greens End, First Stop on LOR: 37149 - Thomas Street / Greens End).

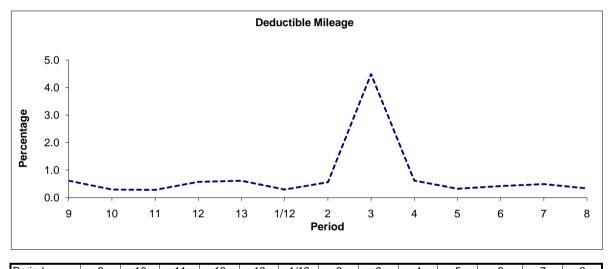
| AVAILABILITY: | At any time. |
|-------------------------|--|
| OPERATING RESTRICTIONS: | No more than 2 buses on Route 96 should be scheduled to stand at any one time. |
| MEAL RELIEFS: | No meal relief vehicles to stand at any time. |
| FERRY VEHICLES: | No ferry vehicles to park on stand at any time. |
| BLIND DISPLAY: | Woolwich. |

PART B - PERFORMANCE STATISTICS

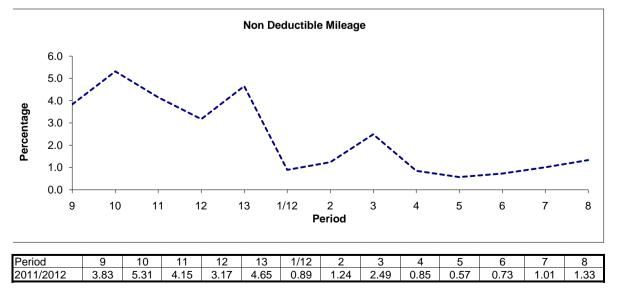
Route 96



| Period | 9 | 10 | 11 | 12 | 13 | 1/12 | 2 | 3 | 4 | 5 | 6 | 7 | 8 |
|--------------|-------|-------|-------|-------|-------|-------|-------|-------|-------|-------|-------|-------|-------|
| 2011/2012 | 95.56 | 94.40 | 95.57 | 96.26 | 94.74 | 98.82 | 98.20 | 93.02 | 98.53 | 99.11 | 98.85 | 98.50 | 98.34 |
| Min Standard | 98.00 | 98.00 | 98.00 | 98.00 | 98.00 | 98.00 | 98.00 | 98.00 | 98.00 | 98.00 | 98.00 | 98.00 | 98.00 |

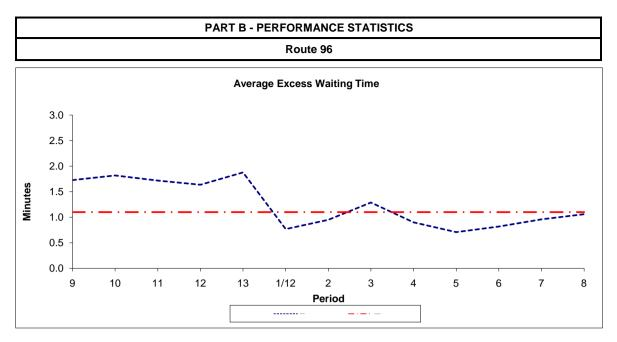


| Period | 9 | 10 | 11 | 12 | 13 | 1/12 | 2 | 3 | 4 | 5 | 6 | 1 | 8 |
|-----------|------|------|------|------|------|------|------|------|------|------|------|------|------|
| 2011/2012 | 0.61 | 0.29 | 0.28 | 0.57 | 0.61 | 0.29 | 0.56 | 4.49 | 0.62 | 0.32 | 0.42 | 0.49 | 0.33 |
| | | | | | | | | | | | | | |
| | | | | | | | | | | | | | |

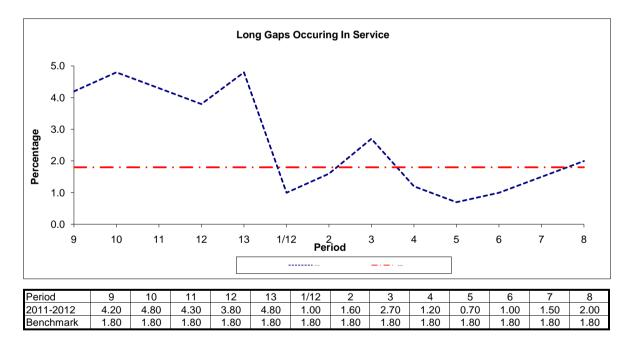


Note : Mileage is based on 4 weeks data

Performance affected by industrial action in p3 2012/13.



| Period | 9 | 10 | 11 | 12 | 13 | 1/12 | 2 | 3 | 4 | 5 | 6 | 7 | 8 |
|--------------|------|------|------|------|------|------|------|------|------|------|------|------|------|
| 2011-2012 | 1.73 | 1.82 | 1.72 | 1.64 | 1.88 | 0.77 | 0.95 | 1.29 | 0.90 | 0.71 | 0.82 | 0.96 | 1.06 |
| Min Standard | 1.10 | 1.10 | 1.10 | 1.10 | 1.10 | 1.10 | 1.10 | 1.10 | 1.10 | 1.10 | 1.10 | 1.10 | 1.10 |



Note : Reliability is actual performance under full iBus (4 weeks data). Minimum Standards and Benchmarks are those applicable under the new contract.

ROUTE 96 - FULL IBUS RESULTS BY TIME OF DAY QUARTER 3 2011/12 TO QUARTER 2 2012/13 (17/09/11 - 14/09/12)

MONDAY - FRIDAY

| Time Period | Expected Buses | On AVL (%) | J | Excess Waiting Time (EWT) (mins) | | Probability of Waiting < 10 mins (%) | Probability of Waiting 10-20 mins (%) | Probability of Waiting 20-30 mins (%) | Probability of Waiting > 30 mins (%) | Long Gaps (%) | Maximum Gap (mins) |
|-------------|-------------------|------------|------|--|------|---|--|--|---|------------------|--------------------------|
| 0500 - 0700 | 37,135. | 97.9 | 6.26 | 0.79 | 7.06 | 79.4 | 18.8 | 1.7 | 0.1 | 0.2 | 54 |
| 0700 - 1000 | 93,760. | 97.1 | 3.80 | 1.13 | 4.93 | 89.7 | 9.3 | 0.8 | 0.1 | 2.7 | 50 |
| 1000 - 1300 | 88,027. | 97.7 | 4.00 | 1.15 | 5.15 | 88.8 | 10.4 | 0.7 | 0.1 | 2.1 | 55 |
| 1300 - 1600 | 89,994. | 95.0 | 3.97 | 1.55 | 5.52 | 84.9 | 13.6 | 1.3 | 0.2 | 3.9 | 60 |
| 1600 - 1900 | 89,171. | 96.2 | 3.97 | 1.77 | 5.74 | 84.3 | 13.8 | 1.8 | 0.2 | 4.6 | 64 |
| 1900 - 2200 | 67,026. | 100.7 | 5.15 | 1.15 | 6.30 | 78.2 | 19.2 | 2.3 | 0.4 | 2.5 | 57 |
| 2200 - 2400 | 29,724. | 103.0 | 7.50 | 0.66 | 8.16 | 65.3 | 31.8 | 2.7 | 0.2 | 0.2 | 62 |
| Summary | 494,837. | 97.6 | 4.29 | 1.35 | 5.64 | 84.6 | 13.8 | 1.4 | 0.2 | 3.1 | 64 |

SATURDAY

| Time Period | Expected Buses | On AVL (%) | Scheduled Waiting Time (SWT) (mins) | Excess Waiting Time (EWT) (mins) | J | Probability of Waiting < 10 mins (%) | Probability of Waiting 10-20 mins (%) | Probability of Waiting 20-30 mins (%) | Probability of Waiting > 30 mins (%) | Long Gaps (%) | Maximum Gap (mins) |
|-------------|-------------------|------------|---|--|-------|---|--|--|---|------------------|--------------------------|
| 0500 - 0700 | 5,247. | 96.2 | 9.38 | 0.71 | 10.09 | 53.4 | 40.1 | 5.9 | 0.7 | 0.1 | 61 |
| 0700 - 1000 | 16,016. | 96.7 | 4.78 | 1.14 | 5.92 | 84.5 | 14.6 | 0.9 | 0.0 | 1.2 | 43 |
| 1000 - 1300 | 19,136. | 97.0 | 3.93 | 1.43 | 5.35 | 86.1 | 12.6 | 1.2 | 0.1 | 3.5 | 40 |
| 1300 - 1600 | 18,502. | 94.8 | 4.00 | 2.09 | 6.09 | 80.9 | 16.5 | 2.2 | 0.4 | 5.9 | 48 |
| 1600 - 1900 | 18,735. | 97.2 | 3.99 | 1.34 | 5.33 | 87.2 | 11.5 | 1.2 | 0.1 | 3.3 | 48 |
| 1900 - 2200 | 11,330. | 102.5 | 6.20 | 1.15 | 7.35 | 70.6 | 25.3 | 3.6 | 0.5 | 1.7 | 47 |
| 2200 - 2400 | 6,080. | 101.6 | 7.50 | 0.86 | 8.36 | 64.1 | 31.9 | 3.5 | 0.5 | 0.5 | 51 |
| Summary | 95,046. | 97.5 | 4.64 | 1.47 | 6.10 | 81.1 | 16.7 | 1.9 | 0.3 | 3.3 | 61 |

SUNDAY AND BANK HOLIDAYS

| Time Period | Expected Buses | On AVL (%) | | Excess Waiting Time (EWT) (mins) | | Probability of Waiting < 10 mins (%) | Probability of Waiting 10-20 mins (%) | Probability of Waiting 20-30 mins (%) | Probability of Waiting > 30 mins (%) | Long Gaps (%) | Maximum Gap (mins) |
|-------------|-------------------|------------|-------|--|-------|---|--|--|---|------------------|--------------------------|
| 0500 - 0700 | 2,871. | 95.2 | 13.80 | 0.52 | 14.32 | 48.7 | 28.8 | 18.1 | 4.5 | 3.7 | 64 |
| 0700 - 1000 | 11,064. | 97.0 | 7.80 | 0.96 | 8.76 | 65.9 | 29.6 | 4.0 | 0.6 | 0.3 | 61 |
| 1000 - 1300 | 14,324. | 96.1 | 5.84 | 1.46 | 7.30 | 72.7 | 23.4 | 3.4 | 0.5 | 1.8 | 67 |
| 1300 - 1600 | 14,210. | 94.9 | 5.86 | 2.07 | 7.94 | 69.1 | 25.2 | 5.0 | 0.8 | 2.7 | 51 |
| 1600 - 1900 | 14,059. | 98.4 | 5.93 | 1.39 | 7.32 | 72.4 | 24.3 | 3.1 | 0.3 | 1.1 | 51 |
| 1900 - 2200 | 11,336. | 102.1 | 7.19 | 0.99 | 8.18 | 65.5 | 30.5 | 3.5 | 0.4 | 0.7 | 46 |
| 2200 - 2400 | 7,352. | 101.0 | 7.50 | 0.35 | 7.85 | 66.4 | 32.5 | 1.1 | 0.1 | 0.1 | 43 |
| Summary | 75,216. | 97.8 | 6.49 | 1.39 | 7.88 | 69.3 | 26.3 | 3.9 | 0.6 | 1.5 | 67 |

ALL DAYS

| Time Period | Expected Buses | On AVL (%) | | Excess Waiting Time (EWT) (mins) | | Probability of Waiting < 10 mins (%) | Probability of Waiting 10-20 mins (%) | Probability of Waiting 20-30 mins (%) | Probability of Waiting > 30 mins (%) | Long Gaps (%) | Maximum Gap (mins) |
|-------------|-------------------|------------|------|--|------|---|--|--|---|------------------|--------------------------|
| 0500 - 0700 | 45,253. | 97.5 | 7.06 | 0.76 | 7.82 | 74.7 | 21.7 | 3.1 | 0.4 | 0.4 | 64 |
| 0700 - 1000 | 120,840. | 97.1 | 4.08 | 1.12 | 5.20 | 88.1 | 10.8 | 0.9 | 0.2 | 2.4 | 61 |
| 1000 - 1300 | 121,487. | 97.4 | 4.20 | 1.23 | 5.43 | 86.5 | 12.3 | 1.1 | 0.2 | 2.3 | 67 |
| 1300 - 1600 | 122,706. | 94.9 | 4.17 | 1.69 | 5.86 | 82.7 | 15.2 | 1.8 | 0.3 | 4.0 | 60 |
| 1600 - 1900 | 121,965. | 96.6 | 4.16 | 1.69 | 5.84 | 83.5 | 14.5 | 1.8 | 0.2 | 4.2 | 64 |
| 1900 - 2200 | 89,692. | 101.1 | 5.51 | 1.13 | 6.64 | 75.8 | 21.2 | 2.6 | 0.4 | 2.2 | 57 |
| 2200 - 2400 | 43,156. | 102.5 | 7.50 | 0.64 | 8.14 | 65.3 | 31.9 | 2.5 | 0.3 | 0.3 | 62 |
| Summary | 665,099. | 97.6 | 4.55 | 1.36 | 5.91 | 82.7 | 15.4 | 1.7 | 0.2 | 3.0 | 67 |

Transport for London - QSI Points and Mileage

05/10/2011

QSI Points are highlighted in blue.

Route Service change

Date

| 96 | | | |
|------|---|--|--|
| 2824 | 0 | | |

Reason for Issue

TRANCHE 434

Mileage Update

| | | OUT DIRECTION | | |
|----------------|-----------------|--|--------|-------|
| Timing Point | | | | |
| Code BLUEBS | Stop Number | Stop Name | Metres | Miles |
| DARTMS | OC459 BP3354 | Bluewater Shopping Centre Market Street | 6624 | 4.12 |
| DARTIVIS | BP3357 | Instone Road Police Station | 319 | 0.20 |
| | BP3356 | Dartford Magistrates Court | 342 | 0.20 |
| | 20835 | West Hill / Tower Road | 394 | 0.21 |
| | 6357 | West Hill School | 399 | 0.24 |
| | 6355 | Dartford Road / Havelock Road | 266 | 0.17 |
| | 6351 | Maiden Lane | 504 | 0.31 |
| | 6349 | Heath Road | 413 | 0.31 |
| CRAYTH | 6347 | Crayford Town Hall | 386 | 0.20 |
| CIGHTI | 37371 | Crayford Bridge / Sainsbury's | 165 | 0.10 |
| | 6367 | Bexley Lane | 360 | 0.22 |
| | 26152 | Bigs Hill Wood | 489 | 0.30 |
| | 6330 | Old Road | 326 | 0.20 |
| | 6329 | Park Grove | 391 | 0.24 |
| | 6327 | Watling Street / Pinnacle Hill | 248 | 0.15 |
| | 6323 | Bexleyheath / Civic Centre | 329 | 0.20 |
| BEXHSC | 27306 | Market Place / Bexleyheath Clock Tower | 410 | 0.25 |
| | 6287 | Bexleyheath Asda | 495 | 0.31 |
| | 6290 | Lion Road | 423 | 0.26 |
| | 6294 | Upton Road | 236 | 0.15 |
| | BP2437 | Crook Log / Dallin Road | 262 | 0.16 |
| | 37322 | Park View Road / Crook Log | 368 | 0.23 |
| | 6301 | Bethel Road | 223 | 0.14 |
| | 6303 | Guy, Earl Of Warwick | 236 | 0.15 |
| WELLCR | 6805 | Welling Corner / Nags Head Lane | 373 | 0.23 |
| | 6308 | Upper Wickham Lane / Coton Road | 338 | 0.21 |
| | 6310 | Upper Wickham Lane / Burnell Avenue | 254 | 0.16 |
| | 6314 | East Road | 242 | 0.15 |
| | 6316 | Lovel Avenue | 256 | 0.16 |
| UPWLWS | 6317 | Upper Wickham Lane / Wickham Street | 270 | 0.17 |
| | 6319 | Foresters Arms | 425 | 0.26 |
| | 6336 | Littledale | 390 | 0.24 |
| | 6338 | King's Highway | 180 | 0.11 |
| | 6342 | Rutherglen Road | 416 | 0.26 |
| PLUMCR | 26614 | Plumstead Corner / Rockmount Road | 523 | 0.32 |
| | 26617 | Plumstead High St / Police Station | 371 | 0.23 |
| | 26619 | Bannockburn Road | 220 | 0.14 |
| | 26621 | Lakedale Road | 204 | 0.13 |
| PLUMSN | 36604 | Plumstead Road / Plumstead Station | 532 | 0.33 |
| | 34579 | Greenwich Community College | 268 | 0.17 |
| | 8931 | Maxey Road | 229 | 0.14 |
| | BP4396 | Plumstead Road / Woolwich Public Market | 434 | 0.27 |
| WOOLAS | 35482 | Woolwich Arsenal Station | 257 | 0.16 |
| WOOLTS | 36541 | Thomas Street | 244 | 0.15 |
| | | | | |
| | | | | |
| | | | | |
| | | | | |
| | TOTAL ROUTE | MILEAGE - OUT DIRECTION | 21034 | 13.07 |
| | | | | |

| | | BACK DIRECTION | | |
|----------------------|--------------|---|------------|--------------|
| Timing Point Code | Stop Number | Stop Name | Metres | Miles |
| WOOLTS | 37149 | Thomas Street / Greens End | metres | ivines |
| WOOLAS | BP5480 | Woolwich Arsenal Station | 214 | 0.13 |
| | BP5540 | Plumstead Road / Woolwich Public Market | 308 | 0.19 |
| | R0385 | Maxey Road | 442 | 0.27 |
| PD GRP | BP1283 | Plumstead Bus Garage | 272 | 0.17 |
| PLUMSN | 34577 | Plumstead High Street / Plumstead Stn | 357 | 0.22 |
| | 1817 | Lakedale Road | 430 | 0.27 |
| | 9166 | Plumstead High St / Police Station | 289 | 0.18 |
| | 26616 | Purrett Road | 234 | 0.15 |
| | 1819 | Plumstead Corner / Church Manorway | 179 | 0.11 |
| | 6343 | Rutherglen Road | 529 | 0.33 |
| | 6339 | King's Highway | 339 | 0.21 |
| | 6337 | Littledale | 257 | 0.16 |
| | 6335 | Cemetery Road | 269 | 0.17 |
| | 6320 | Plumstead Cemetery | 387 | 0.24 |
| UPWLWS | 6318 | Upper Wickham Lane / Wickham Street | 314 | 0.20 |
| | BP1334 | Lovel Avenue | 258 | 0.16 |
| | 6313 | Somerhill Road | 204 | 0.13 |
| | 6309 | Upper Wickham Lane / Burnell Avenue | 226 | 0.14 |
| | 6307 | Upper Wickham Lane / Coton Road | 183 | 0.11 |
| WELLCR | 35773 | Welling High Street / Upper Wickham Lane | 202 | 0.13 |
| | 25819 | Guy, Earl Of Warwick | 450 | 0.28 |
| | 6302 | Bethel Road | 410 | 0.25 |
| | 20796 | Crook Log Leisure Centre | 276 | 0.17 |
| | BP2438 | Crook Log / Dallin Road | 323 | 0.20 |
| | 6295 | Upton Road | 225 | 0.14 |
| | 3725 | Lion Road | 339 | 0.21 |
| | 6286 | Bexleyheath Asda | 317 | 0.20 |
| BEXHSC | 23251 | Mayplace Rd West/Bexleyheath Clock Tower | 568 | 0.35 |
| | 6324 | Bexleyheath / Civic Centre | 317 | 0.20 |
| | 6326 | Watling Street / Pinnacle Hill | 281 | 0.17 |
| | 6328 | Park Grove | 234 | 0.15 |
| | 7540 | Old Road | 491 | 0.31 |
| | 26153 | Bigs Hill Wood | 232 | 0.14 |
| | BP3207 | Bourne Road | 164 | 0.10 |
| | 6334 | Bexley Lane | 229 | 0.14 |
| 00.000 | 28236 | Crayford Bridge | 420 | 0.26 |
| CRAYTH | 23118 | Crayford Town Hall | 120 | 0.07 |
| | 6348 6350 | Heath Road Maiden Lane | 531 253 | 0.33 0.16 |
| | 6350 | Maiden Lane Bird In Hand | 253 168 | 0.16 |
| | 6352 | Bird In Hand Dartford Road / Havelock Road | 168 228 | 0.10 |
| | 6354 | West Hill School | 387 | 0.14 |
| | 28178 | West Hill / Tower Road | 387 | 0.24 |
| | 6360 | Priory Hill | 374 192 | 0.23 |
| DARTHG | BP3358 | Home Gardens / Dartford Station | 667 | 0.12 |
| DANTIG | BP3353 | Hanau Bridge | 324 | 0.41 |
| BLUEBS | OC741 | Bluewater Shopping Centre | 6298 | 3.91 |
| 520205 | 00/41 | bidenater shopping centre | 0200 | 5.51 |
| | | | 20711 | 12.87 |
| | TOTAL ROUTE | MILEAGE - BACK DIRECTION | metres | miles |
| | | | | |