7. Service Specification

Route: 221 Contract Reference: QC54002

This Service Specification forms section 7 of the ITT and should be read in conjunction with the ITT document, Version 1 dated 29 September 2011.

You are formally invited to tender for the provision of the bus service detailed below and in accordance with this Service Specification. Tenderers must ensure that a Compliant Tender is submitted and this will only be considered for evaluation if all parts of the Tender documents, as set out in section 11, have been received by the Corporation by the Date of Tender. The Tender must be fully completed in the required format, in accordance with the Instructions to Tenderers. A Compliant Tender must comply fully with the requirements of the Framework Agreement; adhere to the requirements of the Service Specification; and reflect the price of operating the Services with new vehicles.

Route Number	221								
Terminus Points	Option 1:								
	Leg 1: Edgware Station, Bus Station and Turnpike								
	Lane Station, Bus Station.								
	Leg 2: North Finchley, Bus Station, Tally Ho Corner								
	and Turnpike Lane Station, Bus Station								
	Option 2: Edgware Station, Bus Station and								
	Turnpike Lane Station, Bus Station								
Contract Basis	Incentivised								
Commencement Date	5 th November 2016								
Vehicle Type	87 capacity, dual door, double deck								
Current Maximum Approved	10.1 metres long and 2.55 metres wide								
Dimensions									
New Vehicles Mandatory	Yes								
Hybrid Price Required	Yes								
Sponsored Route	No								
Advertising Rights	Operator								
Minimum Performance Standard	Average Excess Wait Time - No more than 1.10								
(Options 1 & 2)	minutes								
Extension Threshold	Average Excess Wait Time Threshold - 1.00 minutes								
(Option 1 & 2)									
Minimum Operated Mileage	No less than 98.00%								
Standard (Option 1 & 2)									

The Date of Tender for this ITT is: No later than 12 Noon on Monday 7th December 2015.

Tenderers should refer to section 3 of Part A for the Service Specification Explanatory Notes and Appendix B of section 5 for the Example Service Specification of the ITT document.

SERVICE SPECIFICATION

- 1) SERVICE SPEC ROUTE SPECIFICATION INFORMATION
- 2) NOTES
- 3) SCHEDULE REQUIREMENTS & PINCHPOINTS
- 4) OPERATIONAL CONSIDERATIONS
- 5) ROUTE RECORD, CURRENT PERFORMANCE, QSI BY TIME OF DAY, IBUS MILEAGE & QSI POINTS

2) NOTES

Proposed Changes:

At this time, no changes are proposed to the existing service for introduction prior to the commencement of the new Route Agreement for Route No. 221.

Tenderers should note that the following alterations (subject to consultation) are proposed as part of this Service Specification for introduction with the new Route Agreement:

Option 1

No changes are proposed.

Option 2

The short leg on Route No. 221 from North Finchley, Bus Station to Turnpike Lane Station is withdrawn. All journeys are specified to operate end to end between Turnpike Lane Station, Bus Station and Edgware Station, Bus Station.

Tenderers are also encouraged to offer two axle vehicles with a longer wheelbase and increased capacity, subject to route constraints. Tenders offering such vehicles will be welcomed and carefully considered by the Corporation. Triaxle vehicles are not being considered by the Corporation at this time.

Operators should provide the following prices:

- 1. Annual diesel price based on minimum 5 year contract.
- 2. Annual hybrid price based on minimum 5 year contract.
- 3. Annual hybrid price with upfront payment of capital difference between diesel and hybrid for 5 year contract.

3) SCHEDULE REQUIREMENTS & PINCHPOINTS

3.1) MONDAY TO FRIDAY SCHEDULE REQUIREMENTS & PINCHPOINTS

OPTION 1

Edgware Station	on, Bus Station	to Turnpike	Turnpike Lane Station, Bus Station to						
Lane Station, E	Bus Station		Edgware Static	n, Bus Station					
First departure	no later than C)530.	First departure	no later than 0	525.				
0525 - 0615	Every 15 mini	utes	0520 - 0540	Every 15 min	utes				
0616 - 0020	Every 12 mini	utes	0541 - 0015	Every 12 minutes					
Last departure	no earlier than	0015.	Last departure no earlier than 0010.						
Pinchpoints									
Bounds	0700 - 0900	12 minutes	Mill Hill	0705 - 0905	12 minutes				
Green	1505 - 1640 12 minutes		Broadway	1525 - 1650	12 minutes				
Station			Station						

North Finchley	, Tally Ho Corn	er, High	Turnpike Lane Station, Bus Station to				
Road to Turnpi	ke Lane Statio	n, Bus	North Finchley, Bus station				
Station			-				
First departure	no later than C	0615.	First departure no later than 0630.				
0610 - 1935	Every 12 minu	utes	0625 - 1930	Every 12 minutes			
Last departure	no earlier than	1930.	Last departure no earlier than 1925.				
Pinchpoints							
Bounds	0705 - 0905 12 minutes		New	0710 - 0910	12 minutes		
Green	1500 - 1635	12 minutes	Southgate	1445 - 1615	12 minutes		
Station			Station				

^{*} Journeys operating between North Finchley, Tally Ho Corner, High Road/North Finchley Bus Station and Turnpike Lane Station, Bus Station should be timed to fully interwork with journeys between Edgware Station, Bus Station to Turnpike Lane Station, Bus Station in both directions (i.e. a joint frequency of every 6 minutes should be provided between Turnpike Lane Station, Bus Station and Edgware Station, Bus Station in both directions during the stated times).

3) SCHEDULE REQUIREMENTS & PINCHPOINTS - Continued

3.1) MONDAY TO FRIDAY SCHEDULE REQUIREMENTS & PINCHPOINTS

OPTION 2

Edgware Station	on, Bus Station	to Turnpike	Turnpike Lane Station, Bus Station to			
Lane Station, E	Bus Station		Edgware Station, Bus Station			
First departure	no later than 0)530.	First departure	no later than 0	525.	
0525 - 0605	Every 12 min	utes	0520 - 0550	Every 12 min	utes	
0606 - 0625	Every 10 min	utes	0551 - 0620	Every 10 min	utes	
0626 - 1950	Every 6 min	utes	0621 - 1950	Every 6 minutes		
1951 - 2020	Every 10 min	utes	1951 - 2020	Every 10 minutes		
2021 - 0020	Every 12 min	utes	2021 - 0015	Every 12 minutes		
Last departure	no earlier than	0015.	Last departure no earlier than 0010.			
Pinchpoints						
Bounds	0740 - 0930	6 minutes	Mill Hill	0720 - 0905	6 minutes	
Green	1505 - 1640	6 minutes	Broadway	1525 - 1650	6 minutes	
Station			Station			

3.2) MONDAY TO FRIDAY SCHOOLDAYS SCHEDULE REQUIREMENTS

OPTION 1 ONLY

Edgware Stati	on, Bus Station to Turnpike	Turnpike Lane Station, Bus Station to				
Lane Station,	Bus Station	Edgware Station, Bus Station				
0806 One Journey		1414	One Journey			

Mill Hill Broad	way Station, The Broadway to Turnpike Lane Station, Bus Station
1518	One Journey

M	Mill Hill East Station to Mill Hill Broadway Station, The Broadway							
14	157	One Journey						

The journeys shown in Section 3.2 are specifically designed to meet the start and finish times of Friern Barnet School, Copthall School and Dollis School in the Firern Barnet and Mill Hill areas

3) SCHEDULE REQUIREMENTS & PINCHPOINTS - Continued

3.2) SATURDAY AND GOOD FRIDAY SCHEDULE REQUIREMENTS & PINCHPOINTS

OPTION 1

Edgware Station	on, Bus Station	to Turnpike	Turnpike Lane Station, Bus Station to			
Lane Station, E	Bus Station		Edgware Station, Bus Station			
First departure	no later than C	530.	First departure	no later than 0	525.	
0525 - 0645	Every 15 mini	utes	0520 - 0640	Every 15 minutes		
0646 - 0020	Every 12 mini	utes	0641 - 0015	Every 12 minutes		
Last departure	no earlier than	0015.	Last departure no earlier than 0010.			
Pinchpoints						
Bounds	0925 - 1225	12 minutes	Mill Hill	0925 - 1100	12 minutes	
Green			Broadway			
Station			Station			

North Finchley	, Tally Ho Corn	er, High	Turnpike Lane Station, Bus Station to				
Road to Turnp	ike Lane Statio	n, Bus	North Finchley, Bus station				
Station			-				
First departure	no later than C	720.	First departure no later than 0725.				
0725 - 1830	Every 12 minu	utes	0720 - 1830	Every 12 minutes			
Last departure	no earlier than	1825.	Last departure no earlier than 1825.				
Pinchpoints							
Bounds	0930 - 1230	12 minutes	New	0900 - 1100	12 minutes		
Green			Southgate				
Station			Station				

^{*} Journeys operating between North Finchley, Tally Ho Corner, High Road/North Finchley Bus Station and Turnpike Lane Station, Bus Station should be timed to fully interwork with journeys between Edgware Station, Bus Station to Turnpike Lane Station, Bus Station in both directions (i.e. a joint frequency of every 6 minutes should be provided between Turnpike Lane Station, Bus Station and Edgware Station, Bus Station in both directions during the stated times).

3) SCHEDULE REQUIREMENTS & PINCHPOINTS - Continued

3.2) SATURDAY AND GOOD FRIDAY SCHEDULE REQUIREMENTS & PINCHPOINTS

OPTION 2

Edgware Stat	ion, Bus Statio	n to	Turnpike Lane Station, Bus Station to			
Turnpike Land	e Station, Bus	Station	Edgware Station, Bus Station			
First departur	e no later than	0530.	First departure	no later than 0	525.	
0525 - 0645	Every 15 minu	utes	0520 - 0640	Every 15 min	utes	
0646 - 0730	Every 12 minu	utes	0641 - 0740	Every 12 min	utes	
0731 - 0800	Every 10 mini	utes	0741 - 0820	Every 10 minutes		
0801 - 1800	Every 6 minu	utes	0821 - 1845	Every 6 minutes		
1801 - 1850	Every 10 mini	utes	1846 - 1925	Every 10 minutes		
1851 - 0020	Every 12 mini	utes	1926 - 0015	Every 12 minutes		
Last departure	e no earlier tha	n 0015.	Last departure no earlier than 0010.			
Pinchpoints						
Bounds	0925 - 1225	6 minutes	Mill Hill	0925 - 1100	6 minutes	
Green			Broadway			
Station			Station			

3.3) SUNDAY AND PUBLIC HOLIDAYS (EXCEPT GOOD FRIDAY AND CHRISTMAS DAY) SCHEDULE REQUIREMENTS & PINCHPOINTS

OPTION 1 & 2

Edgware Station	on, Bus Station	to Turnpike	Turnpike Lane Station, Bus Station to			
Lane Station, E	Bus Station	-	Edgware Station, Bus Station			
First departure	no later than C)530.	First departure	no later than 0	525.	
0525 - 0645	Every 15 minu	utes	0520 - 0640	Every 15 minutes		
0646 - 0020	Every 12 minu	utes	0641 - 0015	Every 12 minutes		
Last departure	no earlier than	0015.	Last departure no earlier than 0010.			
Pinchpoints						
Bounds	0920 - 1130	12 minutes	Mill Hill	0930 - 1130	12 minutes	
Green			Broadway			
Station			Station			

Tenderers must identify the cost of the Boxing Day element of this service separately.

4) OPERATIONAL CONSIDERATIONS

- 4.1) Route No. 221 can suffer from unpredictable traffic delays in the Wood Green Shopping City area.
- 4.2) There is a Substantial housing development on the old Inglis Barracks site, now renamed Milbrook Park. This is close to Mill Hill East Station and will include 2,174 dwellings, a primary school, a GP surgery and large retail and office space once complete. The final phase is planned for completion in 2020 and occupation of Phase 1 is now happening.
- 5) ROUTE RECORD, CURRENT PERFORMANCE, QSI BY TIME OF DAY, IBUS MILEAGE & QSI POINTS
- 5.1) ROUTE RECORD As per Busnet printout.
- 5.2) CURRENT PERFORMANCE As per current print out.
- 5.3) QSI BY TIME OF DAY As per current print out.
- 5.4) IBUS MILEAGE & QSI POINTS As per current print out.

LONDON BUSES - ROUTE DESCRIPTION

ROUTE 221: Edgware Station - Turnpike Lane Station

Date of Structural Change: 5 November 2016.

Date of Service Change: 5 November 2016.

Reason for Issue: {To be specified}.

STREETS TRAVERSED

<u>Towards Turnpike Lane Station:</u> Edgware Bus Station, Station Road, Hale Lane, The Broadway, Flower Lane, Bunn's Lane, Page Street, Pursley Road, Bittacy Rise, Engel Park, Bittacy Hill, Frith Lane, Lullington Garth, Argyle Road, Alexandra Grove, Ballards Lane, North Finchley High Road, Woodhouse Road, Friern Barnet Road, Station Road, Bounds Green Road, Wood Green High Road, Green Lanes.

Towards Edgware Station: Turnpike Lane Bus Station, Green Lanes, Wood Green High Road, Bounds Green Road, Station Road, Friern Barnet Road, Woodhouse Road, North Finchley High Road, Tally Ho Bus Station, Ballards Lane, Alexandra Grove, Argyle Road, Lullington Garth, Frith Lane, Bittacy Hill, Holders Hill Circus, Bittacy Hill, Mill Hill East Station Forecourt, Bittacy Hill, Engel Park, Bittacy Rise, Pursley Road, Page Street, Bunn's Lane, Flower Lane, The Broadway, Mill Hill Broadway Bus Station, The Broadway, Hale Lane, Station Road, Edgware Bus Station.

AUTHORISED STANDS, CURTAILMENT POINTS, & BLIND DESCRIPTIONS

Please note that only stands, curtailment points, & blind descriptions as detailed in this contractual document may be used.

EDGWARE STATION, BUS STATION, REAR STAND

Private offside stand for 2 buses on south side of Edgware Bus Station adjacent to north side of The Broadwalk Shopping Centre commencing 3 metres west of pedestrian crossing linking bus station concourse and the shopping centre and extending 24 metres west. Buses proceed from Edgware Bus Station direct to stand, departing to Edgware Bus Station. Set down in Edgware Bus Station, at Stop G (BP090 - Edgware Station <>, Last Stop on LOR: BP090 - Edgware Station <>) and pick up in Edgware Bus Station, at Stop E (R0791 - Edgware Bus Station).

AVAILABILITY: At any time.

OPERATING RESTRICTIONS: No more than 2 buses on Route 221 should be

scheduled to stand at any one time.

MEAL RELIEFS: No meal relief vehicles to stand at any time. FERRY VEHICLES: No ferry vehicles to park on stand at any time.

BLIND DISPLAY: Edgware.

OTHER INFORMATION: Toilet facilities available 24 hours a day.

MILL HILL BROADWAY STATION, WEST SIDE (from TURNPIKE LANE STATION)

Private stand for 3 buses on west side of Mill Hill Broadway Station Forecourt commencing 4 metres south of Bus Stop 33771 and extending 39.3 metres north.

Buses proceed from Mill Hill Broadway Bus Station direct to stand, departing via Mill Hill Broadway Bus Station to The Broadway. Set down in Mill Hill Broadway Bus Station, at Stop A (33773 - Mill Hill Broadway Station #, Last Stop on LOR: 33772 - Mill Hill Broadway Station #) and pick up in The Broadway, at Stop F (15636 - Mill Hill Broadway Station #, First Stop on LOR: 15636 - Mill Hill Broadway Station #).

AVAILABILITY: At any time.

OPERATING RESTRICTIONS: Unscheduled curtailments only.

MEAL RELIEFS: No meal relief vehicles to stand at any time. FERRY VEHICLES: No ferry vehicles to park on stand at any time.

BLIND DISPLAY: Mill Hill Broadway.

MILL HILL EAST STATION

Private stand for one bus on Mill Hill East Station forecourt.

From Edgware Station.

Buses proceed from Bittacy Hill via Mill Hill East Station Forecourt to stand, departing via Mill Hill East Station Forecourt to Bittacy Hill. Set down in Bittacy Hill, at Stop B (20313 - Mill Hill East Station <>>, Last Stop on LOR: 20313 - Mill Hill East Station <>>) and pick up in Bittacy Hill (15621 - Sanders Lane, First Stop on LOR: 15621 - Sanders Lane).

From Turnpike Lane Station.

Buses proceed from Mill Hill East Station Forecourt direct to stand, departing via Mill Hill East Station Forecourt to Bittacy Hill. Set down in Mill Hill East Station Forecourt, at Stop A (25975 - Mill Hill East Station <>, Last Stop on LOR: 25975 - Mill Hill East Station <>) and pick up in Bittacy Hill, at Stop B (20313 - Mill Hill East Station <>, First Stop on LOR: 20313 - Mill Hill East Station <>).

AVAILABILITY: At any time.

OPERATING RESTRICTIONS: Unscheduled curtailments only.

MEAL RELIEFS: No meal relief vehicles to stand at any time. FERRY VEHICLES: No ferry vehicles to park on stand at any time.

BLIND DISPLAY: Mill Hill East.

HOLDERS HILL CIRCUS (from Edgware Station)

Buses proceed from Bittacy Hill via Holders Hill Circus and Bittacy Hill departing to Mill Hill East Station Forecourt. Set down in Bittacy Hill, at stop B (20313 - Mill Hill East Station <>, Last Stop on LOR: 20313 - Mill Hill East Station <>) and pick up in Mill Hill East Station Forecourt, at stop A (25975 - Mill Hill East Station <>, First Stop on LOR: 25975 - Mill Hill East Station <>).

AVAILABILITY: At any time.

OPERATING RESTRICTIONS: Turning Point Only - Buses must not stand

BLIND DISPLAY: Holders Hill Circus.

NORTH FINCHLEY BUS STATION

Private offside stand for 2 buses in marked 'Stand 1' and 'Stand 2' bays on north side of North Finchley Bus Station commencing opposite front of Bus Stop 'P' area.

.

From Edgware Station.

Buses proceed from North Finchley High Road via Tally Ho Bus Station to stand, departing to Tally Ho Bus Station. Set down in North Finchley High Road, at Stop E (28900 - North Finchley Bus Station, Last Stop on LOR: 28900 - North Finchley Bus Station) and pick up in Tally Ho Bus Station, at Stop P (OC568 - North Finchley Bus Station, First Stop on LOR: OC568 - North Finchley Bus Station).

From Turnpike Lane Station.

Buses proceed from Tally Ho Bus Station direct to stand, departing via Tally Ho Bus Station to Ballards Lane. Set down in Tally Ho Bus Station, at Stop P (OC568 - North Finchley Bus Station, Last Stop on LOR: 9933 - North Finchley High Road) and pick up in Ballards Lane, at Stop K (1023 - Tally Ho Corner, First Stop on LOR: 1023 - Tally Ho Corner).

AVAILABILITY: At any time.

OPERATING RESTRICTIONS: No more than 1 bus on Route 221 should be scheduled

to stand at any one time.

MEAL RELIEFS: No meal relief vehicles to stand at any time. FERRY VEHICLES: No ferry vehicles to park on stand at any time.

BLIND DISPLAY: North Finchley.

OTHER INFORMATION: Toilet facilities available 24 hours a day.

FRIERN BARNET, TOWN HALL

From Edgware Station.

Buses proceed from Woodhouse Road departing to Woodhouse Road. Set down in Woodhouse Road, at Stop FV (9940 - Lewes Road, Last Stop on LOR: 9940 - Lewes Road) and pick up in Woodhouse Road, at Stop FP (9941 - Summers Lane, First Stop on LOR: 9941 - Summers Lane).

From Turnpike Lane Station.

Buses proceed from Woodhouse Road departing to Woodhouse Road. Set down in Woodhouse Road, at Stop FL (9945 - Colney Hatch Lane, Last Stop on LOR: 9945 - Colney Hatch Lane) and pick up in Woodhouse Road, at Stop FW (9944 - Colney Hatch Lane, First Stop on LOR: 9944 - Colney Hatch Lane).

AVAILABILITY: At any time.

OPERATING RESTRICTIONS: Turning Point Only - Buses must not stand

BLIND DISPLAY: Friern Barnet.

NEW SOUTHGATE STATION

Public stand for one bus in Friern Barnet Road, commencing at a point 5 metres west of the p/w Nos. 21/23 and extending 17 metres east.

From Edgware Station.

Buses proceed from Friern Barnet Road (Eastbound) via Betstyle Circus (Circling) and Friern Barnet Road to stand, departing to Friern Barnet Road. Set down in Friern Barnet Road (9952 - Beaconsfield Road, Last Stop on LOR: 9953 - Beaconsfield Road) and pick up in Friern Barnet Road (9952 - Beaconsfield Road).

From Turnpike Lane Station.

Buses proceed from Station Road via Friern Barnet Road (Eastbound), Betstyle Circus (Circling) and Friern Barnet Road to stand, departing via Friern Barnet Road to Station Road. Set down in Station Road, at Stop K (9954 - New Southgate Station #, Last Stop on LOR: 9954 - New Southgate Station #) and pick up in Station Road, at Stop J (9955 - New Southgate Station #).

AVAILABILITY: At any time.

OPERATING RESTRICTIONS: Unscheduled curtailments only.

MEAL RELIEFS: No meal relief vehicles to stand at any time. FERRY VEHICLES: No ferry vehicles to park on stand at any time.

BLIND DISPLAY: New Southgate.

WOOD GREEN, BULLER ROAD (from Edgware Station)

Public stand for 10 buses in two portions:

- 1 On north side of Buller Road commencing 10 metres west of junction with Redvers Road and extending 54 metres west.
- 2 On east side (offside) of Redvers Road commencing 7 metres south of Lordship Lane and extending 59 metres south.

Buses proceed from Wood Green High Road via Buller Road to stand, departing via Buller Road, Redvers Road, Moselle Avenue and Gladstone Avenue to Wood Green High Road. Set down in Wood Green High Road, at Stop D (1488 - Wood Green Station <>, Last Stop on LOR: 1488 - Wood Green Station <>) and pick up in Wood Green High Road, at Stop C (33760 - Wood Green Bus Garage, First Stop on LOR: 33760 - Wood Green Bus Garage).

AVAILABILITY: At any time.

OPERATING RESTRICTIONS: Unscheduled curtailments only

MEAL RELIEFS: No meal relief vehicles to stand at any time. FERRY VEHICLES: No ferry vehicles to park on stand at any time.

BLIND DISPLAY: Wood Green.

WOOD GREEN STATION (from Edgware Station)

Buses proceed from Wood Green High Road via Gladstone Avenue, Moselle Avenue, Redvers Road and Lordship Lane departing to Wood Green High Road. Set down in Wood Green High Road, at Stop D (1488 - Wood Green Station <>, Last Stop on LOR: 1488 - Wood Green Station <>) and pick up in Wood Green High Road, at Stop C (33760 - Wood Green Bus Garage, First Stop on LOR: 33760 - Wood Green Bus Garage).

AVAILABILITY: At any time.

OPERATING RESTRICTIONS: Turning Point Only - Buses must not stand

BLIND DISPLAY: Wood Green.

WOOD GREEN, BULLER ROAD (from Edgware Station)

Public stand for 10 buses in two portions:

- 1 On north side of Buller Road commencing 10 metres west of junction with Redvers Road and extending 54 metres west.
- 2 On east side (offside) of Redvers Road commencing 7 metres south of Lordship Lane and extending 59 metres south.

Buses proceed from Wood Green High Road via Buller Road to stand, departing via Buller Road, Redvers Road, Lordship Lane and Wood Green High Road to Bounds Green Road. Set down in Wood Green High Road, at stop D (1488 - Wood Green Station <>, Last Stop on LOR: 1488 - Wood Green Station <>) and pick up in Bounds Green Road, at stop BH (9980 - Haringey Civic Centre, First Stop on LOR: 9980 - Haringey Civic Centre).

AVAILABILITY: At any time.

OPERATING RESTRICTIONS: Unscheduled curtailments only

MEAL RELIEFS: No meal relief vehicles to stand at any time. FERRY VEHICLES: No ferry vehicles to park on stand at any time.

BLIND DISPLAY: Wood Green.

TURNPIKE LANE STATION

Private stand for 10 buses in marked bays in Turnpike Lane Bus Station on east side of Green Lanes.

Buses proceed from Green Lanes via Carlingford Road and Turnpike Lane Bus Station to stand, departing to Turnpike Lane Bus Station. Set down in Green Lanes, at Stop Y (3617 - Turnpike Lane Station <>), Last Stop on LOR: 3617 - Turnpike Lane Station <>) and pick up in Turnpike Lane Bus Station, at Stop S (33694 - Turnpike Lane Bus Station, First Stop on LOR: 33694 - Turnpike Lane Bus Station).

AVAILABILITY: At any time.

OPERATING RESTRICTIONS: No more than 2 buses on Route 221 should be

scheduled to stand at any one time.

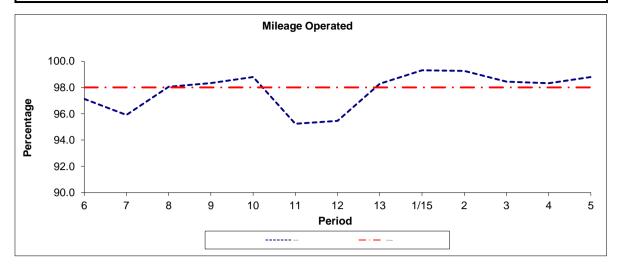
MEAL RELIEFS: No meal relief vehicles to stand at any time. FERRY VEHICLES: No ferry vehicles to park on stand at any time.

BLIND DISPLAY: Turnpike Lane Station.

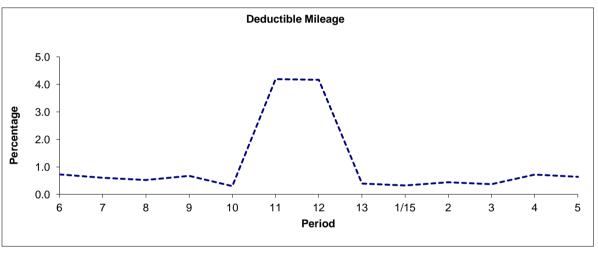
OTHER INFORMATION: London Buses toilet facilities available 24 hours a day.

PART B - PERFORMANCE STATISTICS

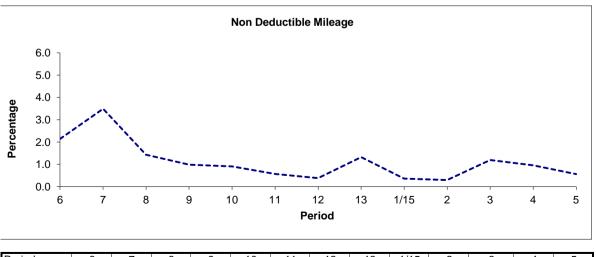
Route 221



Period	6	7	8	9	10	11	12	13	1/15	2	3	4	5
2014/2015	97.13	95.91	98.05	98.33	98.79	95.24	95.45	98.28	99.31	99.26	98.44	98.32	98.80
Min Standard	98.00	98.00	98.00	98.00	98.00	98.00	98.00	98.00	98.00	98.00	98.00	98.00	98.00



Period	6	7	8	9	10	11	12	13	1/15	2	3	4	5
2014/2015	0.73	0.60	0.52	0.68	0.30	4.19	4.16	0.40	0.32	0.44	0.37	0.72	0.64

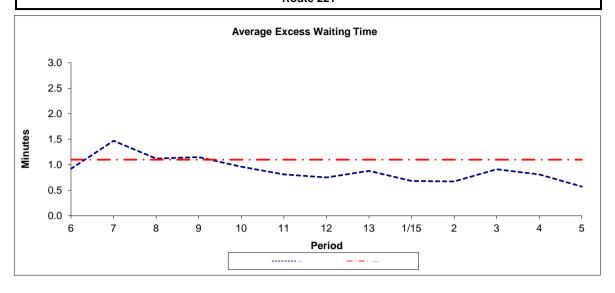


Period	6	7	8	9	10	11	12	13	1/15	2	3	4	5
2014/2015	2.14	3.49	1.43	0.99	0.91	0.57	0.38	1.32	0.36	0.29	1.19	0.96	0.56

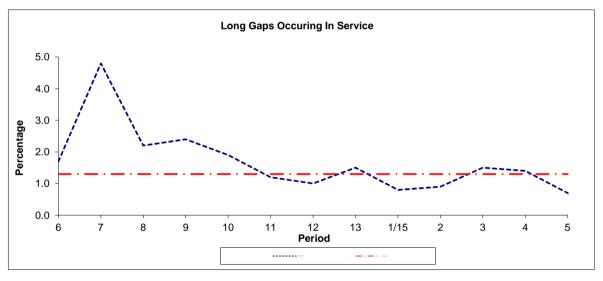
Note: Mileage is based on 4 weeks data
Deductible Mileage was adversely affected by industrial action in periods 11 and 12 14/15.



Route 221



Period	6	7	8	9	10	11	12	13	1/15	2	3	4	5
2014-2015	0.92	1.47	1.12	1.15	0.96	0.81	0.75	0.88	0.68	0.67	0.91	0.81	0.57
Min Standard	1.10	1.10	1.10	1.10	1.10	1.10	1.10	1.10	1.10	1.10	1.10	1.10	1.10



Period	6	7	8	9	10	11	12	13	1/15	2	3	4	5
2014-2015	1.7	4.8	2.2	2.4	1.9	1.2	1.0	1.5	0.8	0.9	1.5	1.4	0.7
Benchmark	1.3	1.3	1.3	1.3	1.3	1.3	1.3	1.3	1.3	1.3	1.3	1.3	1.3

Note: Reliability is actual performance under full iBus (4 weeks data).

Minimum Standards and Benchmarks are those applicable under the new contract.

ROUTE 221 - FULL IBUS RESULTS BY TIME OF DAY QUARTER 2 14/15 TO QUARTER 1 15/16 (21/06/14 - 26/0615)

MONDAY - FRIDAY

Time Range	Expected Buses	Observed Buses	Observed Buses (%)	SWT (mins)	EWT (mins)	AWT (mins)	Probability of Waiting < 10 mins (%)		Probability of Waiting 20-30 mins (%)	Probability of Waiting > 30 mins (%)	Long Gaps (%)	Maximum Gap (mins)
05:00 - 07:00	36,939.	36,436.	98.6	5.78	0.44	6.22	86.5	13.0	0.5	0.0	0.5	65
07:00 - 10:00	109,042.	105,300.	96.6	4.05	0.88	4.93	88.6	10.8	0.6	0.1	1.7	52
10:00 - 13:00	101,343.	98,528.	97.2	4.25	0.86	5.10	87.7	11.8	0.4	0.1	1.5	62
13:00 - 16:00	107,088.	102,531.	95.7	4.11	1.20	5.30	85.7	13.3	0.9	0.1	3.0	49
16:00 - 19:00	102,338.	99,819.	97.5	4.23	1.31	5.54	84.9	14.1	0.9	0.1	3.0	59
19:00 - 22:00	83,749.	83,266.	99.4	5.08	0.76	5.84	82.2	17.0	0.7	0.1	1.4	63
22:00 - 24:00	47,815.	47,812.	100.0	5.93	0.48	6.42	79.5	20.0	0.4	0.0	0.2	51
All Locations Summary	588,314.	573,692.	97.5	4.39	1.00	5.39	85.8	13.4	0.7	0.1	2.1	65

SATURDAY

Time Range	Expected Buses	Observed Buses	Observed Buses (%)	SWT (mins)	EWT (mins)	AWT (mins)	Probability of Waiting < 10 mins (%)		Probability of Waiting 20-30 mins (%)		Long Gaps (%)	Maximum Gap (mins)
05:00 - 07:00	5,937.	5,697.	96.0	7.35	0.36	7.71	72.3	26.5	1.1	0.1	0.5	35
07:00 - 10:00	22,021.	21,958.	99.7	4.30	0.67	4.97	89.4	10.1	0.4	0.0	0.7	43
10:00 - 13:00	22,809.	21,679.	95.0	4.18	0.99	5.17	86.7	12.4	0.8	0.1	2.2	45
13:00 - 16:00	22,350.	21,422.	95.8	4.23	1.36	5.59	84.0	14.5	1.3	0.2	3.5	50
16:00 - 19:00	22,286.	21,542.	96.7	4.25	0.98	5.23	86.7	12.4	0.8	0.1	2.2	51
19:00 - 22:00	16,067.	15,907.	99.0	5.85	0.97	6.82	76.1	22.1	1.5	0.3	0.9	64
22:00 - 24:00	10,557.	10,410.	98.6	5.93	0.68	6.62	77.3	21.8	0.9	0.0	0.3	63
All Locations Summary	122,027.	118,615.	97.2	4.59	1.01	5.60	84.2	14.7	1.0	0.1	2.0	64

SUNDAY AND BANK HOLIDAYS

Time Range	Expected Buses	Observed Buses	Observed Buses (%)	SWT (mins)	EWT (mins)	AWT (mins)	Probability of Waiting < 10 mins (%)			Probability of Waiting > 30 mins (%)	Long Gaps (%)	Maximum Gap (mins)
05:00 - 07:00	6,747.	6,659.	98.7	7.37	0.24	7.61	73.6	26.0	0.4	0.0	0.5	61
07:00 - 10:00	17,997.	17,772.	98.7	5.78	0.64	6.42	79.4	20.1	0.4	0.0	0.1	72
10:00 - 13:00	17,699.	17,526.	99.0	5.92	0.64	6.56	77.9	21.1	0.9	0.2	0.5	49
13:00 - 16:00	17,545.	17,336.	98.8	5.96	0.85	6.81	76.2	22.2	1.3	0.3	0.8	69
16:00 - 19:00	17,754.	17,677.	99.6	5.92	0.60	6.52	78.8	20.5	0.6	0.1	0.2	46
19:00 - 22:00	17,630.	17,575.	99.7	5.94	0.54	6.48	78.9	20.5	0.6	0.0	0.2	67
22:00 - 24:00	11,704.	11,718.	100.1	5.94	0.37	6.31	80.4	19.1	0.4	0.0	0.2	33
All Locations Summary	107,076.	106,263.	99.2	5.95	0.64	6.59	78.1	21.0	0.8	0.1	0.4	72

ALL DAYS

Time Range	Expected Buses	Observed Buses	Observed Buses (%)	SWT (mins)	EWT (mins)	AWT (mins)	Probability of Waiting < 10 mins (%)		Probability of Waiting 20-30 mins (%)		Long Gaps (%)	Maximum Gap (mins)
05:00 - 07:00	49,623.	48,792.	98.3	6.06	0.42	6.48	84.0	15.3	0.6	0.1	0.5	65
07:00 - 10:00	149,060.	145,030.	97.3	4.16	0.85	5.01	88.2	11.2	0.5	0.1	1.5	72
10:00 - 13:00	141,851.	137,733.	97.1	4.44	0.85	5.29	86.4	13.0	0.5	0.1	1.5	62
13:00 - 16:00	146,983.	141,289.	96.1	4.33	1.18	5.52	84.4	14.5	1.0	0.1	2.9	69
16:00 - 19:00	142,378.	139,038.	97.7	4.40	1.20	5.60	84.5	14.5	0.9	0.1	2.6	59
19:00 - 22:00	117,446.	116,748.	99.4	5.29	0.76	6.05	81.0	18.1	0.8	0.1	1.2	67
22:00 - 24:00	70,076.	69,940.	99.8	5.93	0.50	6.43	79.3	20.1	0.5	0.0	0.2	63
All Locations Summary	817,417.	798,570.	97.7	4.57	0.96	5.54	84.8	14.3	0.7	0.1	1.9	72

Transport for London - QSI Points and Live Mileage List

 Route
 221

 Service change
 20882

 Date
 3 November 2009

QSI Points are highlighted.

	are myrmy	OUT DIRECTION		
Timing Point Code	Stop Number	Stop Name	Metres	Miles
EWSNBS S	EWSNBS S	Edgware Station, Bus Station		
EWSNBS	R0791	Edgware Station	0	0.00
	3193	Edgware Station	311	0.19
	11772	Broadfields Avenue	505	0.31
	15643	Highview Gardens	379	0.24
EDGWHD	15641	Greencroft	398	0.25
LDOWID	15640	Ashbourne Grove	471	0.29
MILLIDON	15638	Hale Grove Gardens	302	0.19
MLHBSN	15636	Mill Hill Broadway Station	308	0.19
	20858	St Michaels Church	289	0.18
	20859	Parkmead Gardens	353	0.22
	20861	Bunns Lane Bridge	686	0.43
MLHLPS	20864	Copthall Gardens/ Page Street	330	0.21
	20865	Page Street	176	0.11
	25964	Copthall Sports Centre	367	0.23
	25967	Salcombe Gardens	369	0.23
	25968	Rushden Gardens	494	0.31
	25970	Bittacy Hill	306	0.19
	15620	Sanders Lane	408	0.25
MLHESN	20313	Mill Hill East Station	274	0.17
	33744	Abercorn Road	376	0.23
	26199	Finchley Golf Club	554	0.34
	26197	Partingdale Lane	401	0.25
	25048	Cissbury Ring (Western Arm)	553	0.34
	25044	Sussex Ring	377	0.23
	25042	Argyle Road / Avondale Avenue	372	0.23
	34202	Nether Street	153	0.10
	6117	Woodberry Grove	510	0.32
NTFYHR	1023	Tally Ho Corner	327	0.20
IVII IIIIX	28900	North Finchley Bus Station	296	0.18
	9934	•	153	0.10
	9934	North Finchley High Road Grove Road	331	0.10
	9938	Woodhouse College	242	0.15
50 t D.T. I	9940	Lewes Road	211	0.13
FBARTH	9944	Colney Hatch Lane	324	0.20
	8285	St John's Church	298	0.19
	9949	Stanford Road	335	0.21
	9951	Bellevue Road	229	0.14
	9953	Beaconsfield Road	192	0.12
NSOUSN	9955	New Southgate Station	235	0.15
	9957	Whitmore Close	181	0.11
	9961	Lower Park Road	247	0.15
	9963	Hobart Corner	166	0.10
	9965	Cline Road	413	0.26
	9969	Warwick Road	188	0.12
BDGNSN	9971	Bounds Green Station	370	0.23
	9973	Palace Road	227	0.14
	9977	Nightingale Road	498	0.31
	9979	Park Avenue	379	0.24
	9981	Haringey Civic Centre	188	0.12
WN GR	1488	Wood Green Station	277	0.17
WDGNHR	BP960	Wood Green Shopping City	255	0.17
**DOININ		,		0.16
	9985	Brampton Park Road	359	
TLONDO	70351	Coleraine Road	227	0.14
TLONBS	3617	Turnpike Lane Station	229	0.14
TLSNBS S	TLSNBS S	TURNPIKE LANE STATION STAND	0	0.00

TOTAL ROUTE MILEAGE - OUT DIRECTION	17399	10.81
TOTAL ROOTE WILLIAGE - OUT DIRECTION	metres	miles

TRANCHE 540

		BACK DIRECTION		
Timing Point	Stop	BACK DIRECTION		
Code	Number	Stop Name	Metres	Miles
TLSNBS S	TLSNBS S	TURNPIKE LANE STATION STAND		
TLSNBS	33694	Turnpike Lane Bus Station	0	0.00
	9984	Brampton Park Road	414	0.26
	9982	Wood Green Shopping City	282	0.18
WDGNHR	BP1794	Wood Green Station	328	0.20
WN GR	33760	Wood Green Bus Garage	126	0.08
	9980	Haringey Civic Centre	231	0.14
	10852	Park Avenue	323	0.20
	9976	Nightingale Road	307	0.19
	9972	Palace Road	387	0.24
BDGNSN	9970	Bounds Green Station	295	0.18
	9968	Warwick Road	202	0.13
	9964	Cline Road	434	0.27
	9962	Hobart Corner	341	0.21
	9960	Lower Park Road	200	0.12
Nogree	9956	Whitmore Close	239	0.15
NSOUSN	9954	New Southgate Station	168	0.10
	9952	Beaconsfield Road	295	0.18
	9950	Bellevue Road	199	0.12
	9947	St John's Church	376	0.23
FBARTH	BP3077	Friern Barnet Town Hall	242	0.15
	9945	Colney Hatch Lane	114	0.07
	9941	Summers Lane	281	0.17
	9939	Crescent Way	193	0.12
	9937	Woodhouse College	176	0.11
	9935	North Finchley	342	0.21
NTFYBS	9933 OC568	North Finchley High Road North Finchley Bus Station	173 191	0.11
NIFIBS	34201	Thyra Grove	434	0.12
	34201	Nether Street	371	0.27
	25043	Argyle Road / Avondale Avenue	91	0.25
	25045	Sussex Ring	318	0.20
	25045	Singleton Scarp	221	0.14
	26196	Cissbury Ring (Western Arm)	310	0.19
	26198	Partingdale Lane	448	0.18
	26200	Finchley Golf Club	492	0.31
	26202	Frith Lane	910	0.57
MLHESN	25975	Mill Hill East Station	383	0.24
	15621	Sanders Lane	207	0.13
	25971	Bittacy Hill	493	0.31
	25969	Rushden Gardens	289	0.18
	37255	Bittacy Rise	256	0.16
	25966	Salcombe Gardens	284	0.18
	25965	Copthall Sports Centre	347	0.22
	20866	Page Street	330	0.21
MLHLPS	20863	Copthall Gardens / Page Street	240	0.15
	20862	Bunns Lane Bridge	285	0.18
	20860	Parkmead Gardens	622	0.39
	20857	Flower Lane / Sacred Heart Church	497	0.31
MLHBSN	33772	Mill Hill Broadway Station	395	0.25
	27455	Beech Walk	372	0.23
	15639	Downhurst Avenue	220	0.14
EDGWHD	15642	Greencroft	425	0.26
	15644	Farm Road	395	0.25
	11773	Broadfields Avenue	517	0.32
	BP1616	The Drive	197	0.12
EWSNBS	BP090	Edgware Station	379	0.24
EWSNBS S	EWSNBS S	Edgware Station, Bus Station	0	0.00

TOTAL ROUTE MILEAGE - BACK DIRECTION

17587

10.93