7. Service Specification

Route: 259 Contract Reference: QC55301

This Service Specification forms section 7 of the ITT and should be read in conjunction with the ITT document, Version 1 dated 29 September 2011.

You are formally invited to tender for the provision of the bus service detailed below and in accordance with this Service Specification. Tenderers must ensure that a Compliant Tender is submitted and this will only be considered for evaluation if all parts of the Tender documents, as set out in section 11, have been received by the Corporation by the Date of Tender. The Tender must be fully completed in the required format, in accordance with the Instructions to Tenderers. A Compliant Tender must comply fully with the requirements of the Framework Agreement; adhere to the requirements of the Service Specification; and reflect the price of operating the Services with new vehicles.

Route Number	259
Terminus Points	Edmonton Green, Bus Station, Stop G/Stop F and
	King's Cross, King's Cross Road/King's Cross
	Station, Grays Inn Road.
Contract Basis	Incentivised
Commencement Date	25 th March 2017
Vehicle Type	87 capacity, dual door, double deck
Current Maximum Approved	10.6 metres long and 2.55 metres wide
Dimensions	
New Vehicles Mandatory	Yes
Hybrid Price Required	Yes
Sponsored Route	No
Advertising Rights	Operator
Minimum Performance Standard	Average Excess Wait Time - No more than 1.30
	minutes
Extension Threshold	Average Excess Wait Time Threshold - 1.20 minutes
Minimum Operated Mileage	No less than 98.00%
Standard	

The Date of Tender for this ITT is: No later than 12 Noon on Monday 4th April 2016.

Tenderers should refer to section 3 of Part A for the Service Specification Explanatory Notes and Appendix B of section 5 for the Example Service Specification of the ITT document.

SERVICE SPECIFICATION

- 1) SERVICE SPEC ROUTE SPECIFICATION INFORMATION
- 2) NOTES
- 3) SCHEDULE REQUIREMENTS & PINCHPOINTS
- 4) OPERATIONAL CONSIDERATIONS
- 5) ROUTE RECORD, CURRENT PERFORMANCE, QSI BY TIME OF DAY, IBUS MILEAGE & QSI POINTS

2) NOTES

Proposed Changes:

At this time, no changes are proposed to the existing service for introduction prior to the commencement of the new Route Agreement for Route No. 259.

Tenderers should note that there are no changes proposed as part of this Service Specification for Route No. 259.

Tenderers are also encouraged to offer two axle vehicles with a longer wheelbase and increased capacity, subject to route constraints. Tenders offering such vehicles will be welcomed and carefully considered by the Corporation. Triaxle vehicles are not being considered by the Corporation at this time.

Operators should provide the following prices:

- 1. Annual diesel price based on minimum 5 year contract.
- 2. Annual hybrid price based on minimum 5 year contract.
- 3. Annual hybrid price with upfront payment of capital difference between diesel and hybrid for 5 year contract.

3) SCHEDULE REQUIREMENTS & PINCHPOINTS

3.1) MONDAY TO FRIDAY SCHEDULE REQUIREMENTS & PINCHPOINTS

Edmonton Gre	en, Bus Station	n, Stop G to	King's Cross St	tation, Grays Ir	n Road to		
King's Cross, k	King's Cross Ro	oad	Edmonton Gree	en, Bus Station	, Stop F		
First departure	no later than ()415.	First departure	no later than 0	455.		
0410 - 0530	Every 15 min	utes	0450 - 0555	Every 15 min	utes		
0531 - 0630	Every 10 min	utes	0556 - 0705	Every 10 minutes			
0631 - 0700	Every 7-8 m	inutes	0706 - 1730	Every 7-8 m			
	(8 buses per l	hour)		(8 buses per l	hour)		
0701 - 0900	Every 7 min	utes	1731 - 1830	Every 6-7 m	inutes		
				(9 buses per l	hour)		
0901 - 1900	Every 7-8 m	inutes	1831 - 1930	Every 7-8 m	inutes		
	(8 buses per l	hour)		(8 buses per l	hour)		
1901 - 1930	Every 8 min	utes	1931 - 2000	Every 8 min	utes		
1931 - 2355	Every 10 min	utes	2001 - 0035	Every 10 min	utes		
Last departure	no earlier than	2350.	Last departure	no earlier than	0030.		
Pinchpoints							
Finsbury	0710 - 0740	8 minutes	Tottenham,	0745 - 0915	8 minutes		
Park Station,	0741 - 0940	7 minutes	Swan	1500 - 1630	8 minutes		
Seven	1500 - 1630	8 minutes		1815 - 1915	7 minutes		
Sisters Road							

3.2) SATURDAY AND GOOD FRIDAY SCHEDULE REQUIREMENTS & PINCHPOINTS

Edmonton Gre	en, Bus Station	n, Stop G to	King's Cross St					
King's Cross, k	King's Cross Ro	oad	Edmonton Gree	en, Bus Station	, Stop F			
First departure	no later than 0)415.	First departure	no later than 0	455.			
0410 - 0530	Every 15 minu	utes	0450 - 0555	Every 15 minutes				
0531 - 0800	Every 12 min	utes	0556 - 0845	Every 12 min	utes			
0801 - 0900	Every 10 mini	utes	0846 - 0925	Every 10 min	utes			
0901 - 1830	Every 7-8 m	inutes	0926 - 1900	Every 7-8 m	inutes			
	(8 buses per l	hour)		(8 buses per l	hour)			
1831 - 1900	Every 8 minu	utes	1901 - 1930	11 - 1930 Every 8 minutes				
1901 - 2355	Every 10 mini	utes	1931 - 0035	Every 10 min	utes			
Last departure	no earlier than	2350.	Last departure	no earlier than	0030.			
Pinchpoints								
Finsbury	0930 - 1130	8 minutes	Tottenham,	0915 - 0955	10 minutes			
Park Station,			Swan	0956 - 1120	8 minutes			
Seven								
Sisters Road								

3) SCHEDULE REQUIREMENTS & PINCHPOINTS - Continued

3.3) SUNDAY AND PUBLIC HOLIDAYS (EXCEPT GOOD FRIDAY AND CHRISTMAS DAY) SCHEDULE REQUIREMENTS & PINCHPOINTS

Edmonton Gre	en, Bus Statior	n, Stop G to	King's Cross S	tation, Grays In	n Road to			
King's Cross, k	King's Cross Ro	oad	Edmonton Gree	en, Bus Station	, Stop F			
First departure	no later than 0)415.	First departure	no later than 0	455.			
0410 - 0730	Every 15 mini	utes	0450 - 0755	Every 15 mini	utes			
0731 - 0905	Every 12 mini	utes	0756 - 0930	Every 12 mini	utes			
0906 - 2355	Every 10 mini	utes	0931 - 0035 Every 10 minutes					
Last departure	no earlier than	2350.	Last departure no earlier than 0030.					
Pinchpoints								
Finsbury	1030 - 1150	10 minutes	Tottenham,	1020 - 1140	10 minutes			
Park Station,			Swan					
Seven								
Sisters Road								

Tenderers must identify the cost of the Boxing Day element of this service separately.

4) OPERATIONAL CONSIDERATIONS

- 4.1) Route No. 259 should interwork with Route No. 279 between Edmonton Green, Bus Station and Manor House Station during all evenings and Sundays.
- 4.2) Route No. 259 should interwork with Route No. N279 between Edmonton Green, Bus Station and Finsbury Park Station to form a seamless 24 hour service.
- 4.3) Route No. 259 suffers from major disruption in the Edmonton and Tottenham areas during home matches of Tottenham Hotspur Football Club.
- 4.4) Route No. 259 also suffers from major disruption in the Finsbury Park and Holloway areas during home matches of Arsenal Football Club.
- 4.5) Two continuous largely segregated cycle routes through central London are proposed. The East-West Cycle Superhighway between Tower Hill and Acton and the North-South Cycle Superhighway between Elephant & Castle and Farringdon station. North of Farringdon station, the North-South route is planned to connect to a new Quietway back-street cycle route to King's Cross. This would provide cyclists with a route through central London on low-traffic streets.
- 4.6) As part of TfL's Road Modernisation Plan works are taking place at a number of locations in Inner and Central London that may lead to additional journey times. Route No. 259 may be affected by works in the King's Cross area.
- 5) ROUTE RECORD, CURRENT PERFORMANCE, QSI BY TIME OF DAY, IBUS MILEAGE & QSI POINTS
- 5.1) ROUTE RECORD
 As per Busnet printout.
- 5.2) CURRENT PERFORMANCE As per current print out.
- 5.3) QSI BY TIME OF DAY As per current print out.
- 5.4) IBUS MILEAGE & QSI POINTS As per current print out.

Printed On: 16 February 2016 11:12:03

LONDON BUSES - ROUTE DESCRIPTION

ROUTE 259: Edmonton Green Bus Station - King'S Cross Station

Date of Structural Change: 25 March 2017.

Date of Service Change: 25 March 2017.

Reason for Issue: New Tender.

STREETS TRAVERSED

<u>Towards King's Cross Station:</u> The Green, The Broadway, Fore Street, Tottenham High Road, Seven Sisters Road, Isledon Road, Tollington Road, Camden Road, Caledonian Road, Pentonville Road, King's Cross Road.

<u>Towards Edmonton Green Bus Station:</u> Gray's Inn Road, York Way, Wharfdale Road, Caledonian Road, Hillmarton Road, Parkhurst Road, Seven Sisters Road, Tottenham High Road, Fore Street, The Broadway, The Green, Edmonton Green Bus Station.

AUTHORISED STANDS, CURTAILMENT POINTS, & BLIND DESCRIPTIONS

Please note that only stands, curtailment points, & blind descriptions as detailed in this contractual document may be used.

EDMONTON GREEN BUS STATION, STAND F

Private stand for 2 buses at Stop F on north side of Edmonton Green Bus Station on south side of Hertford Road.

Buses proceed from Edmonton Green Bus Station direct to stand, departing via Edmonton Green Bus Station to The Green. Set down in Edmonton Green Bus Station, at Stop F (BP4956 - Edmonton Green Bus Station, Last Stop on LOR: BP4956 - Edmonton Green Bus Station) and pick up in The Green, at Stop G (BP4957 - Edmonton Green Bus Station, First Stop on LOR: BP4957 - Edmonton Green Bus Station).

AVAILABILITY: At any time.

OPERATING RESTRICTIONS: No more than 2 buses on Route 259 should be

scheduled to stand at any one time.

MEAL RELIEFS: No meal relief vehicles to stand at any time. FERRY VEHICLES: No ferry vehicles to park on stand at any time.

BLIND DISPLAY: Edmonton Green.

OTHER INFORMATION: Toilet facilities available in bus station 24 hours a day.

TOTTENHAM, SNELLS PARK

Public stand on west side of Tottenham High Road at the junction with Langhedge Lane. The stand is a 2 bus stand.

From Edmonton Green Bus Station.

Buses proceed from Fore Street via Langhedge Lane (Clockwise Round Island Junction Of) to stand, departing via Langhedge Lane to Fore Street. Set down in Fore Street, L (12323 - Nutfield Close, Last Stop on LOR: 12323 - Nutfield Close) and pick up in Fore Street, W (12318 - Nutfield Close, First Stop on LOR: 12318 - Nutfield Close).

From King's Cross Station.

Buses proceed from Tottenham High Road via Langhedge Lane to stand, departing via Langhedge Lane and Fore Street to Tottenham High Road. Set down in Tottenham High Road, at Stop C (12322 - Brantwood Road, Last Stop on LOR: 12322 - Brantwood Road) and pick up in Tottenham High Road, at Stop D (29955 - White Hart Lane Station #, First Stop on LOR: 29955 - White Hart Lane Station #).

AVAILABILITY: At any time.

OPERATING RESTRICTIONS: Unscheduled curtailments only.

MEAL RELIEFS: No meal relief vehicles to stand at any time. FERRY VEHICLES: No ferry vehicles to park on stand at any time.

BLIND DISPLAY: Snells Park, Sainsbury's.

TOTTENHAM, TOWN HALL APPROACH ROAD

Public stand for 1 bus on east side of Town Hall Approach Road commencing 26 metres north of lamp standard No. TA7A and extending 24 metres north buses from Edmonton can turn right into Philip Lane from the High Road

.

From Edmonton Green Bus Station.

Buses proceed from Tottenham High Road via Tottenham Green South Side, Tottenham Green East, Tottenham High Road, Philip Lane and Town Hall Approach Road to stand, departing via Town Hall Approach Road to Tottenham High Road. Set down in Tottenham High Road, at Stop N (10944 - Tottenham Town Hall, Last Stop on LOR: 10944 - Tottenham Town Hall) and pick up in Tottenham High Road, at Stop M (1043 - Tottenham Town Hall).

From King's Cross Station.

Buses proceed from Tottenham High Road via Philip Lane and Town Hall Approach Road to stand, departing via Town Hall Approach Road to Tottenham High Road. Set down in Tottenham High Road, at Stop M (1043 - Tottenham Town Hall, Last Stop on LOR: 1043 - Tottenham Town Hall) and pick up in Tottenham High Road, at Stop G (670 - College Of North East London, First Stop on LOR: 670 - College Of North East London).

AVAILABILITY: At any time.

OPERATING RESTRICTIONS: Unscheduled curtailments only.

MEAL RELIEFS: No meal relief vehicles to stand at any time. FERRY VEHICLES: No ferry vehicles to park on stand at any time.

BLIND DISPLAY: Tottenham, Town Hall.

MANOR HOUSE STATION, SEVEN SISTERS ROAD, SOUTH SIDE (from Edmonton Green Bus Station)

Public stand for up to 3 buses on south side of Seven Sisters Road outside St. Olave's Parish Church Hall commencing 17 metres east of lamp standard No. 059 and extending 30 metres east.

Buses proceed from Seven Sisters Road direct to stand, departing via Seven Sisters Road and U-Turn Through Central Reservation to Seven Sisters Road. Set down in Seven Sisters Road, at Alighting Point (6648 - Manor House Station <>, Last Stop on LOR: 6650 - Woodberry Grove) and pick up in Seven Sisters Road, at Stop F (20413 - Manor House Station <>, First Stop on LOR: 20413 - Manor House Station <>).

AVAILABILITY: At any time.

OPERATING RESTRICTIONS: Unscheduled curtailments only.

MEAL RELIEFS: No meal relief vehicles to stand at any time. FERRY VEHICLES: No ferry vehicles to park on stand at any time.

BLIND DISPLAY: Manor House.

FINSBURY PARK, COLERIDGE ROAD (from Edmonton Green Bus Station)

Public offside stand for 3 buses on east side of Coleridge Road commencing 6.5 metres north of lamp standard No. 516 and extending 39.5 metres south.

Buses proceed from Isledon Road via Coleridge Road to stand, departing via Coleridge Road to Seven Sisters Road. Set down in Isledon Road, at Stop T (3513 - Isledon Road, Last Stop on LOR: 3513 - Isledon Road) and pick up in Seven Sisters Road, at Stop X (34055 - Fonthill Road, First Stop on LOR: 34055 - Fonthill Road).

AVAILABILITY: At any time.

OPERATING RESTRICTIONS: Unscheduled curtailments only.

MEAL RELIEFS: No meal relief vehicles to stand at any time. FERRY VEHICLES: No ferry vehicles to park on stand at any time.

BLIND DISPLAY: Finsbury Park Station.

HOLLOWAY, CAMDEN ROAD (from Edmonton Green Bus Station)

Public stand for six buses on south side of Camden Road commencing 14 metres east of 29 Staveley Close extending 65 metres east.

Buses proceed from Tollington Road via Camden Road to stand, departing via Camden Road to Parkhurst Road. Set down in Tollington Road, at Stop R (33322 - Holloway Road, Last Stop on LOR: 33322 - Holloway Road) and pick up in Parkhurst Road, L (1289 - Chambers Road, First Stop on LOR: 1289 - Chambers Road).

AVAILABILITY: At any time.

OPERATING RESTRICTIONS: Unscheduled curtailments only.

MEAL RELIEFS: No meal relief vehicles to stand at any time. FERRY VEHICLES: No ferry vehicles to park on stand at any time.

BLIND DISPLAY: Holloway, Nags Head.

KING'S CROSS, SWINTON STREET

Public stand for two buses on the north side of Swinton Street commencing outside the Audiology Centre and extending 25 metres east.

Buses proceed from King's Cross Road via Swinton Street to stand, departing via Swinton Street to Gray's Inn Road. Set down in King's Cross Road, at Stop L (29899 - King's Cross Road / Pentonville Road, Last Stop on LOR: 29899 - King's Cross Road / Pentonville Road) and pick up in Gray's Inn Road, at Stop N (12332 - Swinton Street, First Stop on LOR: 12332 - Swinton Street).

AVAILABILITY: At any time.

OPERATING RESTRICTIONS: No more than 2 buses on Route 259 should be

scheduled to stand at any one time.

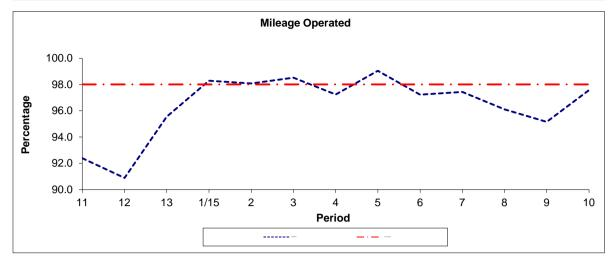
MEAL RELIEFS: No meal relief vehicles to stand at any time. FERRY VEHICLES: No ferry vehicles to park on stand at any time.

BLIND DISPLAY: King's Cross.

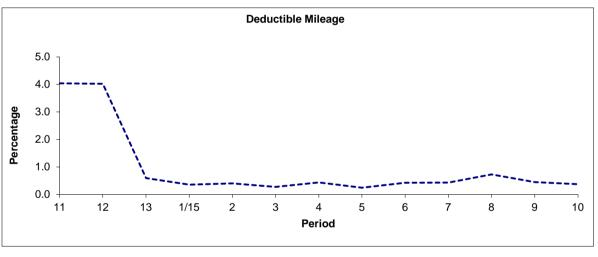
OTHER INFORMATION: No toilet facilities available.

PART B - PERFORMANCE STATISTICS

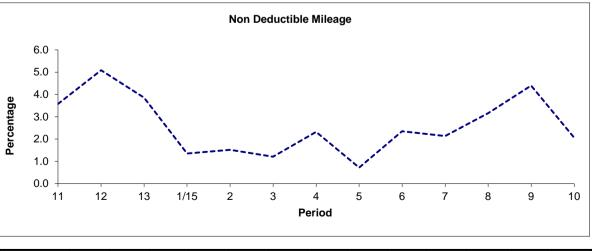
Route 259



Period	11	12	13	1/15	2	3	4	5	6	7	8	9	10
2014/2015	92.38	90.89	95.54	98.29	98.08	98.52	97.24	99.04	97.23	97.43	96.11	95.15	97.57
Min Standard	98.00	98.00	98.00	98.00	98.00	98.00	98.00	98.00	98.00	98.00	98.00	98.00	98.00



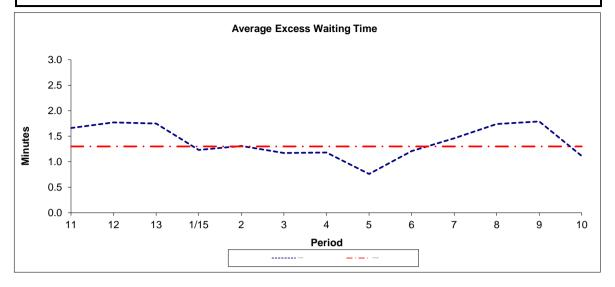
Period	11	12	13	1/15	2	3	4	5	6	7	8	9	10
2014/2015	4.04	4.03	0.60	0.36	0.40	0.28	0.44	0.24	0.42	0.43	0.73	0.45	0.37



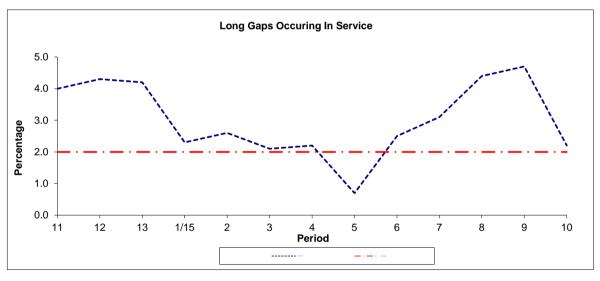
Period	11	12	13	1/15	2	3	4	5	6	7	8	9	10
2014/2015	3.58	5.08	3.86	1.35	1.52	1.21	2.32	0.72	2.35	2.14	3.16	4.40	2.06



Route 259



Period	11	12	13	1/15	2	3	4	5	6	7	8	9	10
2014-2015	1.66	1.77	1.75	1.23	1.31	1.17	1.18	0.76	1.21	1.46	1.74	1.79	1.11
Min Standard	1.30	1.30	1.30	1.30	1.30	1.30	1.30	1.30	1.30	1.30	1.30	1.30	1.30



Period	11	12	13	1/15	2	3	4	5	6	7	8	9	10
2014-2015	4.0	4.3	4.2	2.3	2.6	2.1	2.2	0.7	2.5	3.1	4.4	4.7	2.2
Benchmark	2.0	2.0	2.0	2.0	2.0	2.0	2.0	2.0	2.0	2.0	2.0	2.0	2.0

Note: Reliability is actual performance under full iBus (4 weeks data).

Minimum Standards and Benchmarks are those applicable under the new contract.

ROUTE 259 - FULL IBUS RESULTS BY TIME OF DAY QUARTER 4 14/15 TO QUARTER 3 15/16 (03/01/15 - 08/01/16)

MONDAY - FRIDAY

Time Range	Expected Buses	Observed Buses	Observed Buses (%)	SWT (mins)	EWT (mins)	AWT (mins)	Probability of Waiting < 10 mins (%)			Probability of Waiting > 30 mins (%)	Long Gaps (%)	Maximum Gap (mins)
05:00 - 07:00	39,479.	38,332.	97.1	5.89	0.66	6.55	80.3	19.0	0.7	0.0	0.2	46
07:00 - 10:00	97,560.	94,263.	96.6	3.75	1.17	4.92	89.6	9.8	0.5	0.1	2.3	54
10:00 - 13:00	94,542.	92,326.	97.7	3.78	1.37	5.15	87.5	11.8	0.6	0.1	2.8	45
13:00 - 16:00	96,115.	91,631.	95.3	3.75	1.67	5.42	85.2	13.5	1.1	0.1	4.2	55
16:00 - 19:00	96,672.	93,262.	96.5	3.69	1.71	5.39	85.7	13.0	1.1	0.1	4.5	58
19:00 - 22:00	78,448.	76,835.	97.9	4.44	1.34	5.78	83.5	15.2	1.2	0.1	2.8	61
22:00 - 24:00	47,648.	46,565.	97.7	4.93	1.37	6.31	80.6	17.4	1.8	0.2	2.1	63
All Locations Summary	550,464.	533,214.	96.9	3.95	1.44	5.38	86.1	12.9	0.9	0.1	3.2	63

SATURDAY

Time Range	Expected Buses	Observed Buses	Observed Buses (%)	SWT (mins)	EWT (mins)	AWT (mins)	Probability of Waiting < 10 mins (%)		Probability of Waiting 20-30 mins (%)		Long Gaps (%)	Maximum Gap (mins)
05:00 - 07:00	7,210.	7,089.	98.3	6.75	0.56	7.31	73.3	25.5	1.1	0.0	0.1	37
07:00 - 10:00	14,234.	14,009.	98.4	5.31	0.73	6.04	83.5	15.9	0.5	0.1	0.3	42
10:00 - 13:00	20,168.	20,057.	99.4	3.72	0.94	4.66	91.5	8.3	0.2	0.0	1.3	36
13:00 - 16:00	19,662.	19,091.	97.1	3.78	1.30	5.08	88.3	10.7	0.8	0.1	3.0	49
16:00 - 19:00	19,699.	18,678.	94.8	3.70	1.41	5.11	88.6	10.0	1.0	0.4	3.5	77
19:00 - 22:00	15,841.	15,281.	96.5	4.58	1.58	6.17	80.1	17.7	1.8	0.4	3.4	67
22:00 - 24:00	9,916.	9,516.	96.0	4.93	1.89	6.82	75.9	20.9	2.6	0.5	3.4	45
All Locations Summary	106,730.	103,721.	97.2	4.17	1.23	5.41	86.3	12.5	0.9	0.2	2.4	77

SUNDAY AND BANK HOLIDAYS

Time Range	Expected Buses	Observed Buses	Observed Buses (%)	SWT (mins)	EWT (mins)	AWT (mins)	Probability of Waiting < 10 mins (%)	Probability of Waiting 10-20 mins (%)	Probability of Waiting 20-30 mins (%)		Long Gaps (%)	Maximum Gap (mins)
05:00 - 07:00	7,293.	7,199.	98.7	7.65	0.38	8.03	65.3	33.5	1.1	0.1	0.1	44
07:00 - 10:00	13,564.	13,479.	99.4	6.29	0.51	6.80	77.3	22.0	0.7	0.0	0.1	50
10:00 - 13:00	17,077.	16,861.	98.7	4.96	0.81	5.76	84.8	14.6	0.6	0.1	0.7	54
13:00 - 16:00	16,705.	15,827.	94.7	4.99	1.66	6.65	77.2	19.5	2.6	0.7	3.3	74
16:00 - 19:00	16,879.	16,267.	96.4	4.92	1.66	6.58	79.0	18.4	2.2	0.4	2.8	68
19:00 - 22:00	17,067.	16,610.	97.3	4.91	1.52	6.43	79.1	18.9	1.8	0.2	2.2	58
22:00 - 24:00	11,228.	11,260.	100.3	4.92	1.15	6.07	83.3	15.5	1.1	0.2	1.3	42
All Locations Summary	99,813.	97,503.	97.7	5.15	1.29	6.44	79.5	18.5	1.7	0.3	2.0	74

ALL DAYS

Time Range	Expected Buses	Observed Buses	Observed Buses (%)	SWT (mins)	EWT (mins)	AWT (mins)	Probability of Waiting < 10 mins (%)			Probability of Waiting > 30 mins (%)	Long Gaps (%)	Maximum Gap (mins)
05:00 - 07:00	53,982.	52,620.	97.5	6.10	0.63	6.73	78.5	20.6	0.8	0.0	0.2	46
07:00 - 10:00	125,358.	121,751.	97.1	4.01	1.10	5.10	88.5	10.9	0.5	0.1	2.1	54
10:00 - 13:00	131,787.	129,244.	98.1	3.92	1.23	5.15	87.8	11.6	0.6	0.0	2.3	54
13:00 - 16:00	132,482.	126,549.	95.5	3.90	1.62	5.52	84.7	13.8	1.2	0.2	3.9	74
16:00 - 19:00	133,250.	128,207.	96.2	3.81	1.67	5.48	85.4	13.2	1.2	0.2	4.2	77
19:00 - 22:00	111,356.	108,726.	97.6	4.51	1.40	5.91	82.5	16.0	1.3	0.2	2.8	67
22:00 - 24:00	68,792.	67,341.	97.9	4.93	1.43	6.36	80.2	17.7	1.8	0.3	2.2	63
All Locations Summary	757,007.	734,438.	97.0	4.10	1.40	5.49	85.4	13.4	1.0	0.2	3.0	77

TRANCHE 553

 Route
 259

 Service change
 32193

 Date
 12/01/2013

Reason for Issue

Mileage Update

QSI Points are highlighted

		OUT DIRECTION		
Timing Point Code	S top Number	Stop Name	Metres	Miles
EDMGBSG	BP 4957	Edmonton Green Bus Station		
	12308	Edmonton Green Police Station	392	0.24
	12312	S hrubbery Road	174	0.11
	12314	Brettenham Road	375	0.23
UPEDAC	R 0323	Angel Corner	247	0.15
	12319	Colyton Way	431	0.27
	12323	Nutfield Close	313	0.19
	29955	White Hart Lane Station	318	0.20
	12327	Tottenham Hotspur Football Club	362	0.22
	960	Tottenham S ports Centre	194	0.12
	4840	Lordship Lane	264	0.16
	BP1985	S cotland Green	240	0.15
BRGRSNT	BP5979	Dows ett Road	257	0.16
	BP5936	Tottenham Police Station	363	0.23
TOTTSW	10944	Tottenham Town Hall	443	0.28
SSISSN	670	College Of North East London	256	0.16
	4842	S tonebridge Road / Seven Sisters Station	394	0.24
	1301	Elizabeth Road	295	0.18
SSISSA	803	S t Ann's Road	246	0.15
	1299	Heysham Road	457	0.28
	34890	Vartry Road	162	0.10
	740	S even S isters R oad / Amhurst P ark	265	0.16
	6650	Woodberry Grove	317	0.20
MNHSSN	4832	Manor House Station	291	0.18
	BP 199	Portland Rise	197	0.12
	1609	Alexandra Grove	336	0.21
	377	Finsbury Park / Blackstock Road	324	0.20
FNPKSS	BP3912	Finsbury Park Station	256	0.16
	3513	Isledon Road	225	0.14
	33320	Berriman Road	333	0.21
	33321	Hornsey Road / Sobell Centre	226	0.14
	33322	Holloway Road	359	0.22
HOLLCR	970	Caledonian Road / Camden Road	188	0.12
	9845	Freegrove Road	296	0.18
	9843	Hillmarton Road	232	0.14
	9841	Caledonian Road Station	274	0.17
	9839	H M Prison Pentonville	306	0.19
CALRBS	9836	Caledonian Road and Barnsbury Station	391	0.24
	9834	S tory S treet	215	0.13
	9830	Caledonian Road / Copenhagen Street	294	0.18
	26885	Carnegie Street	171	0.11
	9826	Killick Street	243	0.15
KGSXCR	2780	King's Cross Station / Pentonville Road	330	0.21
KGSXKC	29899	King's Cross Road / Pentonville Road	250	0.16
		Total Route Mileage - Out Direction	12502	7.77

Stop Stop Stop			BACK DIRECTION		
KGSXGI 12332 Swinton Street	Timing Point	Stop	Stop Name	Motros	Miles
RESERT Seven Star York Way 309 0.19 8P 1998 Wharfdale Road / London Canal Museum 315 0.20 9827 Caledonian Road / Killick Street 275 0.17 9831 Caledonian Road / Copenhagen Street 172 0.11 9833 Story Street 286 0.18 0.18 0.18 0.19 0.19 0.19 0.19 0.19 0.19 0.19 0.11 0.1				IVIEU 63	IVIIIES
BP1998 Wharfdale Road / London Canal Museum 315 0.20 9827 Caledonian Road / Killick Street 253 0.16 9829 Carnegie Street 275 0.17 9831 Caledonian Road / Copenhagen Street 172 0.11 9833 Story Street 286 0.18 Caledonian Road / Copenhagen Street 172 0.11 9833 Story Street 286 0.18 Caledonian Road and Barnsbury Station 281 0.17 9840 H M Prison Pentonville 365 0.23 9842 Caledonian Road Station 294 0.18 33329 North Road / Hillmarton Road 198 0.12 333327 Camden Road / Hillmarton Road 198 0.12 33327 Camden Road / H M Prison Holloway 238 0.15 1289 Chambers Road 259 0.16 HOLLPR 312 Holloway / Nags Head 299 0.19 1291 Hornsey Road 212 0.13 1293 Durham Road 3432 0.27 34055 Fonthill Road 200 0.12 FNPKSS BP 4242 Finsbury Park / Blackstock Road 299 0.19 376 Finsbury Park / Blackstock Road 299 0.19 4711 Alexandra Grove 462 0.29 MNH5SN 20413 Manor House Station 462 0.29 4711 Alexandra Grove 220 0.14 4502 Vartry Road 217 0.17 14502 Vartry Road 217 0.17 1300 Heysham Road 221 0.14 5SISSA 802 St Ann's Road 221 0.15 1300 Heysham Road 221 0.16 1300 Heysham Road 221 0.17 1300 Heysham Road 232 0.21 1302 Bratill Road / Seven Sisters Station 369 0.23 1302 Bratill Road / Seven Sisters Station 369 0.23 1302 Bratill Road / Seven Sisters Station 370 0.23 12326 Tottenham Police Station 275 0.17 12326 Tottenham Hotspur Football Club 209 0.13 12324 White Hart Lane Station 159 0.10 12322 Brathwood Road 349 0.22 12318 Nuffeld Close 203 0.13 12314 White Hart Lane Station 205 0.13				309	0.19
9827 Caledonian Road / Killick Street 253 0.16 9829 Carnegie Street 275 0.17 9831 Caledonian Road / Copenhagen Street 172 0.11 9832 Story Street 286 0.18 Page 281 0.17 Page 365 0.23 Page 33329 North Road Hillmarton Road 198 0.12 Page 33329 North Road / Hillmarton Road 198 0.12 Page 33327 Camden Road / H M Prison Holloway 238 0.15 Page 238 Caledonian Road Station 294 0.18 Page 33327 Camden Road / H M Prison Holloway 238 0.15 Page 238 Chambers Road 259 0.16 Page 259 0.16 Page 259 0.16 Page 260 279 0.19 Page 270 270 270 270 270 270 270 270 Page 270 270 270 270 270 270 270 Page 270 270 270 270 270 270 270 Page 270 270 270 270 270 270 270 270 Page 270	KOJAT W				
Page			· · · · · · · · · · · · · · · · · · ·		
P831 Caledonian Road / Copenhagen Street 172 0.11 9833 Story Street 286 0.18 P3840 H M Prison Pentonville 365 0.23 9842 Caledonian Road Station 294 0.18 9842 Caledonian Road Station 294 0.18 33329 North Road / Hillmarton Road 198 0.12 33328 Freegrove Road 183 0.11 33327 Camden Road / H M Prison Holloway 238 0.15 1289 Chambers Road 259 0.16 HOLLPR 312 Holloway / Nags Head 299 0.19 315 Seven Sisters Road / Nags Head 204 0.13 1291 Homsey Road 212 0.13 1293 Durham Road 432 0.27 34055 Fontbill Road 200 0.12 FNPKSS BP4242 Finsbury Park / Blackstock Road 299 0.19 MNHS SN 20413 Manor House Station 462 0.29 MNHS SN 20413 Manor House Station 462 0.29 MNHS SN 20413 Manor House Station 462 0.29 6607 Amhurst Park 313 0.19 6607 Amhurst Park 313 0.19 SSISSA 802 St Ann's Road 271 0.17 1300 Heysham Road 221 0.14 SSISSA 802 St Ann's Road 271 0.17 1300 Heysham Road 221 0.14 SSISSN BP2074 Seven Sisters Station 369 0.23 BP3193 Elizabeth Road 369 0.23 BP3194 Seirstall Road / Seven Sisters Station 176 0.11 SSISSN BP2074 Seven Sisters Station 275 0.17 BRGRSNT 2076 Bruce Grove Station / High Road 379 0.23 10942 Tottenham Police Station 275 0.17 BRGRSNT 2076 Bruce Grove Station / High Road 349 0.22 12318 Nutfield Close 203 0.13 UPEDAC BP1198 Colyton Way 367 0.23 BP6012 Tottenham Hotspur Football Club 209 0.13 UPEDAC BP138 Colyton Way 367 0.23 BP6012 Edmonton Green Police Station 205 0.13 BP6012 Edmonton Green Police Station 205 0.13 BP4234 Edmonton Green Folice Station 205 0.13 EDMGBSF BP4956 Edmonton Green Folice Station 389 0.24					
CALRBS 7735 Caledonian Road and Barnsbury Station 281 0.17 9840 H M Prison Pentonville 365 0.23 9842 Caledonian Road Station 294 0.18 33329 North Road / Hillmarton Road 198 0.12 33328 Freegrove Road 183 0.11 33327 Camden Road / H M Prison Holloway 238 0.15 1289 Chambers Road 259 0.16 HOLLPR 312 Holloway / Nags Head 299 0.19 315 Seven Sisters Road / Nags Head 204 0.13 1291 Hornsey Road 212 0.13 1293 Durham Road 432 0.27 34055 Fonthill Road 200 0.12 FNPKSS BP4242 Finsbury Park Station 153 0.10 4711 Alexandra Grove 462 0.29 MNHS SN 20413 Manor House Station 462 0.29 MNHS SN 20413 Manor House Station			· · · · · · · · · · · · · · · · · · ·		
CALRBS 7735 Caledonian Road and Barnsbury Station 281 0.17 9840 H M Prison Pentonville 365 0.23 9842 Caledonian Road Station 294 0.18 33329 North Road / Hillmarton Road 198 0.12 33328 Freegrove Road 183 0.11 1289 Chambers Road 259 0.16 HOLLPR 312 Holloway / Nags Head 299 0.19 1291 Hornsey Road 212 0.13 1293 0.14 432 0.27 1293 Durham Road 432 0.27 34055 Fonthill Road 200 0.12 FNPKSS BP4242 Finsbury Park / Blackstock Road 290 0.19 4711 Alexandra Grove 462 0.29 MNHSSN 20413 Manor House Station 462 0.29 MNHSSN 20413 Manor House Station 462 0.29 MNHSSN 20413 Manor House Station 462 0.29 <th></th> <th></th> <th></th> <th></th> <th></th>					
9840	CALRES				
9842 Caledonian Road Station 294 0.18 33329 North Road / Hillmarton Road 198 0.12 33328 Freegrove Road 183 0.11 33327 Camden Road / H M Prison Holloway 238 0.15 1289 Chambers Road 259 0.16 HOLLPR 312 Holloway / Nags Head 299 0.19 315 Seven Sisters Road / Nags Head 204 0.13 1291 Hornsey Road 212 0.13 1293 Durham Road 432 0.27 34055 Fonthill Road 200 0.12 FNPKSS BP4242 Finsbury Park / Blackstock Road 299 0.19 MNHSSN 20413 Manor House Station 153 0.10 4711 Alexandra Grove 462 0.29 MNHSSN 20413 Manor House Station 462 0.29 6606 Woodberry Grove 220 0.14 6607 Amhurst Park 313 0.19 14502 Vartry Road 271 0.17 1300 Heysham Road 271 0.17 1300 Heysham Road 271 0.17 1300 Heysham Road 217 0.13 SSISSA 802 St Ann's Road 217 0.13 BP3193 Elizabeth Road 369 0.23 1302 Birstall Road / Seven Sisters Station 176 0.11 SSISSN BP2074 Seven Sisters Station 332 0.21 TOTTSW 1043 Philip Lane 369 0.23 10942 Tottenham Police Station 275 0.17 BRGRSNT 20776 Bruce Grove Station / High Road 373 0.23 P62 Lordship Lane 488 0.30 961 Tottenham Police Station 159 0.10 12324 White Hart Lane Station 159 0.10 12325 BP6012 12311 Shrubbery Road 12313 Angel Corner 370 0.23 BP6012 12313 Angel Corner 370 0.23 BP6012 12311 Shrubbery Road 12313 Angel Corner 370 0.23 BP6012 12313 Angel Corner 370 0.23	CALINDO		<u> </u>		
33329				294	
33328					
1289 Chambers Road 259 0.16					
1289 Chambers Road 259 0.16			· · · · · · · · · · · · · · · · · · ·		
HOLLPR 312					
315 Seven Sisters Road / Nags Head 204 0.13	HOLLPR				
1291	JOELIN				
1293					
SSISSA BP2074 Seven Sisters Station 176 0.11			· · · · · · · · · · · · · · · · · · ·		
FNPKSS BP4242 Finsbury Park Station 153 0.10					
MNHSSN 20413	ENDKSS				
MRHS S N 20413 Manor House Station 462 0.29	THIRSS		<u> </u>		
MNHSSN 20413 Manor House Station 462 0.29					
Company	MNHSSN				
Amhurst Park 313 0.19					
14502			· · · · · · · · · · · · · · · · · · ·		
1300				271	
SSISSA			'		
BP3193 Elizabeth Road 369 0.23 1302 Birstall Road / Seven Sisters Station 176 0.11 SSISSN BP2074 Seven Sisters Station 332 0.21 671 Tottenham Town Hall 108 0.07 TOTTSW 1043 Philip Lane 369 0.23 10942 Tottenham Police Station 275 0.17 BRGRSNT 20776 Bruce Grove Station / High Road 373 0.23 962 Lordship Lane 488 0.30 961 Tottenham Sports Centre 428 0.27 12326 Tottenham Hotspur Football Club 209 0.13 12324 White Hart Lane Station 159 0.10 12322 Brantwood Road 349 0.22 12318 Nutfield Close 203 0.13 UPEDAC BP1198 Colyton Way 367 0.23 BP6012 12311 Shrubbery Road 349 0.22 12311 Shrubbery Road 349 0.23 BP4234 Edmonton Green Police Station 205 0.13 EDMGBSF BP4956 Edmonton Green Bus Station 389 0.24	SSISSA		·	217	
1302 Birstall Road / Seven Sisters Station 176 0.11					
SSISSN BP2074 Seven Sisters Station 332 0.21					
Tottenham Town Hall 108 0.07	SSISSN			332	
10942 Tottenham Police Station 275 0.17		671		108	
BRGRSNT 20776 Bruce Grove Station / High Road 373 0.23 962 Lordship Lane 488 0.30 961 Tottenham Sports Centre 428 0.27 12326 Tottenham Hotspur Football Club 209 0.13 12324 White Hart Lane Station 159 0.10 12322 Brantwood Road 349 0.22 12318 Nutfield Close 203 0.13 UPEDAC BP1198 Colyton Way 367 0.23 12313 Angel Corner 370 0.23 BP6012 12311 Shrubbery Road 12307 Edmonton Green Police Station 205 0.13 BP4234 Edmonton Green Station 210 0.13 EDMGBSF BP4956 Edmonton Green Bus Station 389 0.24	TOTTSW	1043	Philip Lane	369	0.23
962 Lordship Lane 488 0.30 961 Tottenham Sports Centre 428 0.27 12326 Tottenham Hotspur Football Club 209 0.13 12324 White Hart Lane Station 159 0.10 12322 Brantwood Road 349 0.22 12318 Nutfield Close 203 0.13 UPEDAC BP1198 Colyton Way 367 0.23 12313 Angel Corner 370 0.23 BP6012		10942	Tottenham Police Station	275	0.17
961 Tottenham Sports Centre 428 0.27 12326 Tottenham Hotspur Football Club 209 0.13 12324 White Hart Lane Station 159 0.10 12322 Brantwood Road 349 0.22 12318 Nutfield Close 203 0.13 UPEDAC BP1198 Colyton Way 367 0.23 12313 Angel Corner 370 0.23 BP6012 12311 Shrubbery Road 12311 Shrubbery Road 12307 Edmonton Green Police Station 205 0.13 BP4234 Edmonton Green Station 210 0.13 EDMGBSF BP4956 Edmonton Green Bus Station 389 0.24	BRGRSNT	20776	Bruce Grove Station / High Road	373	0.23
12326		962	Lordship Lane	488	0.30
12324		961	Tottenham S ports C entre	428	0.27
12322 Brantwood Road 349 0.22		12326	Tottenham Hotspur Football Club	209	0.13
12318 Nutfield Close 203 0.13		12324	White Hart Lane Station	159	0.10
UPEDAC BP1198 Colyton Way 367 0.23 12313 Angel Corner 370 0.23 8P6012		12322	Brantwood Road	349	0.22
12313 Angel Corner 370 0.23		12318	Nutfield Close	203	0.13
B P6012 12311 Shrubbery Road 12307 Edmonton Green Police Station 205 0.13 BP 4234 Edmonton Green Station 210 0.13 EDMGBSF BP 4956 Edmonton Green Bus Station 389 0.24	UPEDAC	BP1198	Colyton Way	367	0.23
12311 Shrubbery Road 12307 Edmonton Green Police Station 205 0.13 BP 4234 Edmonton Green Station 210 0.13 EDMGBSF BP 4956 Edmonton Green Bus Station 389 0.24		12313	Angel Corner	370	0.23
12307 Edmonton Green Police Station 205 0.13 BP4234 Edmonton Green Station 210 0.13 EDMGBSF BP4956 Edmonton Green Bus Station 389 0.24		B P 6012			
BP 4234 Edmonton Green Station 210 0.13 EDMGBSF BP 4956 Edmonton Green Bus Station 389 0.24		12311	S hrubbery Road		
EDMGBSF BP4956 Edmonton Green Bus Station 389 0.24		12307	E dmonton G reen Police S tation	205	0.13
		BP4234	Edmonton Green Station	210	0.13
Total Route Mileage - Back Direction 13320 8.28	EDMGBSF	BP4956	Edmonton Green Bus Station	389	0.24
Total Route Mileage - Back Direction 13320 8.28					
			Total Route Mileage - Back Direction	13320	8.28