7. Service Specification

Route: 298 Contract Reference: QC55404

This Service Specification forms section 7 of the ITT and should be read in conjunction with the ITT document, Version 1 dated 29 September 2011.

You are formally invited to tender for the provision of the bus service detailed below and in accordance with this Service Specification. Tenderers must ensure that a Compliant Tender is submitted and this will only be considered for evaluation if all parts of the Tender documents, as set out in section 11, have been received by the Corporation by the Date of Tender. The Tender must be fully completed in the required format, in accordance with the Instructions to Tenderers. A Compliant Tender must comply fully with the requirements of the Framework Agreement; adhere to the requirements of the Service Specification; and reflect the price of operating the Services with new vehicles.

Route Number	298
Terminus Points	Arnos Grove Station and Potters Bar, Cranborne
	Road Industrial Estate/Potters Bar Station
Contract Basis	Incentivised
Commencement Date	4 th February 2017
Vehicle Type	60 capacity, dual door, single deck, minimum 10.8m
	long, subject to a satisfactory route test
Current Maximum Approved	10.2 metres long and 2.44 metres wide
Dimensions	
New Vehicles Mandatory	Yes
Hybrid Price Required	Yes
Sponsored Route	Yes
Advertising Rights	Operator
Minimum Performance Standard	Departing on Time - No less than 82.00%
Extension Threshold	Departing on Time Threshold - 85.00%
Minimum Operated Mileage	No less than 98.00%
Standard	

The Date of Tender for this ITT is: No later than 12 Noon on Monday 16th May 2016.

Tenderers should refer to section 3 of Part A for the Service Specification Explanatory Notes and Appendix B of section 5 for the Example Service Specification of the ITT document.

SERVICE SPECIFICATION

- 1) SERVICE SPEC ROUTE SPECIFICATION INFORMATION
- 2) NOTES
- 3) SCHEDULE REQUIREMENTS & PINCHPOINTS
- 4) OPERATIONAL CONSIDERATIONS
- 5) ROUTE RECORD, CURRENT PERFORMANCE, QSI BY TIME OF DAY, IBUS MILEAGE & QSI POINTS

2) NOTES

Proposed Changes:

At this time, no changes are proposed to the existing service for introduction prior to the commencement of the new Route Agreement for Route No. 298.

Tenderers should note that the following alterations (subject to consultation) are proposed as part of this Service Specification for introduction with the new Route Agreement:

 60 capacity, dual door, single deck buses of a minimum of 10.8 metres long buses will be specified, subject to a satisfactory route test.

Requirements for Registration:

The section of Route No. 298 between Potters Bar, Cranborne Road Industrial Estate and the Hertfordshire County Boundary at Cockfosters Road, past M25 roundabout will need to be registered with the Office of the Traffic Commissioner East of England 56 days before the operation commences. The registration should be sent to:

Office of the Traffic Commissioner (East of England)
Hillcrest House
386 Harehills Lane
Leeds
LS9 6NF

Copies of the registration should be sent to:

Passenger Transport Unit Hertfordshire County Council PO Box 99 County Hall Hertford SG13 8TJ

and to:

Bus and Coach Licensing Team
Strategy and Planning
TfL Surface Transport
10th Floor, Zone G4
Palestra
197 Blackfriars Road
London
SE1 8NJ
e-mail: lsp@tfl.gov.uk

The cost of this and any future variation to this registration are to be met by the Operator.

2) NOTES - Continued

Operators should provide the following prices:

- 1. Annual diesel price based on minimum 5 year contract.
- 2. Annual hybrid price based on minimum 5 year contract.
- 3. Annual hybrid price with upfront payment of capital difference between diesel and hybrid for 5 year contract.

3) SCHEDULE REQUIREMENTS & PINCHPOINTS

3.1) MONDAY TO FRIDAY SCHEDULE REQUIREMENTS & PINCHPOINTS

Arnos Grove S	tation to Potter	s Bar,	Potters Bar, Cr	anborne Indust	rial Estate /		
Cranborne Ind	ustrial Estate /	Potters Bar	Potters Bar Station to Arnos Grove Station				
Station							
First departure	no later than 0	0605.	First departure	no later than 0	600.		
0600 - 1950	Every 20 mini	utes*	0555 - 2045	Every 20 mini	utes**		
1951 - 2355	Every 30 mini	utes	2046 - 0020	Every 30 mini	utes		
Last departure	no earlier than	2350.	Last departure	no earlier than	0015.		
Pinchpoints							
Cockfosters	0715 - 0915	20 minutes	Cockfosters	0730 - 0930	20 minutes		
Station	1455 - 1635	20 minutes	Station	1505 - 1605	20 minutes		

^{*}Ex Arnos Grove Station, buses departing from 1930 and until last bus, should terminate at Potters Bar Station.

3.2) SATURDAY AND GOOD FRIDAY SCHEDULE REQUIREMENTS & PINCHPOINTS

Arnos Grove S	tation to Potter	s Bar	Potters Bar Sta	tion to Arnos G	Prove Station		
Station							
First departure	no later than 0	605.	First departure no later than 0605.				
0600 - 0805	Every 30 minu	utes	0600 - 0835	Every 30 minu	utes		
0806 - 1825	Every 20 mini	utes	0836 - 1915	Every 20 minutes			
1826 - 2355	Every 30 minu	utes	1916 - 0020	20 Every 30 minutes			
Last departure	no earlier than	2350.	Last departure no earlier than 0015.				
Pinchpoints							
Cockfosters	0920 - 1100	20 minutes	Cockfosters	0940 - 1100	20 minutes		
Station			Station				

Buses should terminate at Potters Bar Station all day on Saturdays

^{**} Towards Arnos Grove Station, buses should depart Potters Bar Station from 2025 until last bus.

3) SCHEDULE REQUIREMENTS & PINCHPOINTS - Continued

3.3) SUNDAY AND PUBLIC HOLIDAYS (EXCEPT GOOD FRIDAY AND CHRISTMAS DAY) SCHEDULE REQUIREMENTS & PINCHPOINTS

Arnos Grove S	tation to Potter	s Bar	Potters Bar Sta	tion to Arnos C	Prove Station			
Station								
First departure	no later than C	720.	First departure no later than 0755.					
0715 - 2355	Every 30 mini	utes	0750 - 0020 Every 30 minutes					
Last departure	no earlier than	2350.	Last departure no earlier than 0015.					
Pinchpoints								
Cockfosters	1010 - 1140	30 minutes	es Cockfosters 1020 - 1120 30 min					
Station			Station					

Buses should terminate at Potters Bar Station all day on Sundays.

Tenderers must identify the cost of the Boxing Day element of this service separately.

4) OPERATIONAL CONSIDERATIONS

- 4.1) Route No. 298 can suffer from unpredictable traffic delays in the Southgate Station and M25 Junction 424 areas.
- 4.2) Growth is expected around the Bounds Green, Southgate and Arnos Grove areas over the next five years, particularly with the redevelopment of the Ladderswood estate.

5) ROUTE RECORD, CURRENT PERFORMANCE, QSI BY TIME OF DAY, IBUS MILEAGE & QSI POINTS

- 5.1) ROUTE RECORD
 As per Busnet printout.
- 5.2) CURRENT PERFORMANCE As per current print out.
- 5.3) QSI BY TIME OF DAY As per current print out.
- 5.4) IBUS MILEAGE & QSI POINTS As per current print out.

LONDON BUSES - ROUTE DESCRIPTION

ROUTE 298: Arnos Grove Station - Potters Bar, Cranborne Road Industrial Estate

Date of Structural Change: 4 February 2017.

Date of Service Change: 4 February 2017.

Reason for Issue: New Tender.

STREETS TRAVERSED

<u>Towards Potters Bar, Cranborne Road Industrial Estate:</u> Bowes Road, Betstyle Circus, Waterfall Road, The Green, Southgate High Street, Station Parade, Chase Side, Cockfosters Road, Stagg Hill, M25 Junction 24 Roundabout, Southgate Road, Mutton Lane, Darkes Lane, Potters Bar Station Forecourt, Darkes Lane, Mutton Lane, Cranborne Road, Cranborne Avenue, Cranborne Road.

<u>Towards Arnos Grove Station:</u> Cranborne Road, Mutton Lane, Darkes Lane, Potters Bar Station Forecourt, Darkes Lane, Mutton Lane, Southgate Road, M25 Junction 24 Roundabout, Stagg Hill, Cockfosters Road, Chase Side, Station Parade, Southgate High Street, The Green, Waterfall Road, Betstyle Circus, Bowes Road, Arnos Grove Station Forecourt.

AUTHORISED STANDS, CURTAILMENT POINTS, & BLIND DESCRIPTIONS

Please note that only stands, curtailment points, & blind descriptions as detailed in this contractual document may be used.

ARNOS GROVE STATION

Private offside stand for 3 buses on Arnos Grove Station forecourt on north side of Bowes Road commencing 22 metres west of lamp standard No. 16 and extending 31.5 metres west.

Buses proceed from Arnos Grove Station Forecourt direct to stand, departing via Arnos Grove Station Forecourt to Bowes Road. Set down in Arnos Grove Station Forecourt, at Stop U (36805 - Arnos Grove Station <>, Last Stop on LOR: 36805 - Arnos Grove Station <>) and pick up in Bowes Road, at Stop B (BP5100 - Arnos Grove Station <>, First Stop on LOR: BP5100 - Arnos Grove Station <>).

AVAILABILITY: At any time.

OPERATING RESTRICTIONS: No more than 1 bus on Route 298 should be scheduled

to stand at any one time.

MEAL RELIEFS: No meal relief vehicles to stand at any time. FERRY VEHICLES: No ferry vehicles to park on stand at any time.

BLIND DISPLAY: Arnos Grove.

OTHER INFORMATION: LUL toilet facilities available 0600-0100 on Mondays-

Saturdays; 0700-0100 on Sundays.

SOUTHGATE STATION (from POTTERS BAR, CRANBORNE ROAD INDUSTRIAL ESTATE)

Buses proceed from Chase Side via Southgate Circus departing to Station Parade. Set down in Station Parade, at Stop F (995 - Southgate Station <>, Last Stop on LOR: 27769 - Southgate Police Station) and pick up in Station Parade, at Stop G (994 - Southgate Station <>, First Stop on LOR: 994 - Southgate Station <>).

AVAILABILITY: At any time.

OPERATING RESTRICTIONS: Turning Point Only - Buses must not stand

BLIND DISPLAY: Southgate.

COCKFOSTERS STATION (from Arnos Grove Station)

Private stand for up to 3 buses in lay-by on west side of Cockfosters Road outside Cockfosters Station.

Buses proceed from Cockfosters Road via Cockfosters Station Lay-By to stand, departing via Cockfosters Station Lay-By to Cockfosters Road. Set down in Cockfosters Station Lay-by, at Alighting Point (BP1317 - Cockfosters Station <>, Last Stop on LOR: 17764 - Freston Gardens) and pick up in Cockfosters Road, at Stop B (17763 - Cockfosters Station <>, First Stop on LOR: 17763 - Cockfosters Station <>).

AVAILABILITY: At any time.

OPERATING RESTRICTIONS: Unscheduled curtailments only.

MEAL RELIEFS: No meal relief vehicles to stand at any time. FERRY VEHICLES: No ferry vehicles to park on stand at any time.

BLIND DISPLAY: Cockfosters.

POTTERS BAR STATION, NORTH SIDE (from Arnos Grove Station)

Private stand for one bus at Stop C on north side of forecourt of Potters Bar Station, adjacent to Sainsbury's store.

Buses proceed from Potters Bar Station Forecourt direct to stand, departing to Potters Bar Station Forecourt. Set down in Potters Bar Station Forecourt, on stand at Stop C (OC35 - Potters Bar Station #, Last Stop on LOR: OC35 - Potters Bar Station #) and pick up in Potters Bar Station Forecourt, on stand at Stop C (OC35 - Potters Bar Station #, First Stop on LOR: OC35 - Potters Bar Station #).

AVAILABILITY: At any time.

OPERATING RESTRICTIONS: Unscheduled curtailments only.

MEAL RELIEFS: No meal relief vehicles to stand at any time. FERRY VEHICLES: No ferry vehicles to park on stand at any time.

BLIND DISPLAY: Potters Bar Station.

POTTERS BAR, CRANBORNE ROAD INDUSTRIAL ESTATE

Private stand for two buses in bay on east side of Cranborne Road (east arm). Buses proceed from Cranborne Road direct to stand, departing to Cranborne Road. Set down in Cranborne Road (OC30 - Cranborne Road Industrial Estate, Last Stop on LOR: OC30 - Cranborne Road Industrial Estate) and pick up in Cranborne Road (OC30 - Cranborne Road Industrial Estate, First Stop on LOR: OC30 - Cranborne Road Industrial Estate).

AVAILABILITY: At any time.

OPERATING RESTRICTIONS: No more than 1 bus on Route 298 should be scheduled

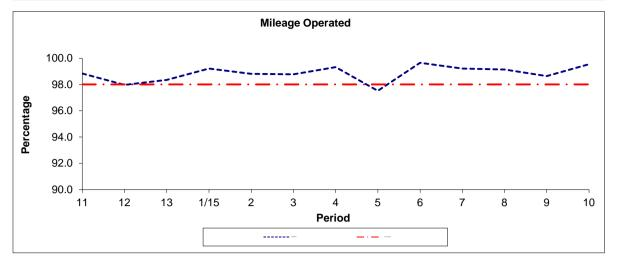
to stand at any one time.

MEAL RELIEFS: No meal relief vehicles to stand at any time. FERRY VEHICLES: No ferry vehicles to park on stand at any time.

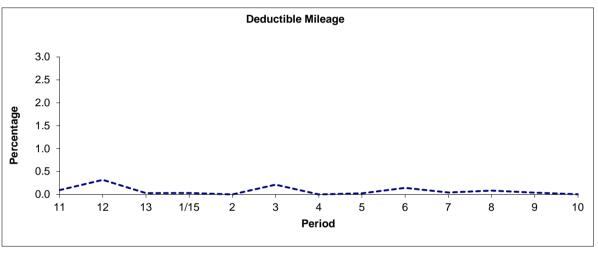
BLIND DISPLAY: Potters Bar, Cranborne Road.

OTHER INFORMATION: No toilet facilities currently available.

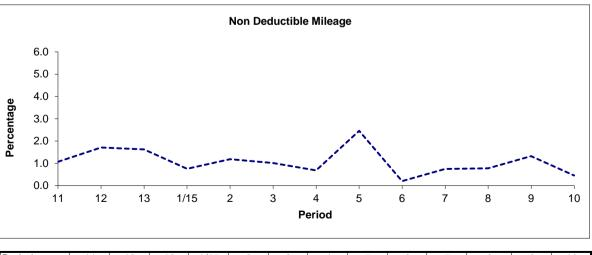
PART B - PERFORMANCE STATISTICS Route 298



Period	11	12	13	1/15	2	3	4	5	6	7	8	9	10
2014/2015	98.83	97.97	98.35	99.21	98.81	98.77	99.32	97.52	99.65	99.21	99.14	98.64	99.54
Min Standard	98.00	98.00	98.00	98.00	98.00	98.00	98.00	98.00	98.00	98.00	98.00	98.00	98.00



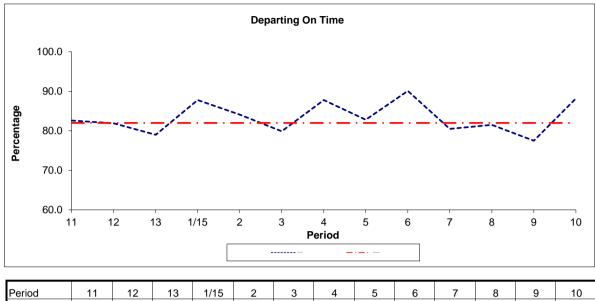
Period	11	12	13	1/15	2	3	4	5	6	7	8	9	10
2014/2015	0.09	0.32	0.03	0.03	0.00	0.21	0.00	0.03	0.14	0.04	0.09	0.04	0.00



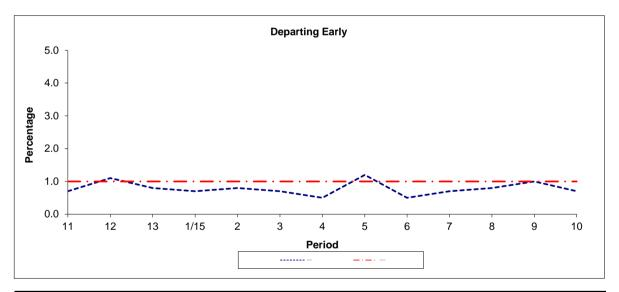
Period	11	12	13	1/15	2	3	4	5	6	7	8	9	10
2014/2015	1.07	1.71	1.63	0.76	1.19	1.01	0.68	2.46	0.20	0.75	0.78	1.32	0.45

Note: Mileage is based on 4 weeks data

PART B - PERFORMANCE STATISTICS Route 298



Period	11	12	13	1/15	2	3	4	5	6	7	8	9	10
2014/2015	82.6	81.9	79.0	87.8	84.1	79.9	87.8	82.8	90.1	80.5	81.5	77.5	88.2
Min Standard	82.0	82.0	82.0	82.0	82.0	82.0	82.0	82.0	82.0	82.0	82.0	82.0	82.0



Period	11	12	13	1/15	2	3	4	5	6	7	8	9	10
2014/2015	0.7	1.1	0.8	0.7	0.8	0.7	0.5	1.2	0.5	0.7	0.8	1.0	0.7
Benchmark	1.0	1.0	1.0	1.0	1.0	1.0	1.0	1.0	1.0	1.0	1.0	1.0	1.0

Note: Reliability is actual performance under full iBus (4 weeks data).

Minimum Standards and Benchmarks are those applicable under the new contract.

ROUTE 298 - FULL IBUS RESULTS BY TIME OF DAY QUARTER 4 14/15 TO QUARTER 3 15/16 (03/01/15 - 08/01/16)

MONDAY - FRIDAY

	Expected	Observed	Observed	Linked Buses		Non Arrival / Not Linked		
Time Range	Buses	Buses	Buses (%)	(%)	On Time (%)	(%)	Early (%)	Late (%)
05:00 - 07:00	6,891.	6,837.	99.2	. ,	. ,	0.7	0.3	1.8
07:00 - 10:00	22,682.	22,140.	97.6	94.8	72.5	5.9	1.1	20.5
10:00 - 13:00	22,305.	22,264.	99.8	98.5	92.0	1.5	0.7	5.7
13:00 - 16:00	21,915.	21,807.	99.5	98.9	91.0	1.2	0.5	7.3
16:00 - 19:00	21,587.	21,192.	98.2	92.9	64.4	7.5	1.7	26.5
19:00 - 22:00	17,031.	17,060.	100.2	97.8	91.2	2.3	0.5	6.0
22:00 - 24:00	7,705.	7,694.	99.9	98.4	96.9	1.8	0.1	1.2
All	120,116.	118,994.	99.1	96.8	81.4	3.9	0.9	13.8
Locations								

SATURDAY

	Expected	Observed	Observed	Linked Buses		Non Arrival / Not Linked		
Time Range	Buses	Buses	Buses (%)	(%)	On Time (%)	(%)	Early (%)	Late (%)
05:00 - 07:00	765.	764.	99.9	99.5	99.1	0.5	0.0	0.4
07:00 - 10:00	3,143.	3,131.	99.6	99.8	97.1	0.2	0.4	2.4
10:00 - 13:00	3,713.	3,630.	97.8	98.9	83.7	1.4	0.3	14.6
13:00 - 16:00	3,678.	3,705.	100.7	96.7	74.0	3.6	0.5	21.8
16:00 - 19:00	3,706.	3,682.	99.4	99.0	91.9	1.1	0.1	7.0
19:00 - 22:00	2,514.	2,515.	100.0	99.4	92.5	0.7	0.0	6.8
22:00 - 24:00	1,653.	1,662.	100.5	98.5	97.1	1.5	0.0	1.4
All	19,172.	19,089.	99.6	98.7	86.8	1.6	0.3	11.3
Locations								

SUNDAY AND BANK HOLIDAYS

	Expected	Observed	Observed	Linked Buses		Non Arrival / Not Linked		
Time Range	Buses	Buses	Buses (%)	(%)	On Time (%)	(%)	Early (%)	Late (%)
05:00 - 07:00	15.	15.	100.0	100.0	100.0	0.0	0.0	0.0
07:00 - 10:00	2,234.	2,225.	99.6	99.3	96.4	1.1	0.4	2.1
10:00 - 13:00	2,948.	2,903.	98.5	98.9	90.5	1.3	0.4	7.8
13:00 - 16:00	2,841.	2,865.	100.8	99.5	87.4	0.6	0.5	11.6
16:00 - 19:00	2,912.	2,916.	100.1	99.7	97.0	0.3	0.4	2.4
19:00 - 22:00	2,822.	2,829.	100.2	98.9	96.9	1.2	0.0	2.0
22:00 - 24:00	1,864.	1,873.	100.5	98.9	98.5	1.0	0.5	0.1
All Locations	15,636.	15,626.	99.9	99.2	93.1	0.8	0.4	5.7

ALL DAYS

Time Range	Expected Buses	Observed Buses	Observed Buses (%)	Linked Buses (%)	On Time (%)	Non Arrival / Not Linked (%)	Early (%)	Late (%)
05:00 - 07:00	7.671.	7.616.	99.3		. ,	0.7	0.3	1.7
07:00 - 10:00	28,059.	27,496.	98.0	95.7	75.7	5.2	1.0	18.1
10:00 - 13:00	28,966.	28,797.	99.4	98.6	90.5	1.5	0.6	7.4
13:00 - 16:00	28,434.	28,377.	99.8	98.7	88.2	1.5	0.5	9.9
16:00 - 19:00	28,205.	27,790.	98.5	94.4	70.8	6.0	1.4	21.8
19:00 - 22:00	22,367.	22,404.	100.2	98.1	92.0	1.9	0.4	5.6
22:00 - 24:00	11,222.	11,229.	100.1	98.5	97.1	1.6	0.1	1.1
All Locations	154,924.	153,709.	99.2	97.3	83.2	3.3	0.8	12.7

Transport for London - QSI Points and Live Mileage List

298 Weekday daytime Route

Service change

4th February 2012 Date

QSI Points are highlighted

OUT DIRECTION						
Timing Point Code	S top Number	Stop Name	Metres	Miles		
ARGVSN	BP5100	Arnos Grove Station	0	0.00		
ANGVSN	BP4848	Ravenscraig Road	155	0.10		
	15423	Betstyle Circus	247	0.10		
	29699	Bets tyle R oad	400	0.15		
	29701	Brookdale	242	0.25		
	17779	Ye Olde Cherry Tree	1344	0.13		
	17777	Meadway	242	0.04		
	17775	S outhgate College	405	0.15		
SGATSN	994	Southgate Station	230	0.14		
SUATSIN	17772	Southgate Police Station	281	0.17		
	19262	Osidge Jimi School	170	0.17		
	17770	Avenue Road	374	0.23		
	19264	Monkfrith Way	287	0.23		
	17768	Cat Hill Campus	444	0.18		
	17767	Bramley Road	381	0.28		
	17764	Freston Gardens	381 445	0.24		
CKFRSN	17762	Cockfosters Station	445	0.28		
CKFKSN	R 0419	Trent Country Park	418	0.30		
	19279	Coombehurst Close	482	0.30		
	16916	Green Oak Place	299	0.28		
		Beech Hill				
	16920		597 558	0.37		
	16921	Waggon Road		0.35		
	16923	S lopers Pond Farm	277	0.17		
	OC20	S tagg Hill	1296	0.81		
POTBLN	OC01	Park Avenue	613	0.38		
	OC02	Potters Bar Lion	309	0.19		
	OC03	Potters Bar Tesco	391	0.24		
	OC04	Darkes Lane	797	0.50		
POTBSN	OC35	Potters Bar Station	412	0.26		
	OC06	Laurel Avenue	798	0.50		
	OC27	Cranborne Road Triangle	446	0.28		
	OC31	Cranborne Road	633	0.39		
POTBCR	OC30	Cranborne Road Industrial Estate	541	0.34		
			1.4074	0.30		
TOTAL	ROUTE MI	14971	9.30			
		metres	miles			

miles

TRANCHE 554

		BACK DIRECTION		
Timing Point Code	S top Number	Char Nama		Miles
POTBCR	OC30	Stop Name anborne Road Industrial Est	Metres	0.00
PUIBER	OC 28	Cranborne Road	167	0.00
	00.32	Cranborne Road	560	0.10
	0032	Laurel Avenue	563	0.35
	0033	Darkes Lane	310	0.35
DOTECN		Potters Bar Station	406	
POTBSN	OC 35 OC 16	Potters Bar Station Potters Bar Tesco		0.25 0.75
DOTRIN			1208	
POTBLN	OC17	Potters Bar Lion	371	0.23
	OC38	Park Avenue	487	0.30
	OC39	S tagg Hill	544	0.34
	16924	S lopers P ond Farm	1138	0.71
	16922	Waggon Road	500	0.31
	16919	Beech Hill	384	0.24
	16917	Green Oak Place	737	0.46
	19278	C oombehurst C lose	315	0.20
	16915	Trent Country Park	510	0.32
CKFRSN	17763	Cockfosters Station	367	0.23
	17765	Freston Gardens	506	0.31
	17766	Bramley Road	356	0.22
	17769	C at Hill C ampus	455	0.28
	19263	Monkfrith Way	229	0.14
	17771	Avenue Road	424	0.26
	19261	Southgate Asda	267	0.17
	27769	Southgate Police Station	337	0.21
SGATSN	35836	S outhgate S tation	262	0.16
	17776	S outhgate College	325	0.20
	17778	Meadway	422	0.26
	29703	Morton Way	1279	0.79
	29702	Brookdale	210	0.13
	29700	Betstyle Circus	246	0.15
	BP113	Betstyle Road	359	0.22
ARGVSN	36805	Arnos Grove Station	306	0.19

TOTAL ROUTE MILEAGE - BACK DIRECTION	14550	9.04
TOTAL ROOTE MILLAGE DACK DIRECTION	motros	miles

Transport for London - QSI Points and Live Mileage List

298 Evenings and Weekends Route

Service change 26215

4th February 2012 Date

QSI Points are highlighted

OUT DIRECTION						
Timing Point Code	S top Number	Stop Name	Metres	Miles		
ARGVSN	BP5100	Arnos Grove Station	0	0.00		
	BP4848	Ravenscraig Road	155	0.10		
	15423	Betstyle Circus	247	0.15		
	29699	Betstyle Road	400	0.25		
	29701	Brookdale	242	0.15		
	17779	Y e Olde Cherry Tree	1344	0.84		
	17777	Meadway	242	0.15		
	17775	S outhgate College	405	0.25		
SGATSN	994	S outhgate S tation	230	0.14		
	17772	Southgate Police Station	281	0.17		
	19262	Osidge Jimi School	170	0.11		
	17770	Avenue Road	374	0.23		
	19264	Monkfrith Way	287	0.18		
	17768	Cat Hill Campus	444	0.28		
	17767	Bramley Road	381	0.24		
	17764	Freston Gardens	445	0.28		
CKFRSN	17762	Cockfosters Station	418	0.26		
	R 0419	Trent Country Park	482	0.30		
	19279	Coombehurst Close	456	0.28		
16916 16920		Green Oak Place	299	0.19		
		Beech Hill	597	0.37		
	16921	Waggon Road	558	0.35		
	16923	S lopers P ond Farm	277	0.17		
	OC 20	S tagg Hill	1296	0.81		
POTBLN	OC 01	Park Avenue	613	0.38		
	OC 02	Potters Bar Lion	309	0.19		
	OC 03	Potters Bar Tesco	391	0.24		
	OC 04	Darkes Lane	797	0.50		
POTBSN	OC 35	Potters Bar Station	412	0.26		
TOTAL	. ROUTE MILE	12552 metres	7.80 miles			

TRANCHE 554

BACK DIRECTION					
Timing Point Code	S top Number	Stop Name	Metres	Miles	
POTBSN	OC35	Potters Bar Station	0	0.00	
	OC16	Potters Bar Tesco	1208	0.75	
POTBLN	OC17	Potters Bar Lion	371	0.23	
	OC38	Park Avenue	487	0.30	
	OC39	S tagg Hill	544	0.34	
	16924	S lopers Pond Farm	1138	0.71	
	16922	Waggon Road	500	0.31	
	16919	Beech Hill	384	0.24	
	16917	Green Oak Place	737	0.46	
	19278	Coombehurst Close	315	0.20	
	16915	Trent Country Park	510	0.32	
CKFRSN	17763	Cockfosters Station	367	0.23	
	17765	Freston Gardens	506	0.31	
	17766	Bramley Road	356	0.22	
	17769	Cat Hill Campus	455	0.28	
	19263	Monkfrith Way	229	0.14	
	17771	Avenue Road	424	0.26	
	19261	Southgate Asda	267	0.17	
	27769	Southgate Police Station	337	0.21	
SGATSN	35836	Southgate Station	262	0.16	
	17776	Southgate College	325	0.20	
	17778	Meadway	422	0.26	
	29703	Morton Way	1279	0.79	
	29702	Brookdale	210	0.13	
	29700	Betstyle Circus	246	0.15	
	BP113	Betstyle Road	359	0.22	
ARGVSN	36805	Arnos Grove Station	306	0.19	
			12544	7.79	

metres

miles