7. Service Specification

Route: 313 Contract Reference: QC53802

This Service Specification forms section 7 of the ITT and should be read in conjunction with the ITT document, Version 1 dated 29 September 2011.

You are formally invited to tender for the provision of the bus service detailed below and in accordance with this Service Specification. Tenderers must ensure that a Compliant Tender is submitted and this will only be considered for evaluation if all parts of the Tender documents, as set out in section 11, have been received by the Corporation by the Date of Tender. The Tender must be fully completed in the required format, in accordance with the Instructions to Tenderers. A Compliant Tender must comply fully with the requirements of the Framework Agreement; adhere to the requirements of the Service Specification; and reflect the price of operating the Services with new vehicles.

Route Number	313
Terminus Points	Main Service: Chingford Station, Stop D and Potters Bar Station Mondays to Fridays Schooldays Journeys: Chingford Station, Stop D and Potters Bar, Dame Alice Owen School
Contract Basis	Incentivised
Commencement Date	5 th November 2016
Vehicle Type	Main Service: 60 capacity, dual door, single deck, minimum 10.8m long Mondays to Fridays Schooldays Journeys: 87 capacity, dual door, double deck
Current Maximum Approved Dimensions	10.8 metres long and 2.44 metres wide
New Vehicles Mandatory	Yes
Hybrid Price Required	Yes
Sponsored Route	No
Advertising Rights	Operator
Minimum Performance Standard	Departing on Time - No less than 82.00%
Extension Threshold	Departing on Time Threshold - 85.00%
Minimum Operated Mileage Standard	No less than 98.00%

The Date of Tender for this ITT is: No later than 12 Noon on Monday 9th November 2015

Tenderers should refer to section 3 of Part A for the Service Specification Explanatory Notes and Appendix B of section 5 for the Example Service Specification of the ITT document.

SERVICE SPECIFICATION

- 1) SERVICE SPEC ROUTE SPECIFICATION INFORMATION
- 2) NOTES
- 3) SCHEDULE REQUIREMENTS & PINCHPOINTS
- 4) OPERATIONAL CONSIDERATIONS
- 5) ROUTE RECORD, CURRENT PERFORMANCE, QSI BY TIME OF DAY, IBUS MILEAGE & QSI POINTS

2) NOTES

Proposed Changes:

At this time, no changes are proposed to the existing service for introduction prior to the commencement of the new Route Agreement for Route No. 313.

Tenderers should note that there are no changes proposed as part of this Service Specification for Route No. 313.

Requirements for Registration:

The section of Route No. 313 between Potters Bar Station/Potters Bar, Dame Alice Owens School and the Hertsmere Unitary Authority Boundary at The Ridgeway (near M25 Junction 24 roundabout) will need to be registered with the Office of the Traffic Commissioner (East of England) 56 days before the operation commences. The registration should be sent to:

Office of the Traffic Commissioner (East of England)
Hillcrest House
386 Harehills Lane
Leeds
LS9 6NF

Copies of the registration should be sent to:

Keith White
Principal Transport Officer
Passenger Transport Unit
Hertfordshire County Council
PO Box 99
County Hall
Hertford
SG13 8TJ

and to:

Bus and Coach Licensing Team Strategy and Planning TfL Surface Transport 10th Floor, Zone G4 Palestra 197 Blackfriars Road London SE1 8NJ e-mail: lsp@tfl.gov.uk

The cost of this and any future variation to this registration are to be met by the Operator.

2) NOTES

Operators should provide the following prices:

- 1. Annual diesel price based on minimum 5 year contract.
- 2. Annual hybrid price based on minimum 5 year contract.
- 3. Annual hybrid price with upfront payment of capital difference between diesel and hybrid for 5 year contract.

3) SCHEDULE REQUIREMENTS & PINCHPOINTS

3.1) MONDAY TO FRIDAY SCHEDULE REQUIREMENTS & PINCHPOINTS

Chingford Stat	ion, Stop D to F	Potters Bar	Potters Bar Sta	tion to Chingfo	rd Station,			
Station			Stop D					
First departure	no later than 0)550.	First departure no later than 0530.					
0545 - 2040	Every 20 min	utes	0525 - 2030	Every 20 min	utes			
2041 - 0045	Every 30 min	utes	2031 - 0005	D5 Every 30 minutes				
Last departure	no earlier than	0040.	Last departure no earlier than 2400.					
Pinchpoints								
Chase Farm	0700 - 0900	20 minutes	Ponders End,	0655 - 0905	20 minutes			
Hospital	1455 - 1635	20 minutes	Enfield Bus	1505 - 1645	20 minutes			
			Garage					

3.2) MONDAY TO FRIDAY SCHOOLDAYS SCHEDULE REQUIREMENTS

Chingford Sta	tion, Stop D to Potters Bar,	Potters Bar, Da	me Alice Owen School to
Dame Alice O	wen School	Chingford Stati	on, Stop D
0730	One journey	1600	One journey

The journeys shown in Section 3.2 are specifically designed to meet the start and finish times of Dame Alice Owen School and should operate with an 87 capacity, dual door, double deck bus.

3.3) SATURDAY AND GOOD FRIDAY SCHEDULE REQUIREMENTS & PINCHPOINTS

Chingford Stat	ion, Stop D to F	Potters Bar	Potters Bar Sta	tion to Chingfo	ord Station,					
Station			Stop D							
First departure	no later than C)550.	First departure	no later than 0	530.					
0545 - 0720	Every 30 mini	utes	0525 - 0800	Every 30 min	utes					
0721 - 2040	Every 20 mini	utes	0801 - 2000	Every 20 minutes						
2041 - 0045	Every 30 mini	utes	2001 - 0005	Every 30 minutes						
Last departure	no earlier than	0040.	Last departure no earlier than 2400.							
Pinchpoints										
Chase Farm	0905 - 1105	20 minutes	Ponders End,	0905 - 1105	20 minutes					
Hospital			Enfield Bus							
			Garage							

3) SCHEDULE REQUIREMENTS & PINCHPOINTS - Continued

3.4) SUNDAY AND PUBLIC HOLIDAYS (EXCEPT GOOD FRIDAY AND CHRISTMAS DAY) SCHEDULE REQUIREMENTS & PINCHPOINTS

			•		_		
Chingford Stat	ion, Stop D to F	Potters Bar	Potters Bar Sta	tion to Chingfo	rd Station,		
Station	-		Stop D				
First departure	no later than C	0610.	First departure no later than 0630.				
0605 - 0045	Every 30 mini	utes	0625 - 0005	Every 30 min	utes		
Last departure	no earlier than	0040.	Last departure no earlier than 2400.				
Pinchpoints							
Chase Farm	1005 - 1135	30 minutes	Ponders End,	0955 - 1125	30 minutes		
Hospital			Enfield Bus				
-			Garage				

Tenderers must identify the cost of the Boxing Day element of this service separately.

4) OPERATIONAL CONSIDERATIONS

- 4.1) Route No. 313 should be separated from Route Nos. 121 & 307 between Ponders End, Enfield Bus Garage and Enfield Chase Station during all periods, where possible.
- 4.2) Route No. 313 can suffer unpredictable traffic delays in the Ponders End and Enfield areas (particularly Southbury Road).
- 5) ROUTE RECORD, CURRENT PERFORMANCE, QSI BY TIME OF DAY, IBUS MILEAGE & QSI POINTS
- 5.1) ROUTE RECORD
 As per Busnet printout.
- 5.2) CURRENT PERFORMANCE As per current print out.
- 5.3) QSI BY TIME OF DAY As per current print out.
- 5.4) IBUS MILEAGE & QSI POINTS As per current print out.

LONDON BUSES - ROUTE DESCRIPTION

ROUTE 313: Chingford Station - Dame Alice Owen School

Date of Structural Change: 5 November 2016. **Date of Service Change:** 5 November 2016.

Reason for Issue: {To be specified}.

STREETS TRAVERSED

Towards Dame Alice Owen School: Chingford Bus Station, Station Road, The Green, Kings Head Hill, Lea Valley Road, Nags Head Road, Southbury Road, Genotin Road, Cecil Road, Church Street, Windmill Hill, The Ridgeway, Lavender Hill, Hunters Way, Private Road In Chase Farm Hospital Grounds, The Ridgeway, M25 Junction 24 Roundabout, Southgate Road, Mutton Lane, Darkes Lane, Potters Bar Station Forecourt, Darkes Lane, Mutton Lane, Dugdale Hill Lane.

<u>Towards Chingford Station:</u> Dugdale Hill Lane, Sawyers Lane, Baker Street, Santers Lane, Dugdale Hill Lane, Mutton Lane, Darkes Lane, Potters Bar Station Forecourt, Darkes Lane, Mutton Lane, Southgate Road, M25 Junction 24 Roundabout, The Ridgeway, Windmill Hill, Church Street, The Town, Southbury Road, Nags Head Road, Lea Valley Road, Kings Head Hill, The Green, Station Road, Chingford Bus Station.

<u>AUTHORISED STANDS, CURTAILMENT POINTS, & BLIND DESCRIPTIONS</u>

Please note that only stands, curtailment points, & blind descriptions as detailed in this contractual document may be used.

CHINGFORD BUS STATION, BAY D

Private stand for 2 buses at Stop D in Chingford Bus Station on south side of Station Road. Buses proceed from Chingford Bus Station direct to stand, departing to Chingford Bus Station. Set down in Chingford Bus Station, at Stop D (34018 - Chingford Station #, Last Stop on LOR: 34018 - Chingford Station #) and pick up in Chingford Bus Station, at Stop D (34018 - Chingford Station #, First Stop on LOR: 34018 - Chingford Station #).

AVAILABILITY: At any time.

OPERATING RESTRICTIONS: No more than 1 bus on Route 313 should be scheduled

to stand at any one time.

MEAL RELIEFS: No meal relief vehicles to stand at any time. FERRY VEHICLES: No ferry vehicles to park on stand at any time.

BLIND DISPLAY: Chingford Station.

PONDERS END, MOLLISON AVENUE

From Chingford Station.

Buses proceed from Lea Valley Road departing to Lea Valley Road. Set down in Lea Valley Road, at Stop PJ (20251 - Wharf Road, Last Stop on LOR: 20251 - Wharf Road) and pick up in Lea Valley Road, at Stop PH (20250 - Wharf Road, First Stop on LOR: 20250 - Wharf Road).

From Dame Alice Owen School.

Buses proceed from Lea Valley Road departing to Lea Valley Road. Set down in Lea Valley Road, at Stop PS (33173 - Mollison Avenue / Ponders End #, Last Stop on LOR: 33173 - Mollison Avenue / Ponders End #) and pick up in Lea Valley Road, at Stop PK (33174 - Ponders End Station #, First Stop on LOR: 33174 - Ponders End Station #).

AVAILABILITY: At any time.

OPERATING RESTRICTIONS: Turning Point Only - Buses must not stand

BLIND DISPLAY: Ponders End, Mollison Avenue.

PONDERS END, ENFIELD BUS GARAGE

Private stand on forecourt of Arriva's Enfield Bus Garage.

From Chingford Station.

Buses proceed from Southbury Road via Ponders End Bus Garage to stand, departing via Ponders End Bus Garage to Southbury Road. Set down in Southbury Road, at Stop D (13525 - Glyn Road, Last Stop on LOR: 13525 - Glyn Road) and pick up in Southbury Road, at Stop C (13522 - Glyn Road).

From Dame Alice Owen School.

Buses proceed from Southbury Road via Ponders End Bus Garage to stand, departing via Ponders End Bus Garage to Southbury Road. Set down in Southbury Road, at Stop S (14816 - Crown Road, Last Stop on LOR: 14816 - Crown Road) and pick up in Southbury Road, at Stop B (13523 - Enfield Bus Garage / Southbury Station #, First Stop on LOR: 13523 - Enfield Bus Garage / Southbury Station #).

AVAILABILITY: At any time.

OPERATING RESTRICTIONS: Unscheduled curtailments only.

MEAL RELIEFS: No meal relief vehicles to stand at any time. FERRY VEHICLES: No ferry vehicles to park on stand at any time.

BLIND DISPLAY: Ponders End, Bus Garage.

ENFIELD, LITTLE PARK GARDENS

Private stand for up to 6 buses in Bus Parking Area on south side of Little Park Gardens.

From Chingford Station.

Buses proceed from Cecil Road via Little Park Gardens and Bus Parking Area to stand, departing via Bus Parking Area and Little Park Gardens to Church Street. Set down in Little Park Gardens, at Alighting Point (BP750 - Little Park Gardens, Last Stop on LOR: BP4975 - Enfield Town / Cecil Road) and pick up in Church Street, at Stop E (14997 - Enfield Town / Church Street, First Stop on LOR: 14997 - Enfield Town / Church Street).

From Dame Alice Owen School.

Buses proceed from Church Street via Little Park Gardens and Bus Parking Area to stand, departing via Bus Parking Area, Little Park Gardens, Church Street, The Town, Southbury Road and Genotin Road to Cecil Road. Set down in Little Park Gardens, at Alighting Point (BP750 - Little Park Gardens, Last Stop on LOR: 16801 - Enfield Chase Station #) and pick up in Cecil Road, at Stop W (BP4975 - Enfield Town / Cecil Road, First Stop on LOR: BP4975 - Enfield Town / Cecil Road).

AVAILABILITY: At any time.

OPERATING RESTRICTIONS: Unscheduled curtailments only.

MEAL RELIEFS: No meal relief vehicles to stand at any time. FERRY VEHICLES: No ferry vehicles to park on stand at any time.

BLIND DISPLAY: Enfield.

OTHER INFORMATION: Buses should stand for minimal time only.

CHASE FARM HOSPITAL, THE RIDGEWAY (from Chingford Station)

Public stand for one bus on east side of The Ridgeway, commencing opposite Nos 84/86 and extending 11 metres north.

Buses proceed from Private Road In Chase Farm Hospital Grounds via The Ridgeway to stand, departing to The Ridgeway. Set down in The Ridgeway, at Alighting Point (18883 - Chase Farm Hospital / The Ridgeway, Last Stop on LOR: 70337 - Chase Farm Hospital) and pick up in The Ridgeway, at Stop B (18883 - Chase Farm Hospital / The Ridgeway, First Stop on LOR: 18883 - Chase Farm Hospital / The Ridgeway).

AVAILABILITY: At any time.

OPERATING RESTRICTIONS: Unscheduled curtailments only.

MEAL RELIEFS: No meal relief vehicles to stand at any time. FERRY VEHICLES: No ferry vehicles to park on stand at any time.

BLIND DISPLAY: Chase Farm Hospital.

POTTERS BAR STATION, NORTH SIDE (from Chingford Station)

Private stand for one bus at Stop C on north side of forecourt of Potters Bar Station, adjacent to Sainsbury's store.

Buses proceed from Potters Bar Station Forecourt direct to stand, departing to Potters Bar Station Forecourt. Set down in Potters Bar Station Forecourt, at Stop C (OC35 - Potters Bar Station #, Last Stop on LOR: OC05 - Potters Bar Station) and pick up in Potters Bar Station Forecourt, at Stop D (OC35 - Potters Bar Station #, First Stop on LOR: OC05 - Potters Bar Station).

AVAILABILITY: At any time.

OPERATING RESTRICTIONS: No more than 1 bus on Route 313 should be scheduled

to stand at any one time.

MEAL RELIEFS: No meal relief vehicles to stand at any time. FERRY VEHICLES: No ferry vehicles to park on stand at any time.

BLIND DISPLAY: Potters Bar Station.

POTTERS BAR, DAME ALICE OWEN'S SCHOOL

Buses proceed out of service from Dugdale Hill Lane. Buses depart from out of service to Dugdale Hill Lane. Set down in Dugdale Hill Lane (OC11 - Dame Alice Owen's School, Last Stop on LOR: OC11 - Dame Alice Owen's School) and pick up in Dugdale Hill Lane (OC11 - Dame Alice Owen's School, First Stop on LOR: OC11 - Dame Alice Owen's School).

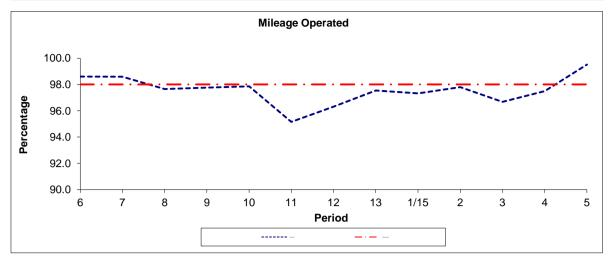
AVAILABILITY: At any time.

OPERATING RESTRICTIONS: None.

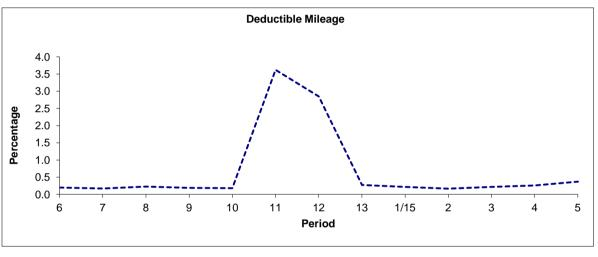
BLIND DISPLAY: Dame Alice Owen's School.

PART B - PERFORMANCE STATISTICS

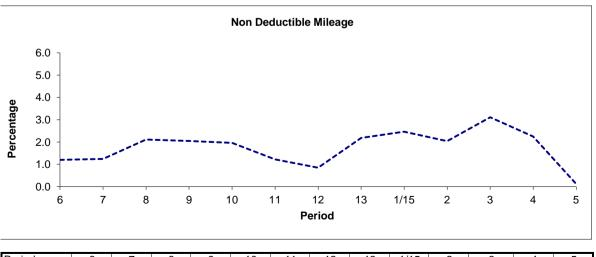
Route 313



Period	6	7	8	9	10	11	12	13	1/15	2	3	4	5
2014/2015	98.60	98.58	97.65	97.76	97.86	95.15	96.30	97.54	97.32	97.79	96.67	97.49	99.51
Min Standard	98.00	98.00	98.00	98.00	98.00	98.00	98.00	98.00	98.00	98.00	98.00	98.00	98.00



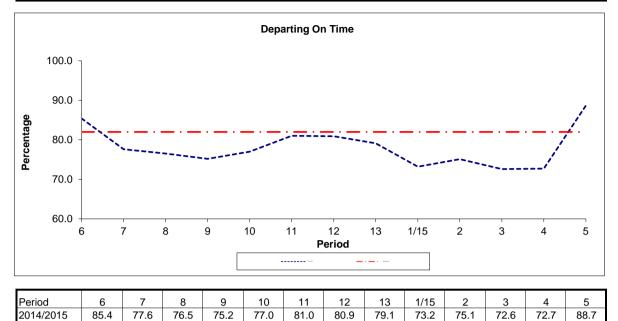
Period	6	7	8	9	10	11	12	13	1/15	2	3	4	5
2014/2015	0.20	0.17	0.23	0.19	0.18	3.62	2.85	0.27	0.22	0.17	0.22	0.26	0.37

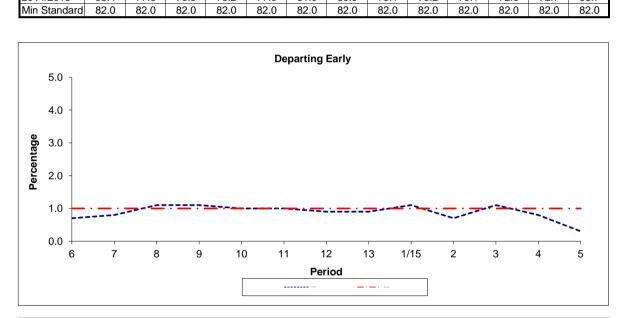


Period	6	7	8	9	10	11	12	13	1/15	2	3	4	5
2014/2015	1.20	1.24	2.12	2.04	1.96	1.22	0.85	2.18	2.46	2.04	3.11	2.25	0.12

Note: Mileage is based on 4 weeks data
Deductible Mileage was adversely affected by industrial action in periods 11 and 12 14/15.

PART B - PERFORMANCE STATISTICS Route 313





Period	6	7	8	9	10	11	12	13	1/15	2	3	4	5
2014/2015	0.7	0.8	1.1	1.1	1.0	1.0	0.9	0.9	1.1	0.7	1.1	0.8	0.3
Benchmark	1.0	1.0	1.0	1.0	1.0	1.0	1.0	1.0	1.0	1.0	1.0	1.0	1.0

Note: Reliability is actual performance under full iBus (4 weeks data).

Minimum Standards and Benchmarks are those applicable under the new contract.

ROUTE 313 - FULL IBUS RESULTS BY TIME OF DAY QUARTER 2 14/15 TO QUARTER 1 15/16 (21/06/14 - 26/0615)

MONDAY - FRIDAY

			Observed			Non Arrival /		
	Expected	Observed	Buses	Linked Buses	On Time	Not Linked	Early	Late
Time Range	Buses	Buses	(%)	(%)	(%)	(%)	(%)	(%)
05:00 - 07:00	10,959.	10,729.	97.9	99.0	92.0	1.0	0.1	6.9
07:00 - 10:00	27,812.	26,962.	96.9	92.2	71.4	8.4	1.1	19.1
10:00 - 13:00	26,949.	26,683.	99.0	98.3	90.2	1.7	0.4	7.6
13:00 - 16:00	26,899.	26,758.	99.5	98.7	86.6	1.4	0.5	11.5
16:00 - 19:00	27,866.	26,879.	96.5	90.7	65.3	9.4	1.7	23.7
19:00 - 22:00	24,344.	23,631.	97.1	97.5	84.4	3.0	0.9	11.8
22:00 - 24:00	11,897.	12,256.	103.0	98.9	90.1	1.2	0.3	8.4
All Locations	156,726	153,898	98.2	95.9	79.0	5.0	0.9	15.1
Summary								

SATURDAY

			Observed			Non Arrival /		
	Expected	Observed	Buses	Linked Buses	On Time	Not Linked	Early	Late
Time Range	Buses	Buses	(%)	(%)	(%)	(%)	(%)	(%)
05:00 - 07:00	1,720.	1,704.	99.1	99.2	95.8	0.8	0.1	3.3
07:00 - 10:00	5,260.	4,989.	94.8	96.1	69.0	4.4	0.2	26.3
10:00 - 13:00	5,844.	5,709.	97.7	97.3	78.5	2.7	1.2	17.5
13:00 - 16:00	5,686.	5,601.	98.5	94.9	67.6	5.5	1.5	25.5
16:00 - 19:00	5,839.	5,783.	99.0	97.8	86.0	2.3	1.8	9.9
19:00 - 22:00	5,054.	5,012.	99.2	97.6	71.6	2.5	0.1	25.9
22:00 - 24:00	2,588.	2,635.	101.8	99.4	89.6	0.6	0.3	9.5
All Locations Summary	31,991	31,433	98.3	97.1	76.3	3.3	1.1	19.3

SUNDAY AND BANK HOLIDAYS

			Observed			Non Arrival /		
	Expected	Observed	Buses	Linked Buses	On Time	Not Linked	Early	Late
Time Range	Buses	Buses	(%)	(%)	(%)	(%)	(%)	(%)
05:00 - 07:00	928.	896.	96.6	99.8	94.4	0.3	0.1	5.2
07:00 - 10:00	4,176.	4,113.	98.5	99.3	89.0	0.8	0.2	10.0
10:00 - 13:00	4,109.	4,025.	98.0	98.4	73.7	1.7	0.3	24.3
13:00 - 16:00	4,095.	4,090.	99.9	93.6	50.8	6.8	1.0	41.4
16:00 - 19:00	4,279.	4,212.	98.4	98.6	87.0	1.4	0.7	10.9
19:00 - 22:00	4,173.	4,209.	100.9	98.6	85.0	1.4	0.3	13.3
22:00 - 24:00	2,783.	2,810.	101.0	99.9	95.4	0.1	0.9	3.6
All Locations	24,543	24,355	99.2	98.0	76.0	2.6	0.6	20.8
Summary								

ALL DAYS

			Observed			Non Arrival /		
	Expected	Observed	Buses	Linked Buses	On Time	Not Linked	Early	Late
Time Range	Buses	Buses	(%)	(%)	(%)	(%)	(%)	(%)
05:00 - 07:00	13,607.	13,329.	98.0	99.1	92.5	0.9	0.1	6.4
07:00 - 10:00	37,248.	36,064.	96.8	93.6	72.1	7.7	1.0	19.2
10:00 - 13:00	36,902.	36,417.	98.7	98.2	86.4	1.9	0.5	11.2
13:00 - 16:00	36,680.	36,449.	99.4	97.5	80.0	2.6	0.7	16.7
16:00 - 19:00	37,984.	36,874.	97.1	92.7	69.7	7.8	1.6	20.9
19:00 - 22:00	33,571.	32,852.	97.9	97.6	82.8	2.7	0.7	13.8
22:00 - 24:00	17,268.	17,701.	102.5	99.2	90.7	1.0	0.4	7.9
All Locations Summary	213,260	209,686	98.3	96.3	78.4	4.5	0.9	16.2

Transport for London - QSI Points and Live Mileage List

313 Route

Service change 22025 - non-school Date 26 Octo QSI Points are highlighted. 26 October 2009

Timing Point Code Stop Number Stop Name Metres CHFDSNDS CHFDSNDS Chingford Bus Station, Stand D CHFDSND 34018 Chingford Station 0 1135 Station Road / Chingford Station 104 15985 Stanley Road 276	0.00 0.06
CHFDSND 34018 Chingford Station 0 1135 Station Road / Chingford Station 104	
1135 Station Road / Chingford Station 104	
3	0.06
15985 Stanley Road 276	0.00
	0.17
26995 Station Road / The Green 239	0.15
19970 Chingford Police Station 327	0.20
19972 Pole Hill Road 276	0.17
19974 Hawksmouth 283	0.18
CHFDSR 19976 Sewardstone Road 367	0.23
20253 King George Sailing Club 339	0.21
20251 Wharf Road 947	0.59
33174 Ponders End Station 608	0.38
20243 Alexandra Road 354	0.22
20242 Ponders End High Street 480	0.30
PONDTS 13525 Glyn Road 199	0.12
E GR 13523 Enfield Bus Garage / Southbury Station 151	0.09
14817 Crown Road 348	0.22
4541 Baird Road 188	0.12
3491 Great Cambridge Road 282	0.18
15871 Percival Road 254	0.16
4005 Cecil Avenue 307	0.19
15873 Ladysmith Road 389	0.24
20414 Enfield Town Station 244	0.15
20414 Enfield Town Station 244 ENTNCR BP4975 Enfield Town / Cecil Road 409	0.15 0.25
20414 Enfield Town Station 244 ENTNCR BP4975 Enfield Town / Cecil Road 409 16800 Enfield Chase Station 857	0.15 0.25 0.53
20414 Enfield Town Station 244 ENTNCR BP4975 Enfield Town / Cecil Road 409 16800 Enfield Chase Station 857 30877 Slades Hill 574	0.15 0.25 0.53 0.36
20414 Enfield Town Station 244 ENTNCR BP4975 Enfield Town / Cecil Road 409 16800 Enfield Chase Station 857 30877 Slades Hill 574 5974 Culloden Road 290	0.15 0.25 0.53 0.36 0.18
20414 Enfield Town Station 244 ENTNCR BP4975 Enfield Town / Cecil Road 409 16800 Enfield Chase Station 857 30877 Slades Hill 574 5974 Culloden Road 290 5976 Drapers Road 404	0.15 0.25 0.53 0.36 0.18 0.25
20414 Enfield Town Station 244 ENTNCR BP4975 Enfield Town / Cecil Road 409 16800 Enfield Chase Station 857 30877 Slades Hill 574 5974 Culloden Road 290 5976 Drapers Road 404 70336 Harefield Close 755	0.15 0.25 0.53 0.36 0.18 0.25 0.47
20414 Enfield Town Station 244 ENTNCR BP4975 Enfield Town / Cecil Road 409 16800 Enfield Chase Station 857 30877 Slades Hill 574 5974 Culloden Road 290 5976 Drapers Road 404 70336 Harefield Close 755 CSFMHP 70337 Chase Farm Hospital 223	0.15 0.25 0.53 0.36 0.18 0.25 0.47 0.14
20414 Enfield Town Station 244 ENTNCR BP4975 Enfield Town / Cecil Road 409 16800 Enfield Chase Station 857 30877 Slades Hill 574 5974 Culloden Road 290 5976 Drapers Road 404 70336 Harefield Close 755 CSFMHP 70337 Chase Farm Hospital 223 18884 Hadley Road 246	0.15 0.25 0.53 0.36 0.18 0.25 0.47 0.14 0.15
20414 Enfield Town Station 244 ENTNCR BP4975 Enfield Town / Cecil Road 409 16800 Enfield Chase Station 857 30877 Slades Hill 574 5974 Culloden Road 290 5976 Drapers Road 404 70336 Harefield Close 755 CSFMHP 70337 Chase Farm Hospital 223 18884 Hadley Road 246 5978 Roundhedge Way 271	0.15 0.25 0.53 0.36 0.18 0.25 0.47 0.14 0.15 0.17
20414 Enfield Town Station 244 ENTNCR BP4975 Enfield Town / Cecil Road 409 16800 Enfield Chase Station 857 30877 Slades Hill 574 5974 Culloden Road 290 5976 Drapers Road 404 70336 Harefield Close 755 CSFMHP 70337 Chase Farm Hospital 223 18884 Hadley Road 246 5978 Roundhedge Way 271 BTBYRH 5980 Botany Bay / The Robin Hood 1497	0.15 0.25 0.53 0.36 0.18 0.25 0.47 0.14 0.15 0.17 0.93
20414 Enfield Town Station 244 ENTNCR BP4975 Enfield Town / Cecil Road 409 16800 Enfield Chase Station 857 30877 Slades Hill 574 5974 Culloden Road 290 5976 Drapers Road 404 70336 Harefield Close 755 CSFMHP 70337 Chase Farm Hospital 223 18884 Hadley Road 246 5978 Roundhedge Way 271 BTBYRH 5980 Botany Bay / The Robin Hood 1497 BTBYRH 5980 Botany Bay / The Robin Hood 1497 Holly Cottage 483	0.15 0.25 0.53 0.36 0.18 0.25 0.47 0.14 0.15 0.17 0.93 0.30
20414 Enfield Town Station 244 ENTNCR BP4975 Enfield Town / Cecil Road 409 16800 Enfield Chase Station 857 30877 Slades Hill 574 5974 Culloden Road 290 5976 Drapers Road 404 70336 Harefield Close 755 CSFMHP 70337 Chase Farm Hospital 223 1884 Hadley Road 246 5978 Roundhedge Way 271 BTBYRH 5980 Botany Bay / The Robin Hood 1497 483 5982 Windrush 567	0.15 0.25 0.53 0.36 0.18 0.25 0.47 0.14 0.15 0.17 0.93 0.30 0.35
20414 Enfield Town Station 244 ENTNCR BP4975 Enfield Town / Cecil Road 409 16800 Enfield Chase Station 857 30877 Slades Hill 574 5974 Culloden Road 290 5976 Drapers Road 404 70336 Harefield Close 755 CSFMHP 70337 Chase Farm Hospital 223 18884 Hadley Road 246 5978 Roundhedge Way 271 BTBYRH 5980 Botany Bay / The Robin Hood 1497 22191 Holly Cottage 483 5982 Windrush 567 5984 St John's Senior School 651	0.15 0.25 0.53 0.36 0.18 0.25 0.47 0.14 0.15 0.17 0.93 0.30 0.35 0.40
20414 Enfield Town Station 244 ENTNCR BP4975 Enfield Town / Cecil Road 409 16800 Enfield Chase Station 857 30877 Slades Hill 574 5974 Culloden Road 290 5976 Drapers Road 404 7036 Harefield Close 755 CSFMHP 70337 Chase Farm Hospital 223 18884 Hadley Road 246 5978 Roundhedge Way 271 BTBYRH 5980 Botany Bay / The Robin Hood 1497 22191 Holly Cottage 483 5982 Windrush 567 5984 St John's Senior School 651 5986 New Cottage Farm 927	0.15 0.25 0.53 0.36 0.18 0.25 0.47 0.14 0.15 0.17 0.93 0.30 0.35 0.40 0.58
20414 Enfield Town Station 244	0.15 0.25 0.53 0.36 0.18 0.25 0.47 0.14 0.15 0.17 0.93 0.30 0.35 0.40 0.58 0.83
20414 Enfield Town Station 244	0.15 0.25 0.53 0.36 0.18 0.25 0.47 0.14 0.15 0.17 0.93 0.30 0.35 0.40 0.58 0.83 0.19
20414 Enfield Town Station 244	0.15 0.25 0.53 0.36 0.18 0.25 0.47 0.14 0.15 0.17 0.93 0.30 0.30 0.40 0.58 0.83 0.19 0.24
20414 Enfield Town Station 244	0.15 0.25 0.53 0.36 0.18 0.25 0.47 0.14 0.15 0.17 0.93 0.30 0.35 0.40 0.58 0.83 0.19 0.24
20414 Enfield Town Station 244 ENTNCR BP4975 Enfield Town / Cecil Road 409 16800 Enfield Chase Station 857 30877 Slades Hill 574 5974 Culloden Road 290 5976 Drapers Road 404 70336 Harefield Close 755 CSFMHP 70337 Chase Farm Hospital 223 18884 Hadley Road 246 5978 Roundhedge Way 271 BTBYRH 5980 Botany Bay / The Robin Hood 1497 22191 Holly Cottage 483 5982 Windrush 567 5984 St John's Senior School 651 5986 New Cottage Farm 927 OC01 Park Avenue 1339 POTBLN OC02 Potters Bar Lion 309 POTBLN OC04 Darkes Lane 797 POTBSN OC05 Potters Bar Station 403	0.15 0.25 0.53 0.36 0.18 0.25 0.47 0.14 0.15 0.17 0.93 0.30 0.35 0.40 0.58 0.83 0.19 0.24 0.50 0.25
20414 Enfield Town Station 244 ENTNCR BP4975 Enfield Town / Cecil Road 409 16800 Enfield Chase Station 857 30877 Slades Hill 574 5974 Culloden Road 290 5976 Drapers Road 404 70336 Harefield Close 755 CSFMHP 70337 Chase Farm Hospital 223 18884 Hadley Road 246 5978 Roundhedge Way 271 BTBYRH 5980 Botany Bay / The Robin Hood 1497 22191 Holly Cottage 483 5982 Windrush 567 5984 St John's Senior School 651 5986 New Cottage Farm 927 OC01 Park Avenue 1339 POTBLN OC02 Potters Bar Lion 309 OC03 Potters Bar Tesco 391 OC04 Darkes Lane 797	0.15 0.25 0.53 0.36 0.18 0.25 0.47 0.14 0.15 0.17 0.93 0.30 0.35 0.40 0.58 0.83 0.19 0.24
20414 Enfield Town Station 244 ENTNCR BP4975 Enfield Town / Cecil Road 409 16800 Enfield Chase Station 857 30877 Slades Hill 574 5974 Culloden Road 290 5976 Drapers Road 404 70336 Harefield Close 755 CSFMHP 70337 Chase Farm Hospital 223 18884 Hadley Road 246 5978 Roundhedge Way 271 BTBYRH 5980 Botany Bay / The Robin Hood 1497 22191 Holly Cottage 483 5982 Windrush 567 5984 St John's Senior School 651 5986 New Cottage Farm 927 OC01 Park Avenue 1339 POTBLN OC02 Potters Bar Lion 309 POTBLN OC04 Darkes Lane 797 POTBSN OC05 Potters Bar Station 403	0.15 0.25 0.53 0.36 0.18 0.25 0.47 0.14 0.15 0.17 0.93 0.30 0.35 0.40 0.58 0.83 0.19 0.24 0.50 0.25

		BACK DIRECTION		
Timing Point Code	Stop Number	Stop Name	Metres	Miles
POTBSN S	POTBSN S	POTTERS BAR STATION	Wioti os	William
POTBSN	OC05	Potters Bar Station	0	0.00
TOTOTI	OC16	Potters Bar Tesco	1219	0.76
POTBLN	OC17	Potters Bar Lion	371	0.23
	OC38	Park Avenue	487	0.30
	5987	New Cottage Farm	1043	0.65
	5985	St John's Senior School	989	0.61
	5983	Windrush	688	0.43
	R0732	Holly Cottage	588	0.37
BTBYRH	5981	Botany Bay / The Robin Hood	262	0.16
	5979	Roundhedge Way	1756	1.09
CSFMHP	18883	Chase Farm Hospital	395	0.25
	5977	Drapers Road	537	0.33
	5975	Culloden Road	375	0.23
	16799	The Ridgeway	397	0.25
	16801	Enfield Chase Station	527	0.33
ENTNMP	14997	Enfield Town / Church Street	466	0.29
	3490	Enfield Town Station	305	0.19
	15872	Ladysmith Road	312	0.19
	4004	Cecil Avenue	269	0.17
	15870	Percival Road	334	0.21
	3492	Great Cambridge Road	274	0.17
	13521	Baird Road	317	0.20
	14816	Crown Road	218	0.14
PONDTS	13522	Glyn Road	472	0.29
	BP2617	Royal British Legion	451	0.28
	20244	Alexandra Road	163	0.10
	33173	Mollison Avenue / Ponders End	495	0.31
	20250	Wharf Road	580	0.36
	R0761	King George Sailing Club	933	0.58
CHFDSR	19977	Sewardstone Road	299	0.19
	19975	Hawksmouth	303	0.19
	19973	Pole Hill Road	255	0.16
	19971	Chingford Green	457	0.28
	4289	Station Road / The Green	286	0.18
	15984	Buxton Road	205	0.13
CHFDSND	34018	Chingford Station	502	0.31
	CHFDSNDS	Chingford Bus Station, Stand D	0	0.00
TOTAL	DOLETE ME	TAGE DAGK DIDECTION	17530	10.89
IUIAL	KOUTE MILE	AGE - BACK DIRECTION	metres	miles

Transport for London - QSI Points and Live Mileage List

Route 313

Service change 22025 - school
Date 26 October 2009

QSI Points are highlighted.

iming Point	Stop			
Code	Number	Stop Name	Metres	Miles
CHFDSNDS	CHFDSNDS	Chingford Bus Station, Stand D		
CHFDSND	34018	Chingford Station	0	0.00
	1135	Station Road / Chingford Station	104	0.06
	15985	Stanley Road	276	0.17
	26995	Station Road / The Green	239	0.15
	19970	Chingford Police Station	327	0.20
	19972	Pole Hill Road	276	0.17
	19974	Hawksmouth	283	0.18
CHFDSR	19976	Sewardstone Road	367	0.23
	20253	King George Sailing Club	339	0.21
	20251	Wharf Road	947	0.59
	33174	Ponders End Station	608	0.38
	20243	Alexandra Road	354	0.22
	20242	Ponders End High Street	480	0.30
PONDTS	13525	Glyn Road	199	0.12
E GR	13523	Enfield Bus Garage / Southbury Station	151	0.09
	14817	Crown Road	348	0.22
	4541	Baird Road	188	0.12
	3491	Great Cambridge Road	282	0.18
	15871	Percival Road	254	0.16
	4005	Cecil Avenue	307	0.19
	15873	Ladysmith Road	389	0.13
	20414	Enfield Town Station	244	0.15
ENTNCR	BP4975	Enfield Town / Cecil Road	409	0.25
LIVINOIX	16800	Enfield Chase Station	857	0.53
	30877	Slades Hill	574	0.36
	5974	Culloden Road	290	0.18
	5976	Drapers Road	404	0.16
	70336	Harefield Close	755	0.23
CSFMHP	70337	Chase Farm Hospital	223	0.47
CSFIVINE		· · · · · · · · · · · · · · · · · · ·	246	
	18884 5978	Hadley Road Roundhedge Way	271	0.15 0.17
BTBYRH	5980	- ·	1497	0.17
вівткн		Botany Bay / The Robin Hood		
	22191	Holly Cottage Windrush	483	0.30
	5982		567	0.35
	5984	St John's Senior School	651	0.40
	5986	New Cottage Farm	927	0.58
	OC01	Park Avenue	1339	0.83
POTBLN	OC02	Potters Bar Lion	309	0.19
	OC03	Potters Bar Tesco	391	0.24
	OC04	Darkes Lane	797	0.50
POTBSN	OC05	Potters Bar Station	403	0.25
	OC06	Laurel Avenue	809	0.50
	OC07	Dugdale Hill Lane	254	0.16
	OC09	Elmfield Road	484	0.30
	OC10	Santers Lane	223	0.14
POTBDA	OC11	Dame Alice Owens School	187	0.12
TO	TAI ROUTE	MILEAGE - OUT DIRECTION	20312	12.62
10	TAL NOUTE	MILLAGE - OUT DIRECTION	metres	miles

TR	ΔΝ	CH	F	538	

		BACK DIRECTION		
Timing Point Code	Stop Number	Stop Name	Metres	Miles
POTBDA	OC11	Dame Alice Owens School	Metres	Miles
FOIDDA	OC417	Santers Lane	1684	1.05
	OC417	Elmfield Road	322	0.20
	OC266 OC127	Dugdale Hill Lane	466	0.20
	OC127	· ·	343	0.29
		Laurel Avenue		
POTBSN	OC34	Darkes Lane	310	0.19
POTBSN	OC05	Potters Bar Station	397	0.25
POTBLN	OC16 OC17	Potters Bar Tesco	1219 371	0.76 0.23
POTBLN		Potters Bar Lion Park Avenue		
	OC38		487	0.30
	5987	New Cottage Farm	1043	0.65
	5985	St John's Senior School	989	0.61
	5983	Windrush	688	0.43
	R0732	Holly Cottage	588	0.37
BTBYRH	5981	Botany Bay / The Robin Hood	262	0.16
	5979	Roundhedge Way	1756	1.09
CSFMHP	18883	Chase Farm Hospital	395	0.25
	5977	Drapers Road	537	0.33
	5975	Culloden Road	375	0.23
	16799	The Ridgeway	397	0.25
	16801	Enfield Chase Station	527	0.33
ENTNMP	14997	Enfield Town / Church Street	466	0.29
	3490	Enfield Town Station	305	0.19
	15872	Ladysmith Road	312	0.19
	4004	Cecil Avenue	269	0.17
	15870	Percival Road	334	0.21
	3492	Great Cambridge Road	274	0.17
	13521	Baird Road	317	0.20
	14816	Crown Road	218	0.14
PONDTS	13522	Glyn Road	472	0.29
	BP2617	Royal British Legion	451	0.28
	20244	Alexandra Road	163	0.10
	33173	Mollison Avenue / Ponders End	495	0.31
	20250	Wharf Road	580	0.36
	R0761	King George Sailing Club	933	0.58
CHFDSR	19977	Sewardstone Road	299	0.19
	19975	Hawksmouth	303	0.19
	19973	Pole Hill Road	255	0.16
	19971	Chingford Green	457	0.28
	4289	Station Road / The Green	286	0.18
	15984	Buxton Road	205	0.13
CHEDSND	34018	Chingford Station	502	0.13
OI II DOIND		Chingford Bus Station, Stand D	0	0.00
	0.11	Omigore see Station, State S	Ů	0.00
TOTAL	. ROUTE MILE	EAGE - BACK DIRECTION	21052	13.08