# 7. Service Specification

Route: 336 Contract Reference: QC52403

This Service Specification forms section 7 of the ITT and should be read in conjunction with the ITT document, Version 1 dated 29 September 2011.

You are formally invited to tender for the provision of the bus service detailed below and in accordance with this Service Specification. Tenderers must ensure that a Compliant Tender is submitted and this will only be considered for evaluation if all parts of the Tender documents, as set out in section 11, have been received by the Corporation by the Date of Tender. The Tender must be fully completed in the required format, in accordance with the Instructions to Tenderers. A Compliant Tender must comply fully with the requirements of the Framework Agreement; adhere to the requirements of the Service Specification; and reflect the price of operating the Services with new vehicles.

Route Number	336
Terminus Points	Catford, Thomas Lane and Locksbottom, Pallant Way
Contract Basis	Incentivised
Commencement Date	20 <sup>th</sup> August 2016
Vehicle Type	45 capacity, single door, single deck
<b>Current Maximum Approved</b>	8.9 metres long and 2.4 metres wide
Dimensions	-
New Vehicles Mandatory	Yes
Hybrid Price Required	Yes
Sponsored Route	No
Advertising Rights	Operator
Minimum Performance Standard	Average Excess Wait Time - No more than 78.00%
	on time
Extension Threshold	Average Excess Wait Time Threshold - 81.00
	minutes
Minimum Operated Mileage	No less than 98.00%
Standard	

The Date of Tender for this ITT is: No later than 12 Noon on Monday 27<sup>th</sup> July 2015

Tenderers should refer to section 3 of Part A for the Service Specification Explanatory Notes and Appendix B of section 5 for the Example Service Specification of the ITT document.

# **SERVICE SPECIFICATION**

- 1) SERVICE SPEC ROUTE SPECIFICATION INFORMATION
- 2) NOTES
- 3) SCHEDULE REQUIREMENTS & PINCHPOINTS
- 4) OPERATIONAL CONSIDERATIONS
- 5) ROUTE RECORD, CURRENT PERFORMANCE, QSI BY TIME OF DAY, IBUS MILEAGE & QSI POINTS

#### 2) NOTES

#### **Proposed Changes:**

At this time, the Corporation expects to implement a change to the existing service prior to the commencement of the new Route Agreement for Route No. 336.

 An additional Monday to Friday Schooldays only afternoon journey departing Locksbottom, Pallant Way at 1528 is specified.

Tenderers should note that the following alterations (subject to consultation) are proposed as part of this Service Specification for introduction with the new Route Agreement:

- Monday to Saturday day time frequencies are increased from every 20 minutes to every 15 minutes.
- Sunday day time frequencies are increased from every 30 minutes to every 20 minutes.
- Evening frequencies are increased from every 30 minutes to every 20 minutes.
- The additional Monday to Friday Schooldays only afternoon journey ex Locksbottam, Pallant Way at 1528 is withdrawn.

#### Hail & Ride Operation:

Hail and ride operation, with buses stopping wherever it is safe to set down and pick up passengers, applies on the following sections of Route No. 336:

**Towards Locksbottom, Pallant Way:** Canadian Avenue, Fordmill Road, Brookehowse, Road, Downderry Road and Churchdown.

**Towards Catford, Thomas Lane:** Churchdown, Downderry Road, Brookehowse Road, Fordmill Road, Canadian Avenue.

#### 3) SCHEDULE REQUIREMENTS & PINCHPOINTS

#### 3.1) MONDAY TO FRIDAY SCHEDULE REQUIREMENTS & PINCHPOINTS

Catford, Thoma	as Lane to Lock	sbottom,	Locksbottom, P	allant Way to C	atford,	
Pallant Way			Thomas Lane			
First departure	no later than C	540.	First departure no later than 0525.			
0535 - 0620	Every 20 minu	utes	0520 - 0620	Every 20 min	utes	
0621 - 1900	Every 15 minu	utes	0621 - 1900	Every 15 minutes		
1901 - 0020	Every 20 minu	utes	1901 - 0005	Every 20 min	utes	
Last departure	no earlier than	0015.	Last departure no earlier than 2400.			
<b>Pinchpoints</b>						
Bickley,	0715 - 0935	15 minutes	Downham	0715 - 0915	15 minutes	
Southlands	1505 - 1705	15 minutes	Health Centre	1500 - 1640	15 minutes	
Grove						

## 3) SCHEDULE REQUIREMENTS & PINCHPOINTS - continued

# 3.2) SATURDAY AND GOOD FRIDAY SCHEDULE REQUIREMENTS & PINCHPOINTS

Catford, Thoma	as Lane to Lock	sbottom,	Locksbottom, P	allant Way to C	atford,	
Pallant Way			Thomas Lane	-		
First departure	no later than C	540.	First departure	no later than 0	525.	
0535 - 0640	Every 30 mini	utes	0520 - 0620	Every 30 mini	utes	
0641 - 0740	Every 20 minu	utes	0621 - 0720	Every 20 minu	utes	
0741 - 2020	Every 15 mini	utes	0721 - 1925	Every 15 minutes		
2021 - 0020	Every 20 mini	utes	1926 - 0005	Every 20 minutes		
Last departure	no earlier than	0015.	Last departure no earlier than 2400.			
<b>Pinchpoints</b>						
Bickley,	0840 - 1100	15 minutes	Downham	0855 - 1055	15 minutes	
Southlands			Health Centre			
Grove						

# 3.3) SUNDAY AND PUBLIC HOLIDAYS (EXCEPT GOOD FRIDAY AND CHRISTMAS DAY) SCHEDULE REQUIREMENTS & PINCHPOINTS

Catford, Thoma	as Lane to Lock	sbottom,	Locksbottom, P	allant Way to C	atford,		
Pallant Way			Thomas Lane				
First departure	no later than C	650.	First departure no later than 0635.				
0645 - 0020	Every 20 minu	utes	0630 - 0005 Every 20 minutes				
Last departure	no earlier than	0015.	Last departure no earlier than 2400.				
Pinchpoints							
Bickley,	0945 - 1145	20 minutes	Downham	1030 - 1130	20 minutes		
Southlands			Health Centre				
Grove							

Tenderers must identify the cost of the Boxing Day element of this service separately.

#### 4) OPERATIONAL CONSIDERATIONS

- 4.1) Route No. 336 can suffer from unpredictable traffic delays in the Catford and Bromley areas particularly during the Mondays to Fridays peak and shopping periods.
- 4.2) Smaller buses are used on the route due to highway constraints between Bickley and Downham.

# 5) ROUTE RECORD, CURRENT PERFORMANCE, QSI BY TIME OF DAY, IBUS MILEAGE & QSI POINTS

- 5.1) ROUTE RECORD As per Busnet printout.
- 5.2) CURRENT PERFORMANCE As per current print out.
- 5.3) QSI BY TIME OF DAY As per current print out.
- 5.4) IBUS MILEAGE & QSI POINTS As per current print out.

## **LONDON BUSES - ROUTE DESCRIPTION**

**ROUTE 336: Catford, Thomas Lane - Locksbottom, Pallant Way** 

**Date of Structural Change:** 20 August 2016. **Date of Service Change:** 20 August 2016.

Reason for Issue: New Tender.

## STREETS TRAVERSED

Towards Locksbottom, Pallant Way: Thomas Lane, Catford Road, Canadian Avenue, Fordmill Road, Brookehowse Road, Southend Lane, Whitefoot Lane, Downderry Road, Churchdown, Downham Way, Rangefield Road, Glenbow Road, Rangefield Road, Southover, Burnt Ash Lane, Plaistow Lane, Cambridge Road, Paxton Road, College Road, Tweedy Road, Mitchell Way, Bromley North Station Forecourt, Tweedy Road, Kentish Way, Elmfield Road, Bromley High Street, Masons Hill, Homesdale Road, Page Heath Villas, The Avenue, Southlands Grove, Southborough Road, Southborough Lane, Turpington Lane, Bromley Common, Hastings Road, Farnborough Common, Crofton Road, Pallant Way.

Towards Catford, Thomas Lane: Pallant Way, Crofton Road, Farnborough Common, Hastings Road, Bromley Common, Turpington Lane, Southborough Lane, Southborough Road, Southlands Grove, The Avenue, Page Heath Villas, Homesdale Road, Masons Hill, Bromley High Street, Elmfield Road, Kentish Way, Widmore Road, East Street, West Street, College Road, Burnt Ash Lane, Southover, Rangefield Road, Glenbow Road, Rangefield Road, Downham Way, Churchdown, Downderry Road, Whitefoot Lane, Southend Lane, Brookehowse Road, Fordmill Road, Canadian Avenue, Bromley Road, Rushey Green, Catford Road, Doggett Road.

## **AUTHORISED STANDS, CURTAILMENT POINTS, & BLIND DESCRIPTIONS**

Please note that only stands, curtailment points, & blind descriptions as detailed in this contractual document may be used.

#### **CATFORD, THOMAS LANE**

Public stand for three buses on east side of Thomas Lane, commencing 25 metres south of the south kerbline of Holbeach Road and extending 25 metres south. Buses proceed from Doggett Road via Holbeach Road and Thomas Lane to stand, departing to Thomas Lane. Set down in Doggett Road, at Stop AA (40089 - Catford Bridge

Station #, Last Stop on LOR: 40089 - Catford Bridge Station #) and pick up in Thomas Lane, at Stop Q (40090 - Thomas Lane, First Stop on LOR: 40090 - Thomas Lane).

AVAILABILITY: At any time.

OPERATING RESTRICTIONS: No more than 2 buses on Route 336 should be

scheduled to stand at any one time.

MEAL RELIEFS: No meal relief vehicles to stand at any time. FERRY VEHICLES: No ferry vehicles to park on stand at any time.

BLIND DISPLAY: Catford Bridge.

OTHER INFORMATION: South East Trains toilet facilities available.

#### DOWNHAM, HEALTH CENTRE (from LOCKSBOTTOM, PALLANT WAY)

Public stand for two buses on south side of Cinderford Way, commencing 1 metre north-east of lamp standard 2 extending 27 metres north-east.

Buses proceed from Churchdown via Cinderford Way to stand, departing via Cinderford Way to Downham Way. Set down in Churchdown (OC605 - Downham Health Centre, Last Stop on LOR: OC605 - Downham Health Centre) and pick up in Downham Way, at Stop DX (26263 - St Barnabas Hall, First Stop on LOR: 26263 - St Barnabas Hall).

AVAILABILITY: At any time.

OPERATING RESTRICTIONS: Unscheduled curtailments only

MEAL RELIEFS: No meal relief vehicles to stand at any time. FERRY VEHICLES: No ferry vehicles to park on stand at any time.

BLIND DISPLAY: Downham.

## PLAISTOW GREEN (from LOCKSBOTTOM, PALLANT WAY)

Public stand for one bus at rear of bus stop cage in Paxton Road, commencing 19 metres west of lamp standard 59-1 extending 19 metres east.

Buses proceed from College Road via Plaistow Lane, Cambridge Road and Paxton Road to stand, departing to Paxton Road. Set down in College Road, at Stop C (9350 - Plaistow Green, Last Stop on LOR: 9350 - Plaistow Green) and pick up in Paxton Road, at Stop D (R0551 - Plaistow Green, First Stop on LOR: R0551 - Plaistow Green).

AVAILABILITY: At any time.

OPERATING RESTRICTIONS: Unscheduled curtailments only

MEAL RELIEFS: No meal relief vehicles to stand at any time. FERRY VEHICLES: No ferry vehicles to park on stand at any time.

BLIND DISPLAY: Plaistow Green.

#### **BROMLEY NORTH STATION**

Private stand in two sections for up to 18 buses in Bus Parking Area on the former goods yard site on west side of Bromley North Station.

#### From Catford, Thomas Lane.

Buses proceed from Tweedy Road via Mitchell Way and Bromley North Bus Stand to stand, departing via Bromley North Bus Stand, Mitchell Way and Tweedy Road to Widmore Road. Set down in Mitchell Way, at Alighting Point (36952 - Bromley North Station #, Last Stop on LOR: 19700 - Hammelton Road) and pick up in Widmore Road, at Stop MA (40105 - Bromley Town Hall, First Stop on LOR: 40105 - Bromley Town Hall).

#### From Locksbottom, Pallant Way.

Buses proceed from West Street via College Road, Tweedy Road, Mitchell Way and Bromley North Bus Stand to stand, departing via Bromley North Bus Stand and Mitchell Way to Bromley North Station Forecourt. Set down in West Street, at Stop G (14459 - West Street, Last Stop on LOR: BP826 - West Street) and pick up in Bromley North Station Forecourt, at Stop D (36953 - Bromley North Station #, First Stop on LOR: 36951 - Bromley North Station #).

AVAILABILITY: At any time.

OPERATING RESTRICTIONS: Unscheduled curtailments only

MEAL RELIEFS: No meal relief vehicles to stand at any time. FERRY VEHICLES: No ferry vehicles to park on stand at any time.

BLIND DISPLAY: Bromley North.

#### **BICKLEY STATION**

#### From Catford, Thomas Lane.

Buses proceed from Southlands Grove via Hawthorne Road, Blackbrook Lane and Oldfield Road departing to Southborough Road. Set down in Southlands Grove, at Stop D (BP692 - Hawthorne Road, Last Stop on LOR: BP692 - Hawthorne Road) and pick up in Southborough Road (BP708 - Lime Close, First Stop on LOR: BP708 - Lime Close).

#### From Locksbottom, Pallant Way.

Buses proceed from Southborough Road via Hawthorne Road, Blackbrook Lane and Oldfield Road departing to Southborough Road. Set down in Southborough Road (BP708 - Lime Close, Last Stop on LOR: BP706 - Park Hill) and pick up in Southborough Road (BP707 - Park Hill, First Stop on LOR: BP707 - Park Hill).

AVAILABILITY: At any time.

OPERATING RESTRICTIONS: Turning Point Only - Buses must not stand

BLIND DISPLAY: Bickley.

#### LOCKSBOTTOM, PALLANT WAY

Public stand for up to 2 buses on south side of Pallant Way (southern arm) adjacent to Sainsbury's car park.

Buses proceed from Pallant Way direct to stand, departing to Pallant Way. Set down in Pallant Way, at Stop HP (37346 - Locksbottom / Pallant Way, Last Stop on LOR: 37346 - Locksbottom / Pallant Way, First Stop on LOR: 37346 - Locksbottom / Pallant Way, First Stop on LOR: 37346 - Locksbottom / Pallant Way).

AVAILABILITY: At any time.

OPERATING RESTRICTIONS: No more than 1 buses on Route 336 should be

scheduled to stand at any one time.

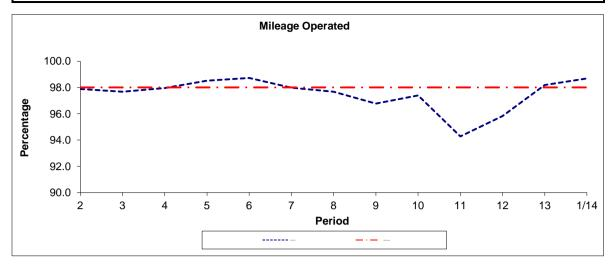
MEAL RELIEFS: No meal relief vehicles to stand at any time. FERRY VEHICLES: No ferry vehicles to park on stand at any time.

BLIND DISPLAY: Locksbottom.

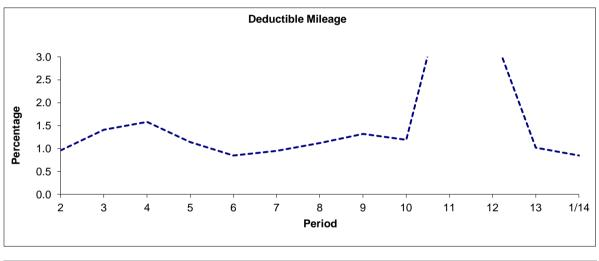
OTHER INFORMATION: Council toilet facilities available 24 hours daily.

# PART B - PERFORMANCE STATISTICS

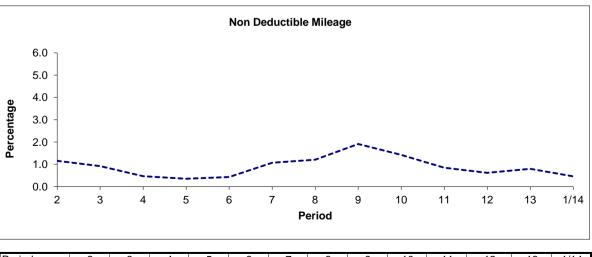
#### Route 336



Period	2	3	4	5	6	7	8	9	10	11	12	13	1/14
2014/2015	97.88	97.67	97.95	98.51	98.72	97.98	97.67	96.77	97.39	94.27	95.82	98.18	98.69
Min Standard	98.00	98.00	98.00	98.00	98.00	98.00	98.00	98.00	98.00	98.00	98.00	98.00	98.00

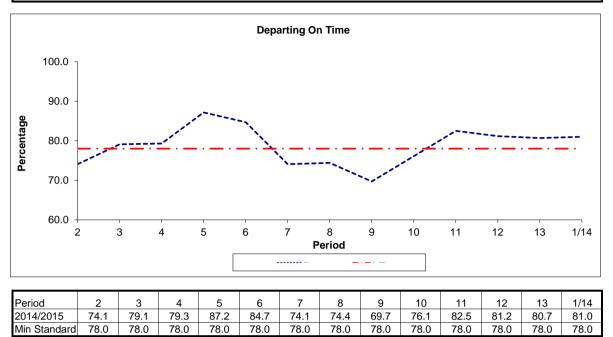


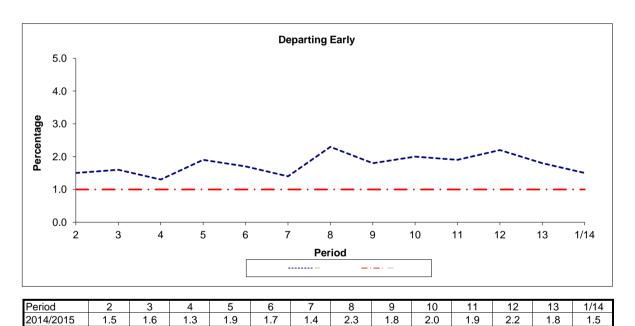
Period	2	3	4	5	6	7	8	9	10	11	12	13	1/14
2014/2015	0.96	1.41	1.58	1.14	0.85	0.95	1.12	1.32	1.19	4.88	3.56	1.02	0.85



Period	2	3	4	5	6	7	8	9	10	11	12	13	1/14
2014/2015	1.16	0.92	0.47	0.35	0.43	1.07	1.21	1.91	1.42	0.85	0.62	0.80	0.46

# PART B - PERFORMANCE STATISTICS Route 336





Note: Reliability is actual performance under full iBus (4 weeks data).

Minimum Standards and Benchmarks are those applicable under the new contract.

1.0

1.0

1.0

1.0

1.0

1.0

1.0

1.0

1.0

1.0

Benchmark

1.0

1.0

1.0

# ROUTE 336 - FULL IBUS RESULTS BY TIME OF DAY QUARTERS 1 TO 4 1415 (01/04/14 - 31/03/15)

#### MONDAY - FRIDAY

				Departing	Non Arrival /	Departing 8 - 2.5 mins	Departing 5 - 15 mins
	Expected			On Time	Not Linked	Early	Late
Time Period	Buses	On AVL (%)	Linked (%)	(%)	(%)	(%)	(%)
0500 - 0700	15,877.	95.7	97.9	90.7	2.1	0.4	6.8
0700 - 1000	34,237.	97.9	96.2	77.5	4.1	1.9	16.4
1000 - 1300	34,794.	97.4	97.1	84.2	3.0	1.2	11.6
1300 - 1600	35,092.	96.6	97.1	77.3	3.1	1.6	18.0
1600 - 1900	34,348.	99.6	95.2	72.1	5.0	2.5	20.4
1900 - 2200	29,588.	98.9	98.5	83.0	1.5	2.0	13.4
2200 - 2400	15,474.	101.2	98.2	83.4	1.9	1.6	13.1
Summary	199,410.	98.1	97.0	78.5	3.5	1.8	16.2

#### **SATURDAY**

Time Period	Expected Buses	On AVL (%)	Linked (%)	Departing On Time (%)	Non Arrival / Not Linked (%)	Departing 8 - 2.5 mins Early (%)	Departing 5 - 15 mins Late (%)
0500 - 0700	2,355.	96.3	97.2	88.9	2.7	0.5	8.0
0700 - 1000	6,647.	97.9	98.1	83.9	2.2	0.6	13.3
1000 - 1300	7,317.	98.6	97.5	81.0	2.6	1.8	14.6
1300 - 1600	7,320.	98.2	96.1	74.0	4.1	2.0	19.9
1600 - 1900	7,581.	98.2	97.7	82.7	2.3	3.1	12.0
1900 - 2200	5,883.	98.0	96.8	74.9	3.1	1.3	20.7
2200 - 2400	3,282.	101.0	97.8	81.6	2.2	1.8	14.4
Summary	40,385.	98.3	97.3	79.4	2.9	1.9	15.8

#### SUNDAY AND BANK HOLIDAYS

				Donarting	Non Arrival /	Departing 8 - 2.5 mins	Departing 5 - 15 mins
	Expected			Departing On Time	Not Linked	Early	Late
		0 41/1 (0/)	1:1 1(0()			,	
Time Period	Buses	On AVL (%)	Linked (%)	(%)	(%)	(%)	(%)
0500 - 0700	481.	98.8	97.5	91.4	2.7	0.4	5.5
0700 - 1000	5,484.	96.7	97.4	88.8	3.6	1.2	6.5
1000 - 1300	5,458.	97.2	96.0	77.8	4.3	1.9	15.9
1300 - 1600	5,410.	97.6	94.2	69.8	6.2	1.8	22.2
1600 - 1900	5,499.	101.0	98.5	85.2	1.5	2.4	10.8
1900 - 2200	5,460.	99.2	98.8	85.1	1.3	1.5	12.1
2200 - 2400	3,653.	100.5	99.0	90.9	1.0	2.3	5.8
Summary	31,445.	98.6	97.2	80.8	3.4	1.9	14.0

#### **ALL DAYS**

						Departing	Departing
				Departing	Non Arrival /	8 - 2.5 mins	5 - 15 mins
	Expected			On Time	Not Linked	Early	Late
Time Period	Buses	On AVL (%)	Linked (%)	(%)	(%)	(%)	(%)
0500 - 0700	18,713.	95.9	97.8	90.5	2.2	0.4	6.9
0700 - 1000	46,368.	97.7	96.6	78.6	3.9	1.8	15.6
1000 - 1300	47,569.	97.6	97.1	83.0	3.1	1.4	12.6
1300 - 1600	47,822.	97.0	96.6	76.0	3.6	1.7	18.7
1600 - 1900	47,428.	99.6	96.0	74.5	4.4	2.5	18.6
1900 - 2200	40,931.	98.8	98.3	82.2	1.7	1.9	14.2
2200 - 2400	22,409.	101.0	98.3	84.2	1.8	1.7	12.3
Summary	271,240.	98.2	97.0	78.9	3.4	1.8	15.9

Metres

Miles

#### TRANCHE 524

Route 336 Service change 31774

40234

14457

19276

3912 BP713

BP734

BP710

BP691

BP695

BP693

BP707 BP714

BP705

19697

BP701

BP700

18198

3924

18201 18202

19029

18942

37346

TB GR

LBOTPW

0.37 0.10

0.17

0.25

0.08

0.17

0.17

0.19

0.16

0.13

0.23

0.14 0.23

0.16

0.12

0.23

0.31

0.13

0.17

0.30

0.21 0.40

0.17

0.28

10.23

Miles

598 164

410

129

276

274

298

206

367

229 374

196

371

501

205

267

478

340 636

271

456

211

16457

Re-routing due to pedestianising East St

BACK DIRECTION

Date	-	29/07/2013	Reaso	n for Iss
SI Points	are highli	ighted		
		OUT DIRECTION		
Timing Point Code	Stop Number	Stop Name	Metres	Miles
CATFTL	40090	Thomas Lane		
	40091	Canadian Avenue / Lewisham Town Hall	291	0.18
	H0088	Hail and Ride Canadian Avenue	72	0.04
	H0111	Hail and Ride Chudleigh Road	356	0.22
	H0098	Hail and Ride Fordmill Road	404	0.25
	H0096	Hail and Ride Brookehowse Road	209	0.13
BELLBR	H0093	Hail and Ride Brookehowse Road	307	0.19
	H0777	Hail and Ride Brookehowse Road	138	0.09
	H0095	Hail and Ride Brookehowse Road	319	0.20
	H0779	Hail and Ride Brookehowse Road	286	0.18
STNDDR	26115	Dunfield Road	171	0.11
	BP1329	Southend Lane / Bromley Road	283	0.18
	BP2057	Whitefoot Lane / Bromley Road	195	0.12
	BP2056	Whitefoot Lane / Forster House	386	0.24
	BP2055	Haddington Road	174	0.11
	H0107	Hail and Ride Downderry Road	332	0.21
	H0133	Hail and Ride Churchdown	209	0.13
	H0132	Hail and Ride Churchdown	227	0.14
DNHMHC	26263	St Barnabas Hall	259	0.16
	26264	Glenbow Road	229	0.14
	BP2054	Keedonwood Road	261	0.16
	BP2053	Rangefield Primary School	265	0.16
	BP2052	Rangefield Road / Valeswood Road	242	0.15
	BP2051	Pontefract Road	239	0.15
RGFDRS	BP2050	Rangefield Road / Southover	346	0.21
	BP2049	Brook Lane	129	0.08
	20403	Park Avenue	418	0.26
	R0551	Plaistow Green	427	0.27
	40237	Morgan Road	275	0.17
	19700	Hammelton Road	244	0.15
BROMNS	36951	Bromley North Station	342	0.21
	BP055	Bromley Civic Centre	370	0.23
	40004	Drambay Link Ctract / The Mall	500	0.23

Bromley High Street / The Mall

romley South Static Cromwell Avenue

Bertha James Day Centre

Homesdale Road

Great Elms Road

Old Homesdale Road

The Lord Homesdale

Tylney Road

The Avenue / Beaconsfield Road

Clarence Road

Hawthorne Road Park Hill

Blenheim Road

Woodside Road

Southborough Library

Turpington Lane Community Centre

Link Way
Bromley Common / Turpington Lane

Oakley Road / Holy Trinity Church

Bromley Bus Garage Hastings Road / Lakeside Drive

Farnborough Park
Locksbottom / St Michael's Church

Locksbottom / Pallant Way

Total Route Mileage - Out Direction

Timing Point Code	Stop Number	Stop Name	Metres	Miles
LBOTPW	37346	Locksbottom / Pallant Way	MOLIOS	MIIIOO
LBOTT W	18943	Locksbottom / St Michael's Church	156	0.10
	19028	Farnborough Park	514	0.32
	18203	Lakeside Drive	391	0.24
TB GR	18200	Bromley Bus Garage	548	0.34
	3923	Bromley Common / Holy Trinity Church	466	0.29
	BP732	Turpington Lane / Bromley Common	391	0.24
	BP699	Link Way	208	0.13
	BP702	Turpington Lane Community Centre	175	0.11
	BP703	Lavender Close	278	0.17
	11752	Southborough Library	239	0.15
	BP704	Woodside Road	227	0.14
	BP715	Blenheim Road	304	0.19
	BP706	Park Hill	225	0.14
	BP708	Lime Close	212	0.13
BICKSG	BP733	Hawthorne Road	246	0.15
	BP694	Clarence Road	211	0.13
	BP696	The Avenue / Beaconsfield Road	364	0.23
	BP697	The Lord Homesdale	288	0.18
	BP711	Old Homesdale Road	433	0.27
	BP712	Great Elms Road	329	0.20
	19277	Bertha James Day Centre	441	0.27
DDOMCC	BP087 14797	Cromwell Avenue	300	0.19
BROMSS	BP041	Bromley South Station Elmfield Road / The Glades	276 374	0.17 0.23
	BP054	Bromley Civic Centre	356	0.23
	40105	Bromley Town Hall	285	0.18
BROMWS	14459	West Street	200	0.10
	40236	Hammelton Road		
	19701	Morgan Road	231	0.14
	9350	Plaistow Green	232	0.14
	20402	Park Avenue	437	0.27
	BP2039	Brook Lane	410	0.25
RGFDRS	BP2040	Rangefield Road / Southover	118	0.07
	BP2041	Burnt Ash Primary School	150	0.09
	BP2042	Pontefract Road	217	0.13
	BP2043	Rangefield Road / Valeswood Road	217	0.13
	BP2044	Rangefield Primary School	180	0.11
	BP2045	Keedonwood Road	341	0.21
	26262	Glenbow Road	272	0.17
DNHMHC	OC605	Downham Health Centre	404	0.25
	H0134	Bonus Pastor School	346	0.21
	H0105	Downderry Road	275	0.17
	BP2046	Haddington Road	104 241	0.06
	BP2047 BP2048	Whitefoot Lane / Forster House Whitefoot Lane / Bromley Road	415	0.15 0.26
	26113	Southend Lane / Bromley Road	180	0.26
STNDDR	26114	Dunfield Road	294	0.11
CHADDI	H0092	Hail and Ride Brookehowse Road	248	0.15
	H0091	Hail and Ride Brookehowse Road	539	0.33
BELLBR	H0094	Hail and Ride Brookehowse Road	204	0.13
	H0090	Hail and Ride Fordmill Road	517	0.32
	H0778	Hail and Ride Canadian Avenue	292	0.18
	1995	Bargery Road	280	0.17
	14625	Bromley Road / Lewisham Town Hall	363	0.23
	110	Catford Road / Lewisham Town Hall	168	0.10
CATFBG	40089	Catford Bridge Station	248	0.15
		Total Route Mileage - Back Direction	16741 Metres	10.40 Miles