7. Service Specification

Route: 347 Contract Reference: QC49404

This Service Specification forms section 7 of the ITT and should be read in conjunction with the ITT document, Version 1 dated 29 September 2011.

You are formally invited to tender for the provision of the bus service detailed below and in accordance with this Service Specification. Tenderers must ensure that a Compliant Tender is submitted and this will only be considered for evaluation if all parts of the Tender documents, as set out in section 11, have been received by the Corporation by the Date of Tender. The Tender must be fully completed in the required format, in accordance with the Instructions to Tenderers. A Compliant Tender must comply fully with the requirements of the Framework Agreement; adhere to the requirements of the Service Specification; and reflect the price of operating the Services with new vehicles.

Route Number	347
Terminus Points	Romford Station and Ockendon Station
Contract Basis	Incentivised
Commencement Date	17 th October 2015
Vehicle Type	45 capacity, single door, single deck, minimum
	8.9m long
Current Maximum Approved	10.7 metres long and 2.4 metres wide
Dimensions	
New Vehicles Mandatory	Yes
Hybrid Price Required	Yes
Sponsored Route	No
Advertising Rights	Operator
Minimum Performance Standard	Departing on Time - No less than 86.00%
Extension Threshold	Departing on Time Threshold - 90.00%
Minimum Operated Mileage	No less than 98.00%
Standard	

The Date of Tender for this ITT is: No later than 12 Noon on Monday 10th November 2014

Tenderers should refer to section 3 of Part A for the Service Specification Explanatory Notes and Appendix B of section 5 for the Example Service Specification of the ITT document.

SERVICE SPECIFICATION

- 1) SERVICE SPEC ROUTE SPECIFICATION INFORMATION
- 2) NOTES
- 3) SCHEDULE REQUIREMENTS
- 4) OPERATIONAL CONSIDERATIONS
- 5) ROUTE RECORD, CURRENT PERFORMANCE, QSI BY TIME OF DAY, IBUS MILEAGE & QSI POINTS

2) NOTES

Proposed Changes:

At this time, no changes are proposed to the existing service for introduction prior to the commencement of the new Route Agreement for Route No. 347.

Tenderers should note that the following alterations (subject to consultation) are proposed as part of this Service Specification for introduction with the new Route Agreement:

45 capacity, single door, single deck, minimum 8.9m long buses are specified.

Requirements for Registration:

The section of Route No. 347 between Ockendon Station and the Thurrock County Boundary at Ockendon Road (near Home Farm Cottage) will need to be registered with the Traffic Commissioner for the Eastern Traffic Area 56 days before the operation commences. The registration should be sent to:

Eastern Traffic Area Office Hillcrest House 386 Harehills Lane LEEDS LS9 6NF

Copies of the registration should be sent to:

Anne Bello
Passenger Transport Unit
Thurrock Council
Civic Offices
New Road
GRAYS
RM 17 6SL

and to:

Bus and Coach Licensing Team, Consultation Delivery TfL Surface Transport 11th Floor, Zone G8 Palestra 197 Blackfriars Road London SE1 8NJ e-mail: lsp@tfl.gov.uk

The cost of this and any future variation to this registration are to be met by the Operator.

2) NOTES - continued

Tenderers should note that if they are supplying an alternative price based on using existing vehicles, these must be refurbished in line with the revised specification dated 1st March 2014. This applies to all contracts awarded from Tranche 471 onwards.

Operators should provide the following prices:

- 1. Annual diesel price based on minimum 5 year contract.
- 2. Annual hybrid price based on minimum 5 year contract.
- 3. Annual hybrid price with upfront payment of capital difference between diesel and hybrid for 5 year contract.

Cash Free Boarding was extended throughout London from 6th July 2014. Submitted tender prices should fully reflect the cost saving accrued from this change. Tenderers should also indicate the approximate additional cost if cash fares were still to be accepted.

3) SCHEDULE REQUIREMENTS

3.1) MONDAY TO FRIDAY SCHEDULE REQUIREMENTS

Romford Station	on to Ockendon Station	Ockendon Station to Romford Station			
1000	One journey	0900	One journey		
1200	One journey	1100	One journey		
1400	One journey	1300	One journey		
1600	One journey	1500	One journey		

3.2) SATURDAY AND GOOD FRIDAY SCHEDULE REQUIREMENTS

Chingford Sta	ition, Stop D to Crooked	Crooked Bi	llet, Sainsbury's to Chingford			
Billet, Sainsbi	ury's	Station, Stop D				
1000	One journey	0900	One journey			
1200	One journey	1100	One journey			
1400	One journey	1300	One journey			
1600	One journey	1500	One journey			

4) OPERATIONAL CONSIDERATIONS

- 4.1) Route No. 347 can suffer from unpredictable traffic delays in the Romford area.
- 4.2) Romford Market, which is held on Wednesdays, Fridays and Saturdays, can lead to traffic delays in the Romford area.
- 4.3) Further developments are progressing in Romford town centre, including the Market Square and the new Asda store at Liberty 2 (located at the junction of Main Road, St. Edwards Way and Mercury Gardens). Over the next 10 years, there should be fairly significant increases in residential and commercial properties within and along the inner ring road. This will affect demand on the route.
- 4.4) Crossrail will connect the City, Canary Wharf, the West End and Heathrow Airport to commuter areas east and west of the capital. Major construction of the railway began in 2010, with services expected to commence in 2018. The construction impacts of Crossrail could affect Route No. 347 and it is anticipated that some passenger demand for Route No. 347 may shift to this line when it opens. Route No. 347 will be reviewed closer to the opening date.
- 5) ROUTE RECORD, CURRENT PERFORMANCE, QSI BY TIME OF DAY, IBUS MILEAGE & QSI POINTS
- 5.1) ROUTE RECORD
 As per Busnet printout.
- 5.2) CURRENT PERFORMANCE As per current print out.
- 5.3) QSI BY TIME OF DAY As per current print out.
- 5.4) IBUS MILEAGE & QSI POINTS
 As per current print out.

LONDON BUSES - ROUTE DESCRIPTION

ROUTE 347: Romford Station - Ockendon Station

Date of Structural Change: 17 October 2015.

Date of Service Change: 17 October 2015.

Reason for Issue: New Tender.

STREETS TRAVERSED

<u>Towards Ockendon Station:</u> Romford Station Forecourt, South Street, Western Road, Mercury Gardens, Main Road Roundabout, Main Road, Gallows Corner, Colchester Road, Whitelands Way, Tesco Access Road, Whitelands Way, Colchester Road, Gubbins Lane, Harold Wood Station Forecourt, Gubbins Lane, Squirrels Heath Road, Shepherds Hill, Hall Lane, Station Road, St Mary's Lane, Clay Tye Road, Ockendon Road, North Road, West Road, Tamarisk Road, Ockendon Station Forecourt.

<u>Towards Romford Station:</u> Ockendon Station Forecourt, Tamarisk Road, West Road, North Road, Ockendon Road, Clay Tye Road, St Mary's Lane, Station Road, Hall Lane, Shepherds Hill, Squirrels Heath Road, Gubbins Lane, Colchester Road, Whitelands Way, Tesco Access Road, Whitelands Way, Colchester Road, Gallows Corner, Main Road, Main Road Roundabout, Mercury Gardens, Western Road, Grimshaw Way, Slaney Road, Chandlers Way, Eastern Road, South Street, Atlanta Boulevard.

AUTHORISED STANDS, CURTAILMENT POINTS, & BLIND DESCRIPTIONS

Please note that only stands, curtailment points, & blind descriptions as detailed in this contractual document may be used.

ROMFORD STATION, ATLANTA BOULEVARD

Private stand for 15 buses in marked bays in Bus Parking Area in Atlanta Boulevard on south side of Romford Station.

Buses proceed from Atlanta Boulevard direct to stand, departing via Atlanta Boulevard to Romford Station Forecourt. Set down in Atlanta Boulevard, at Alighting Point (BP148 - Romford Station #, Last Stop on LOR: BP148 - Romford Station #) and pick up in Romford Station Forecourt, at Stop Z (R0760 - Romford Station #.

AVAILABILITY: At any time. OPERATING RESTRICTIONS: None.

MEAL RELIEFS: No meal relief vehicles to stand at any time. FERRY VEHICLES: No ferry vehicles to park on stand at any time.

BLIND DISPLAY: Romford Station.

UPMINSTER STATION

From Ockendon Station.

Buses proceed from Station Road via Station Approach, Station Turning Circle and Station Approach departing to Station Road. Set down in Station Road, at stop A (25138 - Upminster Station <> #, Last Stop on LOR: 25138 - Upminster Station <> #) and pick up in Station Road, at stop C (34165 - Upminster Station <> # / St Lawrence Road, First Stop on LOR: 34165 - Upminster Station <> # / St Lawrence Road).

From Romford Station.

Buses proceed from Station Road via Station Approach, Station Turning Circle, Station Approach and Station Road departing to Hall Lane. Set down in Station Road, at stop U (25234 - Upminster Station <> #, Last Stop on LOR: 25234 - Upminster Station <> #) and pick up in Hall Lane, at stop W (25233 - Deyncourt Gardens, First Stop on LOR: 25233 - Deyncourt Gardens).

AVAILABILITY: At any time.

OPERATING RESTRICTIONS: Turning Point Only - Buses must not stand

BLIND DISPLAY: Upminster.

OTHER INFORMATION: To be used for emergency curtailments only.

OCKENDON STATION FORECOURT

Private stand for two buses within the forecourt of Ockendon Station.

Buses proceed from Ockendon Station Forecourt direct to stand, departing to Ockendon Station Forecourt. Set down in Ockendon Station Forecourt (BP4369 - Ockendon Station #, Last Stop on LOR: BP4369 - Ockendon Station #) and pick up in Ockendon Station Forecourt (BP4369 - Ockendon Station #, First Stop on LOR: BP4369 - Ockendon Station

AVAILABILITY: At any time.

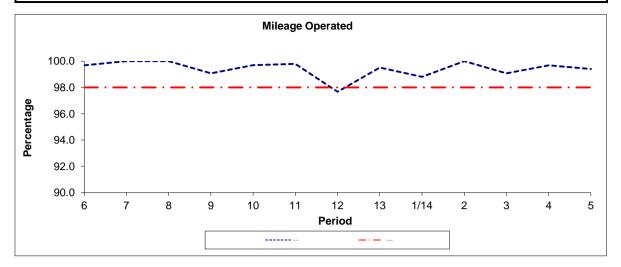
OPERATING RESTRICTIONS: None.

#).

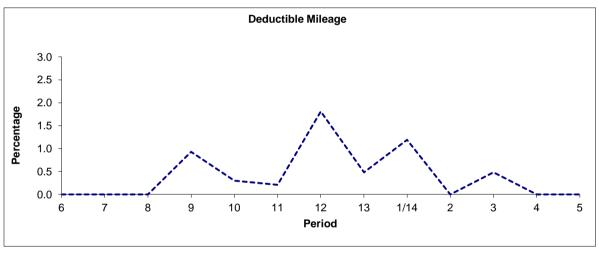
MEAL RELIEFS: No meal relief vehicles to stand at any time. FERRY VEHICLES: No ferry vehicles to park on stand at any time.

BLIND DISPLAY: Ockendon.

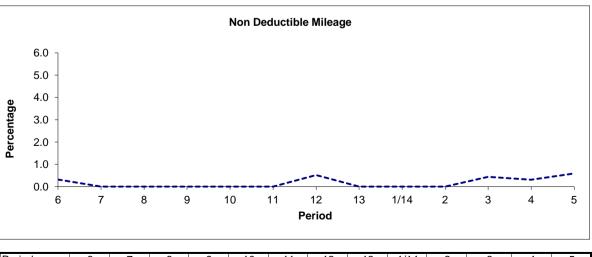
PART B - PERFORMANCE STATISTICS Route 347



Period	6	7	8	9	10	11	12	13	1/14	2	3	4	5
2013/2014	99.68	100.00	100.00	99.07	99.70	99.79	97.67	99.52	98.81	100.00	99.08	99.69	99.41
Min Standard	98.00	98.00	98.00	98.00	98.00	98.00	98.00	98.00	98.00	98.00	98.00	98.00	98.00



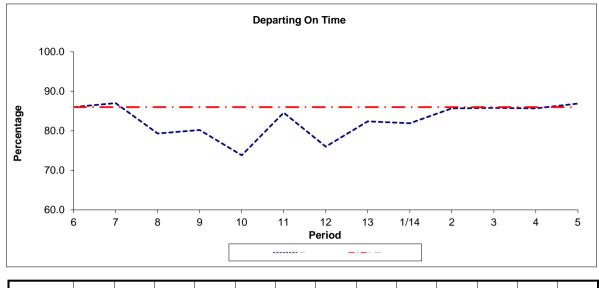
Period	6	7	8	9	10	11	12	13	1/14	2	3	4	5
2013/2014	0.00	0.00	0.00	0.93	0.30	0.21	1.81	0.48	1.19	0.00	0.48	0.00	0.00



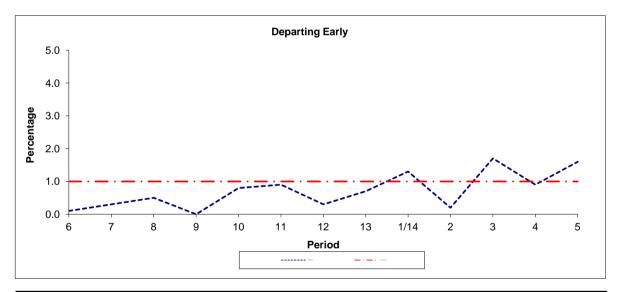
Period	6	7	8	9	10	11	12	13	1/14	2	3	4	5
2013/2014	0.32	0.00	0.00	0.00	0.00	0.00	0.52	0.00	0.00	0.00	0.44	0.31	0.59

Note: Mileage is based on 4 weeks data

PART B - PERFORMANCE STATISTICS Route 347



Period	6	7	8	9	10	11	12	13	1/14	2	3	4	5
2013/2014	86.0	87.0	79.3	80.2	73.8	84.6	76.0	82.4	81.9	85.7	85.8	85.7	86.9
Min Standard	86.0	86.0	86.0	86.0	86.0	86.0	86.0	86.0	86.0	86.0	86.0	86.0	86.0



Period	6	7	8	9	10	11	12	13	1/14	2	3	4	5
2013/2014	0.1	0.3	0.5	0.0	0.8	0.9	0.3	0.7	1.3	0.2	1.7	0.9	1.6
Benchmark	1.0	1.0	1.0	1.0	1.0	1.0	1.0	1.0	1.0	1.0	1.0	1.0	1.0

Note: Reliability is actual performance under full iBus (4 weeks data).

Minimum Standards and Benchmarks are those applicable under the new contract.

ROUTE 347 - FULL IBUS RESULTS BY TIME OF DAY QUARTER 2 13/14 TO QUARTER 1 14/15 (22/06/13 - 20/06/14)

MONDAY - FRIDAY

Time Period	Expected Buses	On AVL (%)	Linked (%)	Departing On Time (%)	Non Arrival / Not Linked (%)	Departing 8 - 2.5 mins Early (%)	Departing 5 - 15 mins Late (%)
0700 - 1000	1,436.	97.0	91.7	76.2	8.3	0.1	15.5
1000 - 1300	4,383.	101.5	98.4	86.7	1.6	0.3	11.3
1300 - 1600	4,414.	97.9	99.3	92.6	0.7	0.4	6.3
1600 - 1900	1,472.	97.6	96.7	74.7	3.4	2.5	19.4
Summary	11,705.	99.1	97.7	85.8	2.3	0.7	11.2

SATURDAY

T. D	Expected	O N/I (0/)	1:1-160	Departing On Time	Non Arrival / Not Linked	Departing 8 - 2.5 mins Early	Departing 5 - 15 mins Late
Time Period	Buses	On AVL (%)	Linked (%)	(%)	(%)	(%)	(%)
0700 - 1000	287.	96.9	94.8	69.4	5.2	0.0	25.3
1000 - 1300	904.	98.5	95.4	71.1	4.5	0.1	24.3
1300 - 1600	907.	99.2	95.3	71.5	5.3	1.1	22.2
1600 - 1900	299.	97.3	97.3	79.4	2.7	0.7	17.3
Summary	2,397.	98.4	95.5	72.1	4.7	0.6	22.7

BANK HOLIDAY (ROUTE DOES NOT OPERATE ON SUNDAYS)

Time Period	Expected Buses	On AVL (%)	Linked (%)	Departing On Time (%)	Non Arrival / Not Linked (%)	Departing 8 - 2.5 mins Early (%)	Departing 5 - 15 mins Late (%)
0700 - 1000	6.	100.0	0.0	0.0	100.0	0.0	0.0
1000 - 1300	18.	100.0	100.0	100.0	0.0	0.0	0.0
1300 - 1600	18.	100.0	100.0	95.0	0.0	5.0	0.0
1600 - 1900	6.	100.0	100.0	100.0	0.0	0.0	0.0
Summary	48.	100.0	87.5	88.5	9.4	2.1	0.0

ALL DAYS

	Expected			Departing On Time	Non Arrival / Not Linked	Departing 8 - 2.5 mins Early	Departing 5 - 15 mins Late
Time Period	Buses	On AVL (%)	Linked (%)	(%)	(%)	(%)	(%)
0700 - 1000	1,729.	97.0	91.9	75.2	8.2	0.1	16.6
1000 - 1300	5,305.	100.9	97.9	83.9	2.1	0.3	13.6
1300 - 1600	5,339.	98.1	98.6	89.2	1.4	0.5	8.9
1600 - 1900	1,777.	97.6	96.8	75.3	3.3	2.3	19.1
Summary	14,150.	99.0	97.3	83.7	2.7	0.7	12.9

Transport for London - QSI points and Live Mileage List

 Route
 347

 Service change
 28719

 Date
 08/08/2011

Reason for Issue

QSI Points are highlighted.

OUT DIRECTION						
iming Point	Stop Number	Stop Name	Metres	Miles		
ROMFSN	R0760	Romford Station				
	34120	Mercury Gardens	650	0.40		
	18468	Romford Police Station	348	0.22		
	2492	Pettits Lane	346	0.21		
	20511	Raphael Park	251	0.16		
	9002	Repton Avenue	276	0.17		
	4348	Links Avenue	517	0.32		
	9003	Castellan Avenue	469	0.29		
	18470	Upper Brentwood Road	261	0.16		
	BP2176	Gallows Corner Retail Park	433	0.27		
GALWTS	BP3510	Gallows Corner / Tesco	749	0.47		
	BP1358	Bampton Road	940	0.58		
	29114	Arundel Road	671	0.42		
HDWDSN	18506	Harold Wood Station	468	0.42		
	BP2379	St Peter's Church	292	0.18		
	BP1918	Gubbins Lane	204	0.13		
	BP4250	Cockabourne Bridge	289	0.13		
	BP4043	Phillida Road	465	0.10		
	BP4494	Pages Lane	311	0.29		
HLLNVC	BP3544	Wylie Veterinary Centre	2266	1.41		
TILLIAVO	BP616	Avon Road	484	0.30		
	25240	Upminster Tithe Barn Museum	388	0.24		
	25238	The Fairway	169	0.24		
	25236	Ingrebourne Gardens	247	0.11		
	25234	Upminster Station	385	0.13		
UPMNSN	34165	Upminster Stn / St Lawrence Road	206	0.24		
OT WINOIN	18407	Corbets Tey Road	211	0.13		
	18409	Tudor Gardens	264	0.16		
	18411	Argyle Gardens	369	0.23		
	25108	Howard Road	295	0.18		
	BP2900	Chester Avenue	465	0.29		
CRNMJR	BP2902	Winchester Avenue	321	0.20		
CITTAVIOL	BP2904	Franks Cottages	809	0.50		
	BP2906	East View Kennels	767	0.48		
	BP2909	Clay Tye Farm	970	0.48		
	BP2909	White Post Farm	597	0.80		
NOCKFL	BP2912	Fen Lane	434	0.37		
	BP3184	Home Farm Cottage	417	0.26		
	BP5063	Grove Farm Cottages	301	0.20		
	BP5498	Grove Farm	260	0.19		
	BP5064	Nelson Road	861	0.16		
	BP5065					
		West Road	253	0.16		
	BP5066 BP4369	Tyssen Place Ockendon Station	179 404	0.11 0.25		
OCKNSN			/11.1/1	11.75		

TOTAL ROUTE MILEAGE - OUT DIRECTION	20262	12.59
	metres	miles

TRANCHE 494

Mileage Update

		BACK DIRECTION		
Timing Point Code	Stop Number	Stop Name	Metres	Miles
OCKNSN	BP4369	Ockendon Station	IVICTI CS	IVIIIES
OCKNON	BP5067	Peartree Close	470	0.20
			470	0.29
	BP5084	Nelson Road / Village Hall	360	0.22
	BP5068	Grove Farm Cottages	1086	0.67
NOOKE	BP4252	Home Farm Cottage	332	0.21
NOCK FL	BP2913	Fen Lane	254	0.16
	BP2911	White Post Farm	383	0.24
	BP2908	Clay Tye Farm	938	0.58
	BP2907	East View Kennels	421	0.26
	BP2905	Wyngray Farm	547	0.34
	BP2903	Franks Cottages	638	0.40
CRNMJR	BP2901	Winchester Avenue	923	0.57
	BP2899	Chester Avenue	212	0.13
	25109	Howard Road	463	0.29
	18412	Argyle Gardens	336	0.21
	18410	Tudor Gardens	268	0.17
	18408	Corbets Tey Road	229	0.14
	25140	Gaynes Road	224	0.14
UPMNSN	25138	Upminster Station	175	0.11
	25233	Deyncourt Gardens	260	0.16
	25235	Ingrebourne Gardens	288	0.18
	25237	The Fairway	274	0.17
	25239	Upminster Tithe Barn Museum	226	0.14
	25241	Avon Road	303	0.19
HLLNVC	BP3545	Wylie Veterinary Centre	459	0.29
	BP4495	Pages Lane	2278	1.42
	BP4042	Phillida Road	319	0.20
	BP4251	Cockabourne Bridge	422	0.26
	BP4371	Gubbins Lane	341	0.21
	20718	St Peter's Church	119	0.07
HDWDSN	29113	Harold Wood Station	430	0.27
	29163	Arundel Road	385	0.24
	BP2183	Bampton Road	778	0.48
GALWTS	BP3510	Gallows Corner / Tesco	711	0.44
	BP2184	Gallows Corner Retail Park	809	0.50
	18469	Upper Brentwood Road	347	0.22
	3542	Castellan Avenue	310	0.19
	3296	Balgores Lane	589	0.37
	3541	Repton Avenue	480	0.30
	20512	Raphael Park	310	0.19
	2491	Pettits Lane	248	0.15
	BP4873	Mercury Gardens	475	0.30
	34119	Western Road	253	0.16
ROMFSN	BP148	Romford Station	616	0.38
TOM OIL	2. 170	Tomora Otation	0.0	0.00
	20289	12.61		
TOTAL	ROUTE MILEAC	GE - BACK DIRECTION	metres	miles
			menes	HIIIES