7. Service Specification

Route: 371

Contract Reference: QC52506

This Service Specification forms section 7 of the ITT and should be read in conjunction with the ITT document, Version 1 dated 29 September 2011.

You are formally invited to tender for the provision of the bus service detailed below and in accordance with this Service Specification. Tenderers must ensure that a Compliant Tender is submitted and this will only be considered for evaluation if all parts of the Tender documents, as set out in section 11, have been received by the Corporation by the Date of Tender. The Tender must be fully completed in the required format, in accordance with the Instructions to Tenderers. A Compliant Tender must comply fully with the requirements of the Framework Agreement; adhere to the requirements of the Service Specification; and reflect the price of operating the Services with new vehicles.

Terminus Points	Kingston, Kingston Hall Road and Richmond, Manor
	Road, Sainsburys
Contract Basis	Incentivised
Commencement Date	2 nd July 2016
Vehicle Type	60 capacity, dual door, single deck, minimum 10.8m
	long
Vehicle Type	87 capacity, dual door, double deck buses
(Schooldays Journeys)	
Current Maximum Approved	10.6 metres long and 2.55 metres wide
Dimensions	
New Vehicles Mandatory	Yes
Hybrid Price Required	Yes
Sponsored Route	No
Advertising Rights	Operator
Minimum Performance Standard	Average Excess Wait Time - No more than 0.90
	minutes
Extension Threshold	Average Excess Wait Time Threshold - 0.85minutes
Minimum Operated Mileage	No less than 98.00%
Standard	

The Date of Tender for this ITT is: No later than 12 Noon on Monday 3rd August 2015

Tenderers should refer to section 3 of Part A for the Service Specification Explanatory Notes and Appendix B of section 5 for the Example Service Specification of the ITT document.

SERVICE SPECIFICATION

- 1) SERVICE SPEC ROUTE SPECIFICATION INFORMATION
- 2) NOTES
- 3) SCHEDULE REQUIREMENTS & PINCHPOINTS
- 4) OPERATIONAL CONSIDERATIONS
- 5) ROUTE RECORD, CURRENT PERFORMANCE, QSI BY TIME OF DAY, IBUS MILEAGE & QSI POINTS

2) NOTES

Proposed Changes:

At this time, no changes are proposed to the existing service for introduction prior to the commencement of the new Route Agreement for Route No. 371.

Tenderers should note that there are no changes proposed as part of this Service Specification for Route No. 371.

Operators should provide the following prices:

- 1. Annual diesel price based on minimum 5 year contract.
- 2. Annual hybrid price based on minimum 5 year contract.
- 3. Annual hybrid price with upfront payment of capital difference between diesel and hybrid for 5 year contract.

3) SCHEDULE REQUIREMENTS & PINCHPOINTS

Kingston, Ki	ngston Hall	Road to	Richmond, Sa	insbury's, Mar	or Road to					
Richmond, Sai	nsbury's, Mano	r Road	Kingston, Kingston Hall Road							
First departure	no later than 0)515.	First departure	no later than 0	525.					
0510 - 0615	Every 15 minu	utes	0520 - 0610	Every 15 minu	utes					
0616 - 0655	Every 10 minu	utes	0611 - 0650	Every 10 minu	utes					
0656 - 1905*	Every 8-9 mi	nutes	0651 - 1900**	Every 8-9 mi	nutes					
	(7 buses per h	nour)		(7 buses per h	nour)					
1906 - 2015	Every 10 minu	utes	1901 - 2000	Every 10 minu	utes					
2016 - 0105	Every 15 minu	utes	2001 - 0105	2001 - 0105 Every 15 minutes						
Last departure	no earlier than	0100.	Last departure	no earlier than	0100.					
Pinchpoints										
Petersham,	0715 - 0915	9 minutes	Ham, Tudor	0710 - 0905	9 minutes					
Dysart Arms	1530 - 1630	9 minutes	Drive	1505 - 1635	9 minutes					
* Ex Kingston	Kingston Hall	Deed the d	anartura at ann	revimetely 07	17 abould					

3.1) MONDAY TO FRIDAY SCHEDULE REQUIREMENTS & PINCHPOINTS

* Ex Kingston, Kingston Hall Road, the departure at approximately 0747 should operate with an 87 capacity, dual door, double deck bus.

** Ex Richmond, Sainsbury's, Manor Road, the departure at approximately 1446 should operate with an 87 capacity, dual door, double deck bus.

3.2) MONDAY TO FRIDAY SCHOOLDAYS SCHEDULE REQUIREMENTS

Ham,	Ashburnham	Road,	Grey	Court	Richm	ond,	Sainsbur	y's, Ma	anor	Ro	ad	to
School	to Richmond	l, Sainst	oury's,	Manor	Ham,	Ash	burnham	Road,	Gr	ey	Co	urt
Road			-		Schoo					•		
1507^	One	journey			0752^	i.	One	journey	/			

^ 87 capacity, dual door, double deck buses are specified to operate these journeys.

The journeys shown in Section 3.2 are specifically designed to meet the start and finish times of Grey Court School in the Richmond area.

3) SCHEDULE REQUIREMENTS & PINCHPOINTS - continued

Kingston, Ki	ngston Hall	Road to	Richmond, Sainsbury's, Manor Road to							
Richmond, Sai	nsbury's, Mano	r Road	Kingston, Kingston Hall Road							
First departure	no later than C)515.	First departure	no later than 0	525.					
0510 - 0615	Every 20 minu	ites	0520 - 0610	Every 20 minu	utes					
0616 - 0755	Every 15 minu	ites	0611 - 0755	Every 15 minu	utes					
0756 - 0855	Every 10 minu	ites	0756 - 0855	Every 10 minu	utes					
0856 - 1805	Every 8-9 mi	nutes	0856 - 1805	1805 Every 8-9 minutes						
	(7 buses per h	nour)		(7 buses per h	nour)					
1806 - 1915	Every 12 minu	utes	1806 - 1915	Every 12 minutes						
1916 - 0105	Every 15 minu	ites	1916 - 0105 Every 15 minutes							
Last departure	no earlier than	0100.	Last departure	no earlier than	0100.					
Pinchpoints										
Petersham,	0925 - 1125	9 minutes	Ham, Tudor	9 minutes						
Dysart Arms			Drive							

3.3) SATURDAY AND GOOD FRIDAY SCHEDULE REQUIREMENTS & PINCHPOINTS

3.4) SUNDAY AND PUBLIC HOLIDAYS (EXCEPT GOOD FRIDAY AND CHRISTMAS DAY) SCHEDULE REQUIREMENTS & PINCHPOINTS

Kingston, Ki	ngston Hall	Road to	Richmond, Sa	insbury's, Mar	or Road to				
Richmond, Sai	nsbury's, Mano	r Road	Kingston, Kingston Hall Road						
First departure	no later than C	625.	First departure	no later than 0	625.				
0620 - 0945	Every 20 minu	ites	0620 - 0925	Every 20 minu	utes				
0946 - 1000	Every 15 minu	ites	0926 - 0955	Every 15 minutes					
1001 - 1800	Every 12 minu	utes	0956 - 1815	Every 12 minu	utes				
1801 - 0105	Every 15 minu	ites	1816 - 0105 Every 15 minutes						
Last departure	no earlier than	0100.	Last departure no earlier than 0100.						
Pinchpoints									
Petersham,	1020 - 1220	12 minutes	Ham, Tudor	1015 - 1215	12 minutes				
Dysart Arms			Drive						

Tenderers must identify the cost of the Boxing Day element of this service separately.

4) OPERATIONAL CONSIDERATIONS

4.1) Route No. 371 can suffer from unpredictable delays in the Kingston area

5) ROUTE RECORD, CURRENT PERFORMANCE, QSI BY TIME OF DAY, IBUS MILEAGE & QSI POINTS

- 5.1) ROUTE RECORD As per Busnet printout.
- 5.2) CURRENT PERFORMANCE As per current print out.
- 5.3) QSI BY TIME OF DAY As per current print out.
- 5.4) IBUS MILEAGE & QSI POINTS As per current print out.

LONDON BUSES - ROUTE DESCRIPTION

ROUTE 371: Kingston Hall Road - Richmond, Manor Road, Sainsburys

Date of Structural Change: 2 July 2016.Date of Service Change: 2 July 2016.Reason for Issue: New tender.

STREETS TRAVERSED

Towards Richmond, Manor Road, Sainsburys: Kingston Hall Road, Kingston High Street, Eden Street, Clarence Street, Cromwell Road, Queen Elizabeth Road, London Road, Park Road, Tudor Drive, Dukes Avenue, Broughton Avenue, Ashburnham Road, Ham Street, Sandy Lane, Petersham Road, Star And Garter Hill, Queen's Road, Marchmont Road, Kings Road, Mount Ararat Road, Church Road, Sheen Road, The Square, Eton Street, Paradise Road, Church Terrace, Wakefield Road, Lewis Road, Red Lion Street, Hill Street, George Street, The Square, The Quadrant, Kew Road, Richmond Circus, Lower Mortlake Road, Manor Circus, Manor Road, Sainsbury's Access Road.

Towards Kingston Hall Road: Sainsbury's Access Road, Manor Road, Manor Circus, Lower Mortlake Road, Richmond Circus, Kew Road, The Quadrant, The Square, Sheen Road, Church Road, Mount Ararat Road, Kings Road, Marchmont Road, Queen's Road, Star And Garter Hill, Petersham Road, Sandy Lane, Ham Street, Ashburnham Road, Broughton Avenue, Dukes Avenue, Tudor Drive, Park Road, London Road, Fairfield North, Wheatfield Way, Clarence Street, Eden Street, Kingston High Street, Kingston Hall Road.

AUTHORISED STANDS, CURTAILMENT POINTS, & BLIND DESCRIPTIONS

Please note that only stands, curtailment points, & blind descriptions as detailed in this contractual document may be used.

KINGSTON, KINGSTON HALL ROAD

Public stand for six buses on north side of Kingston Hall Road commencing 4 metres west of a point opposite alley leading to Kent Road and extending 66 metres west. Buses proceed from Kingston Hall Road direct to stand, departing via Kingston Hall Road and College Roundabout to Kingston Hall Road. Set down in Kingston Hall Road, at Alighting Point (BP1685 - Kingston Hall Road, Last Stop on LOR: BP1685 - Kingston Hall Road) and pick up in Kingston Hall Road, at Stop UK (BP1646 - Kingston Hall Road, First Stop on LOR: BP1646 - Kingston Hall Road).

AVAILABILITY:	At any time.
OPERATING RESTRICTIONS:	No more than 2 buses on Route 371 should be
	scheduled to stand at any one time.
MEAL RELIEFS:	No meal relief vehicles to stand at any time.
FERRY VEHICLES:	No ferry vehicles to park on stand at any time.
BLIND DISPLAY:	Kingston.

HAM, DUKES AVENUE

Public stand for two buses on north side of Dukes Avenue, commencing at lamp standard No 5 extending 20 metres west.

From Kingston Hall Road.

Buses proceed from Dukes Avenue via Dysart Avenue, Lammas Road, Beaufort Road, Riverside Drive and Dukes Avenue to stand, departing to Dukes Avenue. Set down in Dukes Avenue, at Stop V (33735 - Dysart Avenue, Last Stop on LOR: R0167 - Richmond Road) and pick up in Dukes Avenue, at Stop P (33736 - Dysart Avenue, First Stop on LOR: 33736 - Dysart Avenue).

From Richmond, Manor Road, Sainsburys.

Buses proceed from Dukes Avenue direct to stand, departing via Dukes Avenue, Dysart Avenue, Lammas Road, Beaufort Road and Riverside Drive to Broughton Avenue. Set down in Dukes Avenue, at Stop P (33736 - Dysart Avenue, Last Stop on LOR: 33736 - Dysart Avenue) and pick up in Broughton Avenue, at Stop W (33734 - Lock Road, First Stop on LOR: 33734 - Lock Road).

AVAILABILITY:	At any time.
OPERATING RESTRICTIONS:	Unscheduled curtailments only.
MEAL RELIEFS:	No meal relief vehicles to stand at any time.
FERRY VEHICLES:	No ferry vehicles to park on stand at any time.
BLIND DISPLAY:	Ham.

RICHMOND HILL (from Kingston Hall Road)

Public stand for two buses in layby on west side of Queen's Road, adjacent to Black Horse public house. Commencing at entrance to Marshgate Primary School extending 22 metres south.

Buses proceed from Queen's Road via Bus Turning Circle to stand, departing via Bus Turning Circle to Queen's Road. Set down in Queen's Road (35886 - Park Road, Last Stop on LOR: 35886 - Park Road) and pick up in Queen's Road (BP2385 - Park Road, First Stop on LOR: BP2385 - Park Road).

AVAILABILITY:At any time.OPERATING RESTRICTIONS:Unscheduled curtailments onlyMEAL RELIEFS:No meal relief vehicles to stand at any time.FERRY VEHICLES:No ferry vehicles to park on stand at any time.BLIND DISPLAY:Richmond Hill.

RICHMOND STATION (from Kingston Hall Road)

Buses proceed from The Quadrant via Kew Road and Richmond Circus departing to Kew Road. Set down in The Quadrant, at Stop C (16350 - Richmond Station # <>, Last Stop on LOR: 16350 - Richmond Station # <>) and pick up in Kew Road, at Stop D (20703 - Richmond Station <> #, First Stop on LOR: 20703 - Richmond Station <> #).

AVAILABILITY: At any OPERATING RESTRICTIONS: **Turni** BLIND DISPLAY: Richn

At any time. **Turning Point Only - Buses must not stand** Richmond.

RICHMOND, MANOR ROAD, SAINSBURYS

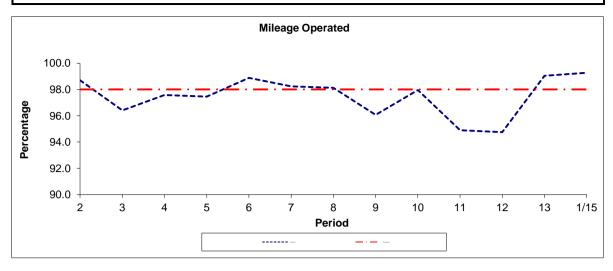
Private stand for one bus on island on east side of car park access road within ground of Sainsbury's Supermarket.

Buses proceed from Sainsbury's Access Road direct to stand, departing to Sainsbury's Access Road. Set down in Sainsbury's Access Road, at Stop SU (BP5362 - Manor Road / Sainsbury's, Last Stop on LOR: BP5362 - Manor Road / Sainsbury's) and pick up in Sainsbury's Access Road, at Stop SU (BP5362 - Manor Road / Sainsbury's, First Stop on LOR: BP5362 - Manor Road / Sainsbury's).

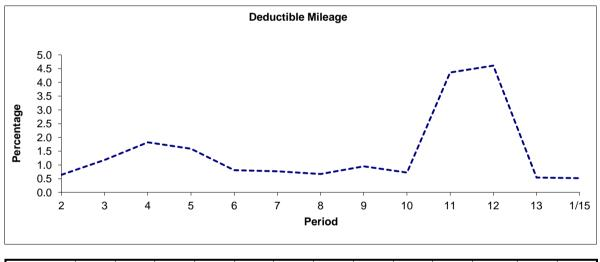
AVAILABILITY:	At any time.
OPERATING RESTRICTIONS:	No more than 2 buses on Route 371 should be
	scheduled to stand at any one time.
MEAL RELIEFS:	No meal relief vehicles to stand at any time.
FERRY VEHICLES:	No ferry vehicles to park on stand at any time.
BLIND DISPLAY:	Richmond, Manor Circus.
OTHER INFORMATION:	Toilet facilities to be confirmed.

PART B - PERFORMANCE STATISTICS

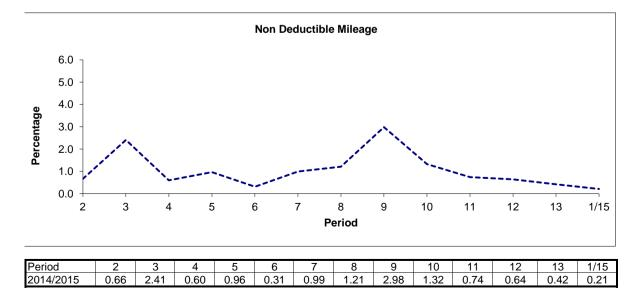
Route 371



Period	2	3	4	5	6	7	8	9	10	11	12	13	1/15
2014/2015	98.70	96.41	97.58	97.45	98.88	98.24	98.12	96.07	97.96	94.90	94.75	99.04	99.27
Min Standard	98.00	98.00	98.00	98.00	98.00	98.00	98.00	98.00	98.00	98.00	98.00	98.00	98.00

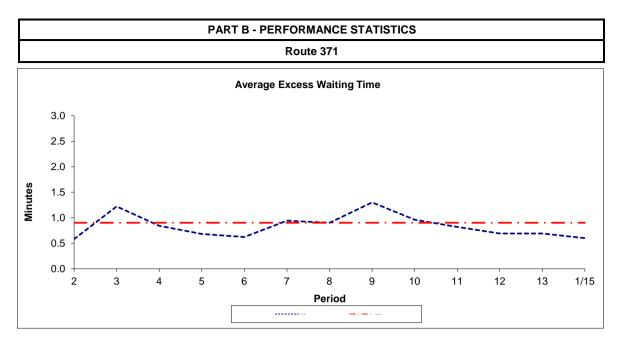


2014/2015 0.64 1.18 1.82 1.59 0.81 0.77 0.67 0.95 0.72 4.36 4.61 0.54 0	Period	2	3	4	5	6	7	8	9	10	11	12	13	1/15
	2014/2015	0.64	1 1 2	1.82	1.59		0/7	0.67	0.95	11/2	4.36	461		0.52

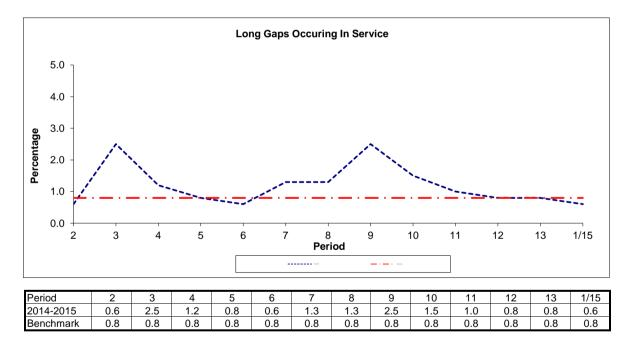


Note : Mileage is based on 4 weeks data

Deductible mileage performance adversely affected by industrial action by drivers in periods 11 and 12.



Period	2	3	4	5	6	7	8	9	10	11	12	13	1/15
2014-2015	0.58	1.22	0.84	0.68	0.62	0.94	0.90	1.30	0.96	0.82	0.69	0.69	0.60
Min Standard	0.90	0.90	0.90	0.90	0.90	0.90	0.90	0.90	0.90	0.90	0.90	0.90	0.90



Note : Reliability is actual performance under full iBus (4 weeks data). Minimum Standards and Benchmarks are those applicable under the new contract.

ROUTE 371 - FULL IBUS RESULTS BY TIME OF DAY QUARTERS 1 TO 4 2014/15 (01/04/14 - 31/03/15)

MONDAY - FRIDAY

Time Period	Expected Buses	On AVL (%)		Excess Waiting Time (EWT) (mins)		Probability of Waiting < 10 mins (%)	Probability of Waiting 10-20 mins (%)	Probability of Waiting 20-30 mins (%)	Probability of Waiting > 30 mins (%)	Long Gaps (%)	Maximum Gap (mins)
0500 - 0700	29,640.	98.8	6.74	0.32	7.07	80.0	19.6	0.4	0.0	0.2	34
0700 - 1000	87,512.	97.6	4.36	0.75	5.11	90.2	9.2	0.5	0.0	1.0	56
1000 - 1300	88,072.	97.2	4.30	0.82	5.13	89.8	9.7	0.4	0.0	1.1	43
1300 - 1600	88,873.	97.1	4.28	1.08	5.37	87.6	11.5	0.8	0.2	1.9	70
1600 - 1900	88,233.	96.3	4.28	1.13	5.41	87.4	11.6	0.9	0.1	2.0	55
1900 - 2200	61,085.	101.0	5.90	0.70	6.60	76.4	22.1	1.2	0.3	0.9	74
2200 - 2400	33,738.	98.8	7.40	0.40	7.80	66.4	32.4	1.1	0.1	0.1	46
Summary	477,153.	97.8	4.69	0.89	5.58	86.1	13.1	0.7	0.1	1.4	74

SATURDAY

Time Period	Expected Buses	On AVL (%)	Scheduled Waiting Time (SWT) (mins)	Excess Waiting Time (EWT) (mins)		Probability of Waiting < 10 mins (%)	Probability of Waiting 10-20 mins (%)	Probability of Waiting 20-30 mins (%)	Probability of Waiting > 30 mins (%)	Long Gaps (%)	Maximum Gap (mins)
0500 - 0700	4,496.	99.6	9.00	0.18	9.17	65.0	33.4	1.5	0.1	1.1	42
0700 - 1000	14,132.	98.4	5.71	0.42	6.13	83.2	16.5	0.3	0.0	0.1	40
1000 - 1300	18,384.	97.5	4.32	0.74	5.06	90.3	9.2	0.4	0.1	1.0	40
1300 - 1600	18,494.	96.7	4.30	1.10	5.40	87.1	12.0	0.8	0.1	1.9	49
1600 - 1900	17,310.	98.3	4.54	0.97	5.52	86.3	12.7	0.8	0.1	1.5	63
1900 - 2200	11,121.	99.3	6.96	0.63	7.59	68.2	29.9	1.8	0.2	0.4	45
2200 - 2400	7,082.	97.9	7.39	0.43	7.83	66.0	33.0	0.9	0.1	0.1	39
Summary	91,019.	98.0	5.10	0.80	5.90	83.4	15.7	0.8	0.1	1.1	63

SUNDAY AND BANK HOLIDAYS

Time Period	Expected Buses	On AVL (%)		Excess Waiting Time (EWT) (mins)		Probability of Waiting < 10 mins (%)	Probability of Waiting 10-20 mins (%)	Probability of Waiting 20-30 mins (%)	Probability of Waiting > 30 mins (%)	Long Gaps (%)	Maximum Gap (mins)
0500 - 0700	1,465.	102.7	9.94	-0.20	9.75	76.0	21.9	2.0	0.1	5.1	33
0700 - 1000	8,836.	100.1	9.88	0.14	10.02	53.0	41.9	4.8	0.3	0.0	48
1000 - 1300	14,430.	98.8	6.18	0.50	6.68	78.5	20.5	0.9	0.1	0.3	38
1300 - 1600	14,626.	98.6	5.95	0.90	6.85	76.5	21.6	1.7	0.3	0.9	47
1600 - 1900	14,130.	100.1	6.18	0.59	6.77	75.7	23.3	0.9	0.1	0.3	42
1900 - 2200	11,945.	99.0	7.36	0.41	7.77	66.6	32.2	1.1	0.1	0.1	52
2200 - 2400	7,835.	100.2	7.48	0.28	7.77	66.5	32.6	0.8	0.1	0.1	36
Summary	73,267.	99.4	6.77	0.55	7.32	72.5	25.9	1.5	0.1	0.4	52

ALL DAYS

Time Period	Expected Buses	On AVL (%)	Scheduled Waiting Time (SWT) (mins)	Excess Waiting Time (EWT) (mins)		Probability of Waiting < 10 mins (%)	Probability of Waiting 10-20 mins (%)	Probability of Waiting 20-30 mins (%)	Probability of Waiting > 30 mins (%)	Long Gaps (%)	Maximum Gap (mins)
0500 - 0700	35,601.	99.1	7.11	0.29	7.40	78.2	21.2	0.6	0.0	0.5	42
0700 - 1000	110,480.	97.9	4.74	0.69	5.43	87.9	11.4	0.7	0.1	0.9	56
1000 - 1300	120,886.	97.4	4.52	0.77	5.29	88.6	10.8	0.5	0.1	1.0	43
1300 - 1600	121,993.	97.2	4.46	1.07	5.53	86.3	12.6	0.9	0.2	1.8	70
1600 - 1900	119,673.	97.0	4.49	1.06	5.55	86.2	12.8	0.9	0.1	1.8	63
1900 - 2200	84,151.	100.5	6.20	0.66	6.86	74.3	24.2	1.3	0.3	0.8	74
2200 - 2400	48,655.	98.9	7.41	0.39	7.80	66.4	32.5	1.0	0.1	0.1	46
Summary	641,439.	98.0	4.94	0.85	5.78	84.5	14.6	0.8	0.1	1.2	74

641,439.

Route	371							
Service change	15443	Reason for Issue						
Date	15 February 2011							
QSI Points are highlighted								
	OUT DIRECTION							

		OUT DIRECTION		
Timing Point Code	Stop Number	Stop Name	Metres	Miles
KINGKH S	KINGKH S	STON, KINGSTON HALL RO	DAD	
KINGKH	BP1646	Kingston Hall Road	0	0.00
	BP496	Guildhall	307	0.19
	R0700	Eden Street	420	0.26
KINGCB	BP1094	Cromwell Road Bus Station	341	0.21
	BP272	Tiffin School / London Road	414	0.26
NORBCH	19542	Norbiton Church	210	0.13
	BP5304	Gordon Road	350	0.22
	36894	Audric Close	277	0.17
	37293	Alexandra Road	392	0.24
KGRDPR	25361	Bockhampton Road	326	0.20
	25359	Latchmere Road	294	0.18
	25357	Wingfield Road	225	0.14
	25355	Latchmere Lane	181	0.11
	25353	The Cardinal	338	0.21
HAM TD	25352	Barnfield Avenue	286	0.18
	R0167	Richmond Road	479	0.30
	33735	Dysart Avenue	322	0.20
	33734	Lock Road	382	0.24
	33730	Mariner Gardens	319	0.20
HAM AG	R0897	Ashburnham Road	423	0.26
	33727	Ham Street	366	0.23
	33737	Clifford Road	534	0.33
	15714	Petersham / Fox & Duck	544	0.34
PETEDA	573	The Dysart	423	0.26
RHILSG	35978	American University	612	0.38
	35885	Chisholm Road	234	0.15
	35886	Park Road	353	0.22
	35887	Marchmont Road	247	0.15
RICHKR	35906	King's Road	236	0.15
	35882	St. Matthias Church	278	0.17
	35880	The Vineyard	268	0.17
	35878	Meadows Hall	220	0.14
	1751	Eton Street	370	0.23
RICHBS	36782	Richmond Bus Station	468	0.29
	29982	George Street	339	0.21
RICHSN	16350	The Quadrant		
	16239	Richmond Circus		
	16242	Sheendale Road	212	0.13
	9347	Manor Circus	317	0.20
RICHSY	BP5362	Manor Road / Sainsburys	351	0.22
RICHSY S	RICHSY S	mond, Manor Road, Sainsb	0	0.00
TOTAL R		GE - OUT DIRECTION	13473	8.37
			metres	miles

Extension to Richmond, Manor Road Sainsbury's

BACK DIRECTION							
Timing Point	Stop						
Code	Number	Stop Name	Metres	Miles			
RICHSY S RICHSY	RICHSY S BP5362	hmond, Manor Road, Sainsbur Manor Road / Sainsburys	ys O	0.00			
RICHOT	FW54	anor Road / North Sheen Stati	127	0.00			
	R0293	Manor Circus	239	0.08			
	16241	Sheendale Road	239	0.13			
	16240	Richmond Circus	363	0.13			
DICUEN			303	0.23			
RICHSN	20703	Richmond Station					
	16351	The Quadrant	170				
	4506	Eton Street	170	0.11			
	35877	Meadows Hall	329	0.20			
	35879	The Vineyard	223	0.14			
	35881	St. Matthias Church	276	0.17			
RICHKR	BP2383	Kings Road	301	0.19			
	BP2384	Marchmont Road	224	0.14			
	BP2385	Park Road	262	0.16			
	BP2386	Cambrian Road	237	0.15			
RHILSG	BP2387	American University	260	0.16			
PETEDA	578	The Dysart	709	0.44			
	15715	Sandpits Road	522	0.32			
	33738	Clifford Road	427	0.27			
	33728	Ham Street	625	0.39			
HAM AG	33729	Ashburnham Road	318	0.20			
	33731	Mariner Gardens	487	0.30			
	33733	Lock Road	335	0.21			
	33736	Dysart Avenue	250	0.16			
	BP5796	Northweald Lane					
	25349	Richmond Road					
HAM TD	25351	Barnfield Avenue	406	0.25			
	25354	The Cardinal	305	0.19			
	25356	Latchmere Lane	152	0.09			
	25358	Wingfield Road	319	0.20			
	25360	Kelvedon Close	309	0.19			
KGRDPR	BP035	Kings Road	251	0.16			
	BP034	Alexandra Road	281	0.17			
	BP036	Brunswick Road	282	0.18			
	4479	Manor Gate Road	248	0.15			
	BP5305	Gordon Road	242	0.15			
NORBCH	R0277	Norbiton Church	243	0.15			
	BP387	Tiffin School / London Road	171	0.11			
	R0701	Eden Street	540	0.34			
	BP488	St James's Road	252	0.16			
	BP479	Guildhall	138	0.09			
	BP1685	Kingston Hall Road	239	0.15			
KINGKH S	KINGKH S	•	0	0.00			
	0		12308	7.65			
TOTAL R	OUTE MILEA	AGE - BACK DIRECTION	metres	miles			

TRANCHE 525