7. Service Specification

Route: 428 QC 43402

This Service Specification forms section 7 of the ITT and should be read in conjunction with the ITT document, Version 1 dated 29 September 2011.

You are formally invited to tender for the provision of the bus service detailed below and in accordance with this Service Specification. Tenderers must ensure that a Compliant Tender is submitted and this will only be considered for evaluation if all parts of the Tender documents, as set out in section 11, have been received by the Corporation by the Date of Tender. The Tender must be fully completed in the required format, in accordance with the Instructions to Tenderers. A Compliant Tender must comply fully with the requirements of the Framework Agreement; adhere to the requirements of the Service Specification; and reflect the price of operating the Services with new vehicles.

Terminus Points	Erith, Bexley Road/Cross Street to Bluewater Bus
	Station
Contract Basis	Incentivised
Commencement Date	25 th January 2014
Vehicle Type	60 capacity, dual door, single deck, minimum 10.8m
	long
Current Maximum Approved	10.8 metres long and 2.5 metres wide
Dimensions	
New Vehicles Mandatory	Yes
Hybrid Price Required	Yes
Sponsored Route	No
Advertising Rights	Operator
Minimum Performance Standard	Departing on Time - No less than 86.00%
Extension Threshold	Departing on Time Threshold – 90.00
Minimum Operated Mileage	No less than 98.00%
Standard	

The Date of Tender for this ITT is: No later than 12 Noon on Monday 11th February 2013

Tenderers should refer to section 3 of Part A for the Service Specification Explanatory Notes and Appendix B of section 5 for the Example Service Specification of the ITT document.

SERVICE SPECIFICATION

- 1) SERVICE SPEC ROUTE SPECIFICATION INFORMATION
- 2) NOTES
- 3) SCHEDULE REQUIREMENTS & PINCHPOINTS
- 4) OPERATIONAL CONSIDERATIONS
- 5) ROUTE RECORD, CURRENT PERFORMANCE, QSI BY TIME OF DAY, IBUS MILEAGE & QSI POINTS

2) NOTES

Proposed Changes:

At this time, no changes are proposed to the existing service for introduction prior to the commencement of the new Route Agreement for Route No. 428.

Tenderers should note that the following alterations (subject to consultation) are proposed as part of this Service Specification for introduction with the new Route Agreement:

- An annual temporary special Saturday schedule, operating from Saturday 1
 December up to and including 22 December 2012 incorporating additional
 running time added to mitigate traffic at Bluewater.
- The Boxing Day service should match the Sunday service.
- Tenderers must identify the cost of the Boxing Day element of this service separately.

Requirements for Registration:

The section of Route No. 428 between Bluewater Bus Station and the Kent County Boundary at the junction of Crayford Road and Whitehill Road will need to be registered with the Traffic Commissioner for the South Eastern and Metropolitan Traffic Area 56 days before the operation commences. The registration should be sent to:

The South Eastern and Metropolitan Traffic Area Office Hillcrest House 386 Harehills Lane LEEDS LS9 6NF

Copies of the registration should be sent to:

Local Bus Planner Transport Integration Kent County Council Gibson Drive, Kings Hill, West Malling, Kent, ME19 4QG

and to:

Bus and Coach Licensing Manager, Consultation Delivery TfL Surface Transport 11th Floor, Zone G8 Palestra 197 Blackfriars Road London SE1 8NJ

e-mail: lsp@tfl.gov.uk

The cost of this and any future variation to this registration are to be met by the Operator.

3) SCHEDULE REQUIREMENTS & PINCHPOINTS

3.1) MONDAY TO FRIDAY SCHEDULE REQUIREMENTS & PINCHPOINTS

Erith, Bexley R	oad/Cross Stre	eet to	Bluewater Bus	Station to Erith	, Bexley			
Bluewater Bus	Station		Road/Cross Street					
First departure	no later than 0)525.	First departure no later than 0500.					
0520 - 0625	Every 30 mini	utes	0455 - 0630	Every 30 mini	utes			
0626 - 1855	Every 15 mini	utes	0631 - 1915	Every 15 mini	utes			
1856 - 2400	Every 30 mini	utes	1916 - 2340	Every 30 minutes				
Last departure	no earlier than	2355.	Last departure	no earlier than	2335.			
Pinchpoints								
Dartford	0705 - 0905	15 minutes	Crayford,	0705 - 0905	15 minutes			
Station,	1525 - 1655	15 minutes	Roman Way,	1530 - 1645	15 minutes			
Home			Sainsburys					
Gardens								

3.2) MONDAY TO FRIDAY SCHOOLDAYS SCHEDULE REQUIREMENTS

Erith, Bexley F	Road/Cross Street to	Crayford, Roma	an Way, Sainsburys to		
Crayford, Post	Office	Erith, Bexley Road/Cross Street			
0738	One journey	1525	One journey		

The journeys shown in Section 3.2 are specifically designed to meet the start and finish times of Haberdashers' Aske Academy school in the Crayford area.

3.3) SATURDAY AND GOOD FRIDAY SCHEDULE REQUIREMENTS & PINCHPOINTS

Erith, Bexley R	Road/Cross Stre	et to	Bluewater Bus	Station to Erith	, Bexley		
Bluewater Bus	Station		Road/Cross Street				
First departure	no later than 0)525.	First departure no later than 0500.				
0520 - 0725	Every 30 minu	utes	0455 - 0800	Every 30 minu	utes		
0726 - 1855	Every 15 minu	utes	0801 - 1915	Every 15 mini	utes		
1856 - 2400	Every 30 mini	utes	1916 - 2340	Every 30 mini	utes		
Last departure	no earlier than	2355.	Last departure	no earlier than	2335.		
Pinchpoints							
Dartford	0905 - 1105	15 minutes	Crayford,	0920 -	15 minutes		
Station,			Roman Way,	11205			
Home			Sainsburys				
Gardens							

3) SCHEDULE REQUIREMENTS & PINCHPOINTS - continued

3.4) SUNDAY AND PUBLIC HOLIDAY SCHEDULE REQUIREMENTS & PINCHPOINTS

Erith, Bexley R	oad/Cross Stre	eet to	Bluewater Bus	Station to Erith	, Bexley			
Bluewater Bus	Station		Road/Cross Street					
First departure	no later than 0	655.	First departure	no later than 0	610.			
0650 - 2400	Every 30 mini	utes	0605 - 2340	Every 30 mini	utes			
Last departure	no earlier than	2355.	Last departure no earlier than 2335.					
Pinchpoints								
Dartford	1020 - 1150	30 minutes	Crayford,	1035 - 1205	30 minutes			
Station,			Roman Way,					
Home			Sainsburys					
Gardens			_					

Tenderers must identify the cost of the Boxing Day element of this service separately.

4) OPERATIONAL CONSIDERATIONS

- 4.1) Route No. 428 can suffer unpredictable traffic delays in the Dartford and Bluewater Shopping Centre areas.
- 4.2) Congestion around Bluewater can be particularly heavy in the Christmas shopping period, and tenderers are invited to submit separate proposals to improve control and/or schedule robustness in that period.

5) ROUTE RECORD, CURRENT PERFORMANCE, QSI BY TIME OF DAY, IBUS MILEAGE & QSI POINTS

- 5.1) ROUTE RECORD
 As per Busnet Printout.
- 5.2) CURRENT PERFORMANCE As per current print out.
- 5.3) QSI BY TIME OF DAY As per current print out.
- 5.4) IBUS MILEAGE & QSI POINTS As per current print out.

LONDON BUSES - ROUTE DESCRIPTION

ROUTE 428: Erith, Bexley Road - Bluewater, Shopping Centre

Date of Structural Change: 25 January 2014. **Date of Service Change:** 25 January 2014.

Reason for Issue: New contract.

STREETS TRAVERSED

Towards Bluewater, Shopping Centre: Bexley Road, Queens Road, South Road, Northend Road, Bridge Road, Whitehall Lane, Howbury Lane, Thames Road, Crayford Way, Crayford Road, Dartford Road, West Hill, Highfield Road North, Westgate Road, Home Gardens, East Hill, The Brent, Watling Street, Darenth Wood Road, Private Road In Darent Valley Hospital Grounds, Darenth Wood Road, Watling Street, Bean Lane, Watling Street, Bean Lane, St Clements Way, Bluewater Parkway, Lime Tree Avenue, Bluewater Access Road, Bluewater Bus Station.

Towards Erith, Bexley Road: Bluewater Bus Station, Bluewater Access Road, Bluewater Parkway, St Clements Way, St Clements Way Slip Road, Watling Street, Darenth Wood Road, Private Road In Darent Valley Hospital Grounds, Darenth Wood Road, Watling Street, The Brent, East Hill, Overy Liberty, Dartford High Street, Market Street, Market Street (North Side), Market Street, Lowfield Street, Instone Road, Highfield Road, West Hill, Dartford Road, Crayford Road, Roman Way, London Road, Crayford Way, Thames Road, Howbury Lane, Whitehall Lane, Bridge Road, Northend Road, Perry Street Roundabout, Northend Road, South Road, Queens Road, James Watt Way, Erith High Street, Pier Road, Colebrook Street, Wharfside Close, Bexley Road.

AUTHORISED STANDS, CURTAILMENT POINTS, & BLIND DESCRIPTIONS

Please note that only stands, curtailment points, & blind descriptions as detailed in this contractual document may be used.

ERITH, BEXLEY ROAD

Private stand for up to 3 buses in lay-bay on south side of Bexley Road commencing level with steps to Shopping Centre and extending approximately 30 metres eastwards. Buses proceed from Bexley Road direct to stand, departing to Bexley Road. Set down in Bexley Road, at Alighting Point (BP2250 - Erith Town Centre / Riverside, Last Stop on LOR: BP2250 - Erith Town Centre / Riverside) and pick up in Bexley Road, at Stop G (BP2114 - Erith Town Centre / Cross Street, First Stop on LOR: BP2114 - Erith Town Centre / Cross Street).

AVAILABILITY: At any time.

OPERATING RESTRICTIONS: No more than 2 buses on Route 428 should be

scheduled to stand at any one time.

MEAL RELIEFS: No meal relief vehicles to stand at any time. FERRY VEHICLES: No ferry vehicles to park on stand at any time.

BLIND DISPLAY: Erith.

SLADE GREEN (from BLUEWATER, SHOPPING CENTRE)

Buses proceed from Howbury Lane via Whitehall Lane, Bridge Road, Northend Road and Perry Street Roundabout departing to Thames Road. Set down in Howbury Lane, at Stop C (21598 - Howbury Lane / Slade Green Station, Last Stop on LOR: 21598 - Howbury Lane / Slade Green Station) and pick up in Thames Road (21601 - Shearwood Crescent, First Stop on LOR: 21601 - Shearwood Crescent).

AVAILABILITY: At any time.

OPERATING RESTRICTIONS: Turning Point Only - Buses must not stand

BLIND DISPLAY: Slade Green.

CRAYFORD, ROMAN WAY (from Erith, Bexley Road)

Public stand for one bus on south east side of Roman Way (formerly Stadium Road), in rear of bay alongside Sainsbury's car park, commencing at a point 85 metres south west of the centre line of Crayford Road.

Buses proceed from Roman Way direct to stand, departing to Roman Way. Set down in Roman Way, at Alighting Point (R0075 - Crayford Bridge / Sainsbury's and pick up in Roman Way, at Stop N (37371 - Crayford Bridge / Sainsbury's, First Stop on LOR: 37371 - Crayford Bridge / Sainsbury's).

AVAILABILITY: At any time.

OPERATING RESTRICTIONS: Unscheduled curtailments only.

MEAL RELIEFS: No meal relief vehicles to stand at any time. FERRY VEHICLES: No ferry vehicles to park on stand at any time.

BLIND DISPLAY: Crayford.

CRAYFORD, ROMAN WAY (from BLUEWATER, SHOPPING CENTRE)

Public stand for one bus on south east side of Roman Way (formerly Stadium Road), in rear of bay alongside Sainsbury's car park, commencing at a point 85 metres south west of the centre line of Crayford Road.

Buses proceed from Roman Way direct to stand, departing via Roman Way and London Road to Crayford Road. Set down in Roman Way (R0075 - Crayford Bridge / Sainsbury's, Last Stop on LOR: 37371 - Crayford Bridge / Sainsbury's) and pick up in Crayford Road, at Stop D (28236 - Crayford Bridge, First Stop on LOR: 28236 - Crayford Bridge).

AVAILABILITY: At any time.

OPERATING RESTRICTIONS: Unscheduled curtailments only

MEAL RELIEFS: No meal relief vehicles to stand at any time. FERRY VEHICLES: No ferry vehicles to park on stand at any time.

BLIND DISPLAY: Crayford.

DARTFORD, HOME GARDENS (from Erith, Bexley Road)

Public stand for one bus on north side of Home Gardens, between bus stops C and D. Buses proceed from Home Gardens direct to stand, departing via Home Gardens, East Hill, Dartford High Street and Market Street to Market Street (North Side). Set down in Home Gardens, at Stop D (BP3355 - Dartford Station #, Last Stop on LOR: BP3355 - Dartford Station #) and pick up in Market Street (north Side), at Stop L (BP3354 - Market Street, First Stop on LOR: BP3354 - Market Street).

AVAILABILITY: At any time.

OPERATING RESTRICTIONS: Unscheduled curtailments only.

MEAL RELIEFS: No meal relief vehicles to stand at any time. FERRY VEHICLES: No ferry vehicles to park on stand at any time.

BLIND DISPLAY: Dartford.

DARTFORD, INSTONE ROAD (from BLUEWATER, SHOPPING CENTRE)

Buses proceed from Instone Road via Highfield Road, Highfield Road North and Westgate Road departing to Home Gardens. Set down in Instone Road, at Stop R (BP3357 - Instone Road, Last Stop on LOR: BP3357 - Instone Road) and pick up in Home Gardens, at Stop D (BP3355 - Dartford Station #, First Stop on LOR: BP3355 - Dartford Station #).

AVAILABILITY: At any time.

OPERATING RESTRICTIONS: Turning Point Only - Buses must not stand

BLIND DISPLAY: Dartford.

DARENTH VALLEY HOSPITAL (from Erith, Bexley Road)

Buses proceed from Private Road In Darent Valley Hospital Grounds departing to Private Road In Darent Valley Hospital Grounds. Set down in Private Road In Darent Valley Hospital Grounds (OC738 - Darent Valley Hospital, Last Stop on LOR: OC738 - Darent Valley Hospital) and pick up in Private Road In Darent Valley Hospital Grounds (OC739 - Darent Valley Hospital, First Stop on LOR: OC739 - Darent Valley Hospital).

AVAILABILITY: At any time.

OPERATING RESTRICTIONS: Turning Point Only - Buses must not stand

BLIND DISPLAY: Darenth Valley Hospital.

BLUEWATER BUS STATION

Private stand for eight buses shared with Kent County Council and Arriva commercial services in centre of bus station in Bluewater Bus Station.

Buses proceed from Bluewater Bus Station direct to stand, departing to Bluewater Bus Station. Set down in Bluewater Bus Station, at Stop 7 (OC741 - Bluewater Shopping Centre, Last Stop on LOR: OC741 - Bluewater Shopping Centre) and pick up in Bluewater Bus Station, at Stop 9 (OC737 - Bluewater Shopping Centre, First Stop on LOR: OC737 - Bluewater Shopping Centre).

AVAILABILITY: At any time.

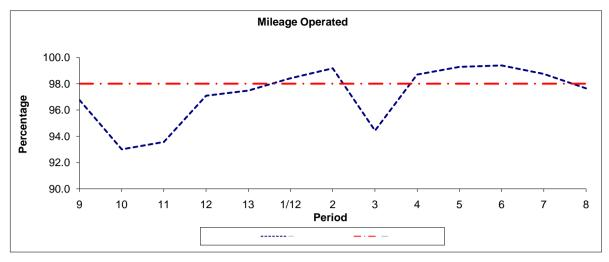
OPERATING RESTRICTIONS: No more than 2 buses on Route 428 should be

scheduled to stand at any one time.

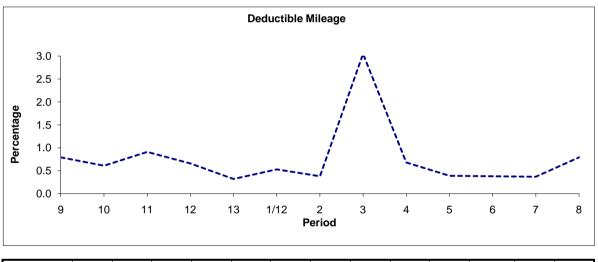
MEAL RELIEFS: No meal relief vehicles to stand at any time. FERRY VEHICLES: No ferry vehicles to park on stand at any time.

BLIND DISPLAY: Bluewater.

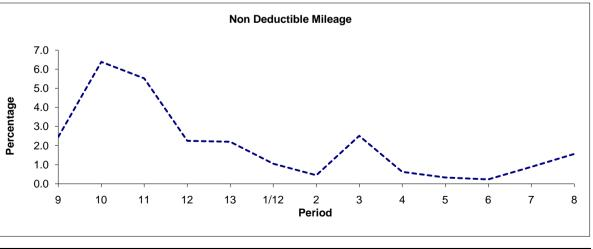
PART B - PERFORMANCE STATISTICS Route 428



Period	9	10	11	12	13	1/12	2	3	4	5	6	7	8
2011/2012	96.76	93.01	93.57	97.09	97.48	98.42	99.17	94.44	98.70	99.28	99.39	98.75	97.65
Min Standard	98.00	98.00	98.00	98.00	98.00	98.00	98.00	98.00	98.00	98.00	98.00	98.00	98.00



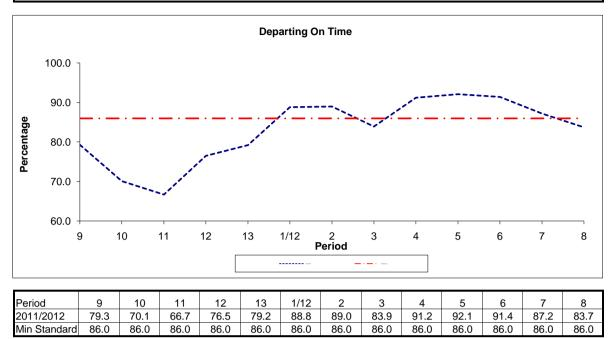
Period	9	10	11	12	13	1/12	2	3	4	5	6	7	8
2011/2012	0.79	0.61	0.91	0.66	0.32	0.53	0.38	3.05	0.68	0.39	0.38	0.37	0.79

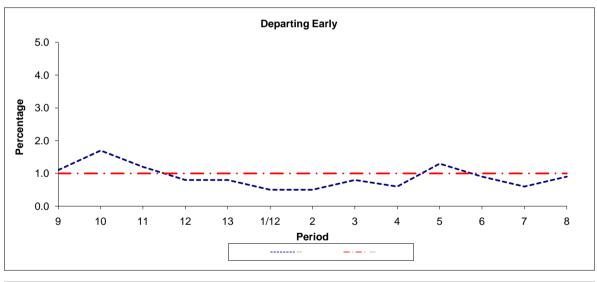


Period	9	10	11	12	13	1/12	2	3	4	5	6	7	8
2011/2012	2.45	6.38	5.52	2.25	2.20	1.05	0.45	2.51	0.62	0.33	0.23	0.88	1.56

Note: Mileage is based on 4 weeks data Performance affected by industrial action in p3 2012/13.

PART B - PERFORMANCE STATISTICS Route 428





Period	9	10	11	12	13	1/12	2	3	4	5	6	7	8
2011/2012	1.1	1.7	1.2	8.0	0.8	0.5	0.5	0.8	0.6	1.3	0.9	0.6	0.9
Benchmark	1.0	1.0	1.0	1.0	1.0	1.0	1.0	1.0	1.0	1.0	1.0	1.0	1.0

Note: Reliability is actual performance under full iBus (4 weeks data).

Minimum Standards and Benchmarks are those applicable under the new contract.

ROUTE 428 - FULL IBUS RESULTS BY TIME OF DAY QUARTER 3 2011/12 TO QUARTER 2 2012/13 (17/09/11 - 14/09/12)

MONDAY - FRIDAY

						Departing	Departing
				Departing	Non Arrival /	8 - 2.5 mins	5 - 15 mins
	Expected			On Time	Not Linked	Early	Late
Time Period	Buses	On AVL (%)	Linked (%)	(%)	(%)	(%)	(%)
0500 - 0700	12,269.	97.9	98.9	93.9	1.1	0.3	4.7
0700 - 1000	37,553.	96.8	96.0	82.1	4.1	1.0	12.9
1000 - 1300	37,131.	98.1	97.2	84.3	2.9	0.6	12.2
1300 - 1600	37,040.	95.4	94.8	80.4	5.5	0.9	13.2
1600 - 1900	35,904.	94.9	90.6	69.2	9.8	1.2	19.7
1900 - 2200	21,749.	99.3	97.4	87.4	3.0	0.7	8.9
2200 - 2400	12,530.	100.7	99.1	95.7	0.8	0.9	2.5
Summary	194,176.	97.0	95.5	80.5	5.2	0.9	13.3

SATURDAY

Time Period	Expected Buses	On AVL (%)	Linked (%)	Departing On Time (%)	Non Arrival / Not Linked (%)	Departing 8 - 2.5 mins Early (%)	Departing 5 - 15 mins Late (%)
0500 - 0700	2,325.	97.6	97.3	94.9	2.4	0.8	1.8
0700 - 1000	6,898.	99.1	99.2	94.7	0.9	1.1	3.3
1000 - 1300	8,034.	97.1	97.5	84.0	2.5	1.5	12.0
1300 - 1600	8,055.	96.8	94.7	77.6	5.4	1.2	15.9
1600 - 1900	8,154.	99.0	97.7	87.5	2.4	2.5	7.6
1900 - 2200	4,596.	100.1	98.8	93.2	1.2	1.0	4.5
2200 - 2400	2,790.	98.6	99.0	95.1	1.0	0.4	3.5
Summary	40,852.	98.2	97.5	86.3	2.8	1.4	9.5

SUNDAY AND BANK HOLIDAYS

				Departing	Non Arrival /	Departing 8 - 2.5 mins	Departing 5 - 15 mins
	Expected			On Time	Not Linked	Early	Late
Time Period	Buses	On AVL (%)	Linked (%)	(%)	(%)	(%)	(%)
0500 - 0700	730.	100.3	98.6	97.0	1.4	1.0	0.6
0700 - 1000	4,652.	99.3	98.8	96.2	1.0	0.7	2.1
1000 - 1300	4,713.	97.1	98.2	84.9	2.1	1.2	11.8
1300 - 1600	4,663.	97.9	94.3	72.8	6.5	1.2	19.5
1600 - 1900	4,712.	100.1	98.6	87.9	1.5	0.9	9.8
1900 - 2200	4,508.	100.0	99.8	95.0	0.2	0.3	4.5
2200 - 2400	3,113.	99.1	99.0	95.8	1.0	1.4	1.8
Summary	27,091.	98.9	98.1	86.1	2.5	1.0	10.4

ALL DAYS

						Departing	Departing
				Departing	Non Arrival /	8 - 2.5 mins	5 - 15 mins
	Expected			On Time	Not Linked	Early	Late
Time Period	Buses	On AVL (%)	Linked (%)	(%)	(%)	(%)	(%)
0500 - 0700	15,324.	97.9	98.6	94.1	1.3	0.4	4.2
0700 - 1000	49,103.	97.4	96.7	83.9	3.7	0.9	11.5
1000 - 1300	49,878.	97.8	97.3	84.3	2.7	0.8	12.2
1300 - 1600	49,758.	95.9	94.7	79.2	5.6	0.9	14.3
1600 - 1900	48,770.	96.1	92.6	73.1	8.2	1.3	17.4
1900 - 2200	30,853.	99.5	97.9	89.0	2.5	0.7	7.9
2200 - 2400	18,433.	100.1	99.1	95.6	0.9	0.9	2.6
Summary	262,119.	97.4	96.1	81.8	4.7	1.0	12.6

metres

TRANCHE 434 Route 428

Service change 28660 29/10/2011 Date Reason for Issue Mileage Update

QSI Points are highlighted in blue.

		OUT DIRECTION		
Timing Point Code	Stop Number	Stop Name	Metres	Miles
ERITBR	BP2114	Erith Town Centre / Cross Street		
	22343	Larner Road	784	0.49
	3962	Peareswood Road	327	0.20
	22450	Colyers Lane	229	0.14
	21597	Bridge Road / Northend Road	371	0.23
	5886	Dale View	288	0.18
SLDGHL	21599	Whitehall Lane / Slade Green Station	328	0.20
	23663	Lincoln Road	270	0.17
	21601	Shearwood Crescent	417	0.26
	23874	Kennet Road	247	0.15
	BP5099	Mayplace Avenue	384	0.24
CRAYJF	10719	The Jolly Farmers Open Space	524	0.33
	41001	Village Green Road	291	0.18
	10716	The Rise	274	0.17
	21603	Waterside	447	0.28
CRAYPO	28236	Crayford Bridge	248	0.15
	23118	Crayford Town Hall	120	0.07
	6348	Heath Road	531	0.33
	6350	Maiden Lane	253	0.16
	6352	Bird In Hand	168	0.10
	6354	Dartford Road / Havelock Road	228	0.14
	6356	West Hill School	387	0.24
	28178	West Hill / Tower Road	374	0.23
	6360	Priory Hill	192	0.12
DARTHG	BP3355	Home Gardens / Dartford Station	685	0.43
	BP3353	Hanau Bridge	300	0.19
DRNVHP	OC738	Darent Valley Hospital	3486	2.17
BLUEBS	OC741	Bluewater Shopping Centre	3532	2.19

metres miles	TOTAL ROUTE MILEAGE - OUT DIRECTION	15685 metres	9.75 miles
		menes	iiiies

		BACK DIRECTION		
Timing Point				
Code	Stop Number	Stop Name	Metres	Miles
BLUEBS	OC737	Bluewater Shopping Centre		
DRNVHP	OC739	Darent Valley Hospital	3366	2.09
DARTMS	BP3354	Market Street	3601	2.24
DARTIR	BP3357	Instone Road Police Station	319	0.20
	BP3356	Dartford Magistrates Court	342	0.21
	20835	West Hill / Tower Road	394	0.24
	6357	West Hill School	399	0.25
	6355	Dartford Road / Havelock Road	266	0.17
	6351	Maiden Lane	504	0.31
	6349	Heath Road	413	0.26
CRAYTH	6347	Crayford Town Hall	386	0.24
CRAYSY	37371	Crayford Bridge / Sainsbury's	165	0.10
	21602	Waterside	491	0.31
	10715	Village Green Road	530	0.33
	10717	Stanham Place	357	0.22
CRAYJF	10720	Mill Place	276	0.17
	BP5046	Medway Road	422	0.26
	21600	Shearwood Crescent	514	0.32
	24008	Lincoln Road	449	0.28
	21598	Howbury Lane / Slade Green Station	211	0.13
SLDGHL	5885	Dale View	290	0.18
	BP1335	Whitehall Lane / Bridge Road	228	0.14
	10729	Bridge Road / Northend Road	90	0.06
NERDEA	34987	Eversley Avenue	803	0.50
	R0536	Colyers Lane	583	0.36
	22342	Larner Road	524	0.33
	31473	James Watt Way	546	0.34
	BP2115	Erith Health Centre	136	0.08
	BP4476	Colebrook Street	169	0.11
ERITBR	BP2250	Erith Town Centre / Riverside	145	0.09
			16919	10.51
TO	OTAL ROUTE MIL	metres	miles	