7. Service Specification

Route: 464 Contract Reference: QC56102

This Service Specification forms section 7 of the ITT and should be read in conjunction with the ITT document, Version 1 dated 29 September 2011.

You are formally invited to tender for the provision of the bus service detailed below and in accordance with this Service Specification. Tenderers must ensure that a Compliant Tender is submitted and this will only be considered for evaluation if all parts of the Tender documents, as set out in section 11, have been received by the Corporation by the Date of Tender. The Tender must be fully completed in the required format, in accordance with the Instructions to Tenderers. A Compliant Tender must comply fully with the requirements of the Framework Agreement; adhere to the requirements of the Service Specification; and reflect the price of operating the Services with new vehicles.

Route Number	464
Terminus Points	Tatsfield, Ship and New Addington, Parkway.
Contract Basis	Incentivised
Commencement Date	20 th May 2017
Vehicle Type	45 capacity, single door, single deck, minimum 8.9m
	long
Current Maximum Approved	8.9 metres long and 2.4 metres wide
Dimensions	
New Vehicles Mandatory	Yes
Hybrid Price Required	Yes
Sponsored Route	No
Advertising Rights	Operator
Minimum Performance Standard	Departing on Time - No less than 90.00%
Extension Threshold	Departing on Time Threshold - 92.00%
Minimum Operated Mileage	No less than 98.00%
Standard	

The Date of Tender for this ITT is: No later than 12 Noon on Tuesday 31st May 2016.

Tenderers should refer to section 3 of Part A for the Service Specification Explanatory Notes and Appendix B of section 5 for the Example Service Specification of the ITT document.

SERVICE SPECIFICATION

- 1) SERVICE SPEC ROUTE SPECIFICATION INFORMATION
- 2) NOTES
- 3) SCHEDULE REQUIREMENTS & PINCHPOINTS
- 4) OPERATIONAL CONSIDERATIONS
- 5) ROUTE RECORD, CURRENT PERFORMANCE, QSI BY TIME OF DAY, IBUS MILEAGE & QSI POINTS

2) NOTES

Proposed Changes:

At this time, no changes are proposed to the existing service for introduction prior to the commencement of the new Route Agreement for Route No. 464.

Tenderers should note that there are no changes proposed as part of this Service Specification for Route No. 464.

Operators should provide the following price:

1. Annual diesel price - based on minimum 5 year contract.

Tenderers are also encouraged to offer alternative vehicle options in accordance with Part 9 of their tender, including but not limited to:

- Modifications to reduce emissions and fuel consumption (including energy storage, engine stop/start and/or energy efficient components),
- Zero emission Vehicles (e.g. Electric or fuel cell)
- Existing vehicles.

3) SCHEDULE REQUIREMENTS & PINCHPOINTS

3.1) MONDAY TO FRIDAY SCHEDULE REQUIREMENTS & PINCHPOINTS

Tatsfield, Ship	to New Adding	ıton,	New Addington	, Parkway to T	atsfield,		
Parkway	_		Ship				
First departure	no later than C	0610.	First departure	no later than 0	640.		
0605 - 2010	Every 30 mini	utes	0635 - 1940	Every 30 min	utes		
2011 - 0015	Every 60 minu	utes	1941 - 0045	Every 60 minutes			
Last departure	no earlier than	0010.	Last departure no earlier than 0040.				
Pinchpoints							
Biggin Hill,	0710 - 0910	30 minutes	Biggin Hill	0755 - 0955	30 minutes		
Black Horse	1450 - 1620	30 minutes	Valley,	1455 - 1625 30 minute			
			Sunnyvale				
			Avenue				

3.2) MONDAY TO FRIDAY SCHOOLDAYS SCHEDULE REQUIREMENTS

New Addington, Parkway to Biggin Hill, Black Horse							
0738 & 0808	Two Journeys						

Biggin Hill, Black Horse to New Addington, Parkway							
1515	One Journey						

The journeys shown in Section 3.2 are specifically designed to meet the start and finish times of Charles Darwin School in the Biggin Hill area.

3.3) SATURDAY AND GOOD FRIDAY SCHEDULE REQUIREMENTS & PINCHPOINTS

Tatsfield, Ship	to New Adding	jton,	New Addington	, Parkway to T	atsfield,		
Parkway			Ship				
First departure	no later than 0	0610.	First departure	no later than 0	640.		
0605 - 1910	Every 30 mini	utes	0635 - 1840	Every 30 mini	utes		
1911 - 0015	Every 60 mini	utes	1841 - 0045	Every 60 minutes			
Last departure	no earlier than	0010.	Last departure no earlier than 0040.				
Pinchpoints							
Biggin Hill,	0920 - 1050	30 minutes	Biggin Hill	0925 - 1055	30 minutes		
Black Horse			Valley,				
			Sunnyvale				
			Avenue				

3) SCHEDULE REQUIREMENTS & PINCHPOINTS - Continued

3.3) SUNDAY AND PUBLIC HOLIDAYS (EXCEPT GOOD FRIDAY AND CHRISTMAS DAY) SCHEDULE REQUIREMENTS & PINCHPOINTS

, , , , , , , , , , , , , , , , , , , ,												
Tatsfield, Ship	to New Adding	jton,	New Addington	, Parkway to T	atsfield,							
Parkway			Ship									
First departure	no later than C)810.	First departure	no later than 0	840.							
0805 - 0015	Every 60 mini	utes	0835 - 0045	Every 60 min	utes							
Last departure	no earlier than	0010.	Last departure no earlier than 0040.									
Pinchpoints												
Biggin Hill,	0950 - 1150	60 minutes	Biggin Hill	1025 - 1225	60 minutes							
Black Horse			Valley,									
			Sunnyvale									
			Avenue									

Tenderers must identify the cost of the Boxing Day element of this service separately.

4) OPERATIONAL CONSIDERATIONS

4.1) Route No. 464 can suffer from unpredictable traffic delays in the New Addington and Biggin Hill areas.

5) ROUTE RECORD, CURRENT PERFORMANCE, QSI BY TIME OF DAY, IBUS MILEAGE & QSI POINTS

- 5.1) ROUTE RECORD
 As per Busnet printout.
- 5.2) CURRENT PERFORMANCE As per current print out.
- 5.3) QSI BY TIME OF DAY As per current print out.
- 5.4) IBUS MILEAGE & QSI POINTS As per current print out.

Printed On: 11 April 2016 15:03:25

LONDON BUSES - ROUTE DESCRIPTION

ROUTE 464: Tatsfield, Ship - New Addington, Parkway

Date of Structural Change: 20 May 2017.

Date of Service Change: 20 May 2017.

Reason for Issue: {To be specified}.

STREETS TRAVERSED

<u>Towards New Addington, Parkway:</u> Paynesfield Road, Ship Hill, Old Lane, Ricketts Hill Road, Polesteeple Hill, Sunningvale Avenue, Stock Hill, Lebanon Gardens, Main Road, Saltbox Hill, Jewels Hill, Sheepbarn Lane, King Henry's Drive, Arnhem Drive, Central Parade, Parkway.

<u>Towards Tatsfield, Ship:</u> Parkway, Central Parade, Arnhem Drive, King Henry's Drive, Sheepbarn Lane, Jewels Hill, Saltbox Hill, Main Road, Lebanon Gardens, Stock Hill, Sunningvale Avenue, Polesteeple Hill, Ricketts Hill Road, Old Lane, Ship Hill, Paynesfield Road.

AUTHORISED STANDS, CURTAILMENT POINTS, & BLIND DESCRIPTIONS

Please note that only stands, curtailment points, & blind descriptions as detailed in this contractual document may be used.

TATSFIELD, SHIP

Public stand for one bus, on eastern side of Paynesfield Road, south of The Old Ship public house, extending 13 metres.

Buses proceed from Paynesfield Road direct to stand, departing to Paynesfield Road. Set down in Paynesfield Road (BP4930 - Tatsfield Village / Old Ship, Last Stop on LOR: BP4930 - Tatsfield Village / Old Ship, First Stop on LOR: BP4930 - Tatsfield Village / Old Ship).

AVAILABILITY: At any time.

OPERATING RESTRICTIONS: No more than 1 bus on Route 464 should be scheduled

to stand at any one time.

MEAL RELIEFS: No meal relief vehicles to stand at any time. FERRY VEHICLES: No ferry vehicles to park on stand at any time.

BLIND DISPLAY: Tatsfield.

BIGGIN HILL, BLACK HORSE

Buses proceed out of service from Main Road. Buses depart from out of service to Main Road. Set down in Main Road, at Stop Q (40147 - Biggin Hill / Black Horse, Last Stop on LOR: 40147 - Biggin Hill / Black Horse) and pick up in Main Road, at Stop A (40148 - Biggin Hill / Black Horse, First Stop on LOR: 40148 - Biggin Hill / Black Horse).

AVAILABILITY: At any time. OPERATING RESTRICTIONS: None.

BLIND DISPLAY: Biggin Hill.

OTHER INFORMATION: Scheduled school journeys only. Buses must not wait for

longer than is necessary to pick up and set down at

these stops.

NEW ADDINGTON, PARKWAY SLIP ROAD

Public stand for 1 bus on north side of link road immediately south and east of King Henry's Drive Tram Stop between the two carriageways of Parkway. Buses proceed from Parkway (Northbound) direct to stand, departing to Parkway (Southbound). Set down in Parkway, at Stop A (BP2430 - New Addington Tram Stop >t<, Last Stop on LOR: BP2430 - New Addington Tram Stop >t<) and pick up in Parkway, at Stop D (BP2431 - New Addington Tram Stop >t<, First Stop on LOR: BP2431 - New Addington Tram Stop >t<).

AVAILABILITY: At any time.

OPERATING RESTRICTIONS: No more than 2 buses on Route 464 should be

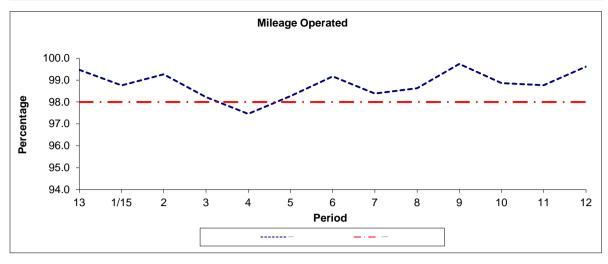
scheduled to stand at any one time.

MEAL RELIEFS: No meal relief vehicles to stand at any time. FERRY VEHICLES: No ferry vehicles to park on stand at any time.

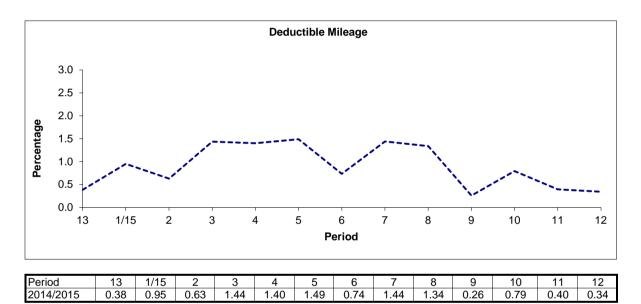
BLIND DISPLAY: New Addington.

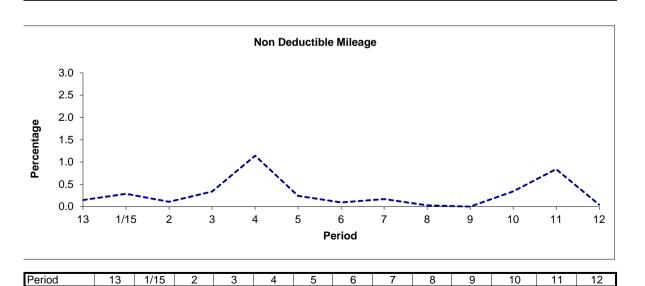
OTHER INFORMATION: Council toilet facilites available 07:00 - 18:00 daily.

PART B - PERFORMANCE STATISTICS Route 464



Period	13	1/15	2	3	4	5	6	7	8	9	10	11	12
2014/2015	99.47	98.76	99.26	98.23	97.46	98.27	99.17	98.39	98.63	99.74	98.86	98.76	99.62
Min Standard	98.00	98.00	98.00	98.00	98.00	98.00	98.00	98.00	98.00	98.00	98.00	98.00	98.00





Note: Mileage is based on 4 weeks data

0.29

0.11

0.15

0.34

1.14

0.24

0.09

0.17

0.03

0.00

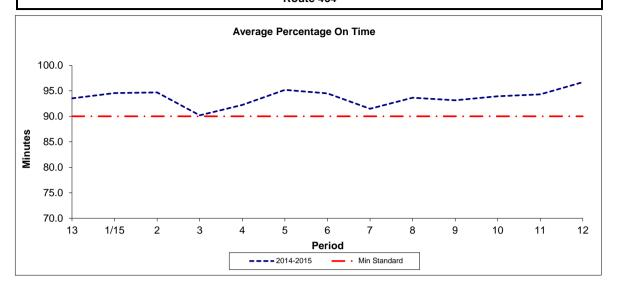
0.34

0.84

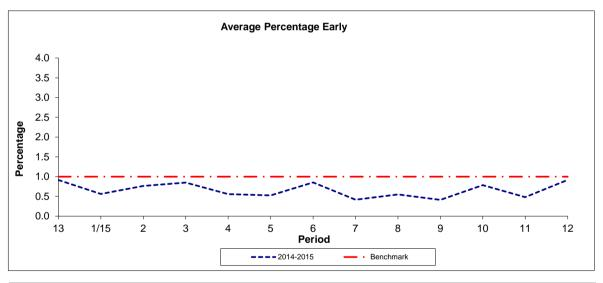
0.04

2014/2015

PART B - PERFORMANCE STATISTICS Route 464



Period	13	1/15	2	3	4	5	6	7	8	9	10	11	12
2014-2015	93.5	94.5	94.7	90.2	92.2	95.2	94.5	91.5	93.6	93.1	93.9	94.3	96.7
Min Standard	90.0	90.0	90.0	90.0	90.0	90.0	90.0	90.0	90.0	90.0	90.0	90.0	90.0



Period	13	1/15	2	3	4	5	6	7	8	9	10	11	12
2014-2015	0.9	0.6	0.8	0.9	0.6	0.5	0.9	0.4	0.6	0.4	0.8	0.5	0.9
Benchmark	1.0	1.0	1.0	1.0	1.0	1.0	1.0	1.0	1.0	1.0	1.0	1.0	1.0

Reliability is actual performance under full iBus (4 weeks data).

Minimum Standards and Benchmarks are those applicable under the new contract.

ROUTE 464 - FULL IBUS RESULTS BY TIME OF DAY QUARTER 4 14/15 TO QUARTER 3 15/16 (03/01/15 - 08/01/16)

MONDAY - FRIDAY

Time Range	Expected Buses	Observed Buses	Observed Buses (%)	Linked Buses (%)	On Time (%)	Non Arrival / Not Linked (%)	Early (%)	Late (%)
05:00 - 07:00	3,602	3,536	98.2	98.9	96.8	1.1	0.7	1.4
07:00 - 10:00	15,055	14,744	97.9	94.5	86.7	5.7	0.2	7.5
10:00 - 13:00	14,392	14,188	98.6	98.5	95.8	1.6	0.6	2.0
13:00 - 16:00	14,688	14,314	97.5	96.9	93.2	3.5	0.5	2.8
16:00 - 19:00	14,520	14,356	98.9	97.9	91.2	2.1	0.1	6.6
19:00 - 22:00	9,604	9,660	100.6	99.1	96.7	0.8	1.6	1.0
22:00 - 24:00	4,821	4,795	99.5	99.4	96.3	0.6	2.6	0.5
All Locations	76,682	75,593	98.6	97.4	92.4	2.8	0.6	4.2

SATURDAY

Time Range	Expected Buses	Observed Buses	Observed Buses (%)	Linked Buses (%)	On Time (%)	Non Arrival / Not Linked (%)	Early (%)	Late (%)
05:00 - 07:00	760	751	98.8	98.8	96.6	1.2	1.8	0.5
07:00 - 10:00	3,022	2,961	98.0	98.0	95.4	2.1	1.2	1.3
10:00 - 13:00	2,993	2,936	98.1	98.5	95.8	1.9	0.5	1.8
13:00 - 16:00	3,005	2,973	98.9	98.1	93.8	2.0	1.0	3.2
16:00 - 19:00	3,018	2,951	97.8	97.9	94.0	2.1	1.6	2.3
19:00 - 22:00	1,532	1,523	99.4	97.8	93.5	2.7	0.7	3.0
22:00 - 24:00	1,032	1,033	100.1	100.0	98.0	0.0	2.0	0.0
All Locations	15,362	15,128	98.5	98.2	94.7	2.0	1.1	2.2

SUNDAY AND BANK HOLIDAYS

Time Range	Expected Buses	Observed Buses	Observed Buses (%)	Linked Buses (%)	On Time (%)	Non Arrival / Not Linked (%)	Early (%)	Late (%)
07:00 - 10:00	1,053	1,029	97.7	97.3	95.8	2.5	0.4	1.3
10:00 - 13:00	1,619	1,606	99.2	98.5	95.2	1.2	1.4	2.2
13:00 - 16:00	1,625	1,619	99.6	99.2	97.2	0.8	1.1	0.9
16:00 - 19:00	1,647	1,638	99.5	99.9	96.2	0.1	1.6	2.2
19:00 - 22:00	1,626	1,635	100.6	99.9	97.0	0.1	2.2	0.8
22:00 - 24:00	1,080	1,073	99.4	99.4	93.4	0.7	4.1	1.8
All Locations	8,650	8,600	99.4	99.1	96.2	0.7	1.5	1.6

ALL DAYS

Time Range	Expected Buses	Observed Buses	Observed Buses (%)	Linked Buses (%)	On Time (%)	Non Arrival / Not Linked (%)	Early (%)	Late (%)
05:00 - 07:00	4,362	4,287	98.3	98.9	96.8	1.1	0.8	1.3
07:00 - 10:00	19,130	18,734	97.9	95.2	87.7	5.3	0.3	6.8
10:00 - 13:00	19,004	18,730	98.6	98.5	95.7	1.6	0.7	2.0
13:00 - 16:00	19,318	18,906	97.9	97.3	93.7	3.0	0.6	2.7
16:00 - 19:00	19,185	18,945	98.7	98.1	92.0	1.9	0.5	5.7
19:00 - 22:00	12,762	12,818	100.4	99.1	96.3	1.0	1.5	1.2
22:00 - 24:00	6,933	6,901	99.5	99.5	96.2	0.5	2.7	0.5
All Locations	100,694	99,321	98.6	97.7	93.0	2.5	0.7	3.7

v2.0 - Mileage directly imported from Caesar

TRANCHE 561

Route: 464

Service change: 37684 Date: 24/10/2015 QSI Points are highlighted

Reason for Issue

Route re-routed in New Addington

		OUT DIRECTION		
Timing Point Code	Stop Number	S top Name	Metres	Miles
TATSSH	BP4930	Tatsfield Village / Old Ship		
	OC245	Ship Hill / Borough Road	387	0.24
	OC246	Tatsfield Green	585	0.36
TATSSC	OC247	Ricketts Hill Road / Manor House	387	0.24
	OC248	Cudham Road	245	0.15
	BP2218	Charlton Drive	1213	0.75
BIGVSA	BP2217	S wievelands Road	210	0.13
	R 0664	R osehill R oad	188	0.12
	40169	S tock Hill	282	0.18
BIGHLG	40165	Biggin Hill Post Office	592	0.37
	40150	Maple Leaf Close	226	0.14
BIGHBH	40148	Biggin Hill / Black Horse	404	0.25
	40145	Main Road / Sunningvale Avenue	795	0.49
	40144	Main Road / Saltbox Hill	468	0.29
	BP 2008	Addington High School	2222	1.38
	25761	Addington High School	167	0.10
	B P 6054			
NADDAD	25759	Calley Down Crescent		
	25757	New Addington Baptist Church	340	0.21
	25754	C entral P a rade	333	0.21
NADDPW	BP2430	New Addington Tram Stop	433	0.27
		Total Route Mileage - Out Direction	9915	6.16
			Metres	Miles

BACK DIRECTION						
Timing Point Code	S top Number	S top Name	Metres	Miles		
NADDPW	BP2431	New Addington Tram Stop				
	25755	St E dward's Church	558	0.35		
	25756	New Addington Baptist Church	235	0.15		
NADDAD	25758	Calley Down Crescent	291	0.18		
	B P 6055					
	25760	Addington High School				
	BP2015	Addington High School	98	0.06		
	40143	Main Road / Saltbox Hill	2269	1.41		
	40146	Main Road / Sunningvale Avenue	473	0.29		
BIGHBH	40147	Biggin Hill / Black Horse	747	0.46		
BIGHLG	40149	Biggin Hill Post Office	559	0.35		
	BP2214	S tock Hill	657	0.41		
	BP2215	R osehill R oad	255	0.16		
BIGVSA	BP2216	S wievelands Road	287	0.18		
	OC 250	Cudham Hill	1099	0.68		
TATSSC	OC251	Ricketts Hill Road / Manor House	464	0.29		
	OC252	Tatsfield Green	400	0.25		
	OC253	S hip Hill / Borough Road	578	0.36		
TATSSH	BP4930	Tatsfield Village / Old Ship	495	0.31		
		Total Route Mileage - Back Direction	9926	6.17		
		Total Notice Williage - Back Direction	Metres	Miles		
			MICGCS	IVIIIC3		