7. Service Specification

Route: 481 Contract Reference: QC51901

This Service Specification forms section 7 of the ITT and should be read in conjunction with the ITT document, Version 1 dated 29 September 2011.

You are formally invited to tender for the provision of the bus service detailed below and in accordance with this Service Specification. Tenderers must ensure that a Compliant Tender is submitted and this will only be considered for evaluation if all parts of the Tender documents, as set out in section 11, have been received by the Corporation by the Date of Tender. The Tender must be fully completed in the required format, in accordance with the Instructions to Tenderers. A Compliant Tender must comply fully with the requirements of the Framework Agreement; adhere to the requirements of the Service Specification; and reflect the price of operating the Services with new vehicles.

| Route Number | 481 |
|---------------------------------|--|
| Terminus Points | Kingston, Cromwell Road Bus Station and Isleworth, |
| | West Middlesex Hospital |
| Contract Basis | Incentivised |
| Commencement Date | 7 th May 2016 |
| Vehicle Type | 60 capacity, dual door, single deck buses |
| Current Maximum Approved | 8.8 metres long and 2.4 metres wide |
| Dimensions | |
| New Vehicles Mandatory | Yes |
| Hybrid Price Required | Yes |
| Sponsored Route | No |
| Advertising Rights | Operator |
| Minimum Performance Standard | Departing on Time - No less than 82.00% |
| Extension Threshold | Departing on Time Threshold - 85.00% |
| | |
| Minimum Operated Mileage | No less than 98% |
| Standard | |

The Date of Tender for this ITT is: No later than 12 Noon on Monday 29th June 2015

Tenderers should refer to section 3 of Part A for the Service Specification Explanatory Notes and Appendix B of section 5 for the Example Service Specification of the ITT document.

SERVICE SPECIFICATION

- 1) SERVICE SPEC ROUTE SPECIFICATION INFORMATION
- 2) NOTES
- 3) SCHEDULE REQUIREMENTS & PINCHPOINTS
- 4) OPERATIONAL CONSIDERATIONS
- 5) ROUTE RECORD, CURRENT PERFORMANCE, QSI BY TIME OF DAY, IBUS MILEAGE & QSI POINTS

2) NOTES

Proposed Changes:

At this time, no changes are proposed to the existing service for introduction prior to the commencement of the new Route Agreement for Route No. 481.

Tenderers should note that the following alterations (subject to consultation) are proposed as part of this Service Specification for introduction with the new Route Agreement:

- Mondays to Saturdays day time frequencies are increased from every 60 minutes to every 30 minutes.
- A Sunday day time service is to be introduced with a frequency of every 60 minutes.
- 60 capacity, dual door, single deck buses of a minimum of 10.8 metres long buses will be specified, subject to a satisfactory route test.

Tenderers should note that if they are supplying an alternative price based on using existing vehicles, these must be refurbished in line with the revised specification dated 1st March 2014. This applies to all contracts awarded from Tranche 471 onwards.

Operators should provide the following prices:

- 1. Annual diesel price based on minimum 5 year contract.
- 2. Annual hybrid price based on minimum 5 year contract.
- 3. Annual hybrid price with upfront payment of capital difference between diesel and hybrid for 5 year contract.

Cash Free Boarding was extended throughout London from 6th July 2014. Submitted tender prices should fully reflect the cost saving accrued from this change. Tenderers should also indicate the approximate additional cost if cash fares were still to be accepted.

3) SCHEDULE REQUIREMENTS & PINCHPOINTS

3.1) MONDAY TO FRIDAY SCHEDULE REQUIREMENTS & PINCHPOINTS

| Kingston, Cron | nwell Road Bus | Station to | Isleworth, West | Middlesex Hos | pital to | | |
|------------------------------------|-----------------|------------|--------------------------------------|---------------|------------|--|--|
| Isleworth, Wes | t Middlesex Hos | spital | Kingston, Cromwell Road Bus Station | | | | |
| First departure | no later than C | 655. | First departure no later than 0650. | | | | |
| 0700 - 1905 | Every 30 minu | utes | 0655 - 2005 Every 30 minutes | | | | |
| Last departure | no earlier than | 1900. | Last departure no earlier than 2000. | | | | |
| Pinchpoints | | | | | | | |
| Whitton, | 0725 - 0925 | 30 minutes | Teddington, | 0735 - 0935 | 30 minutes | | |
| Nelson Road 1530 - 1730 30 minutes | | | | 1540 - 1740 | 30 minutes | | |
| | | | Broad Street | | | | |

3.2) SATURDAY AND GOOD FRIDAY SCHEDULE REQUIREMENTS & PINCHPOINTS

| Kingston, Crom | nwell Road Bus | Station to | Isleworth, West | Middlesex Hos | pital to | | | |
|-----------------|--------------------------------------|------------|-------------------------------------|--------------------------------------|------------|--|--|--|
| Isleworth, Wes | t Middlesex Hos | spital | Kingston, Cromwell Road Bus Station | | | | | |
| First departure | no later than C | 655. | First departure no later than 0655. | | | | | |
| 0700 - 1905 | Every 30 mini | utes | 0700 - 2005 Every 30 minutes | | | | | |
| Last departure | Last departure no earlier than 1900. | | | Last departure no earlier than 2000. | | | | |
| Pinchpoints | | | | | | | | |
| Whitton, | 0925 - 1125 | 30 minutes | Teddington, | 0935 - 1135 | 30 minutes | | | |
| Nelson Road | | | Hogarth, | | | | | |
| | | | Broad Street | | | | | |

3.3) SUNDAY AND PUBLIC HOLIDAYS (EXCEPT GOOD FRIDAY AND CHRISTMAS DAY) SCHEDULE REQUIREMENTS & PINCHPOINTS

| Kingston, Crom | well Road Bus | Station to | Isleworth, West | Middlesex Hos | pital to | | | |
|-----------------|--------------------------------------|------------|-------------------------------------|--------------------------------------|------------|--|--|--|
| Isleworth, Wes | t Middlesex Hos | spital | Kingston, Cromwell Road Bus Station | | | | | |
| First departure | no later than 1 | 000. | First departure no later than 1000. | | | | | |
| 0955 - 1905 | Every 60 minu | utes | 0955 - 2005 Every 60 minutes | | | | | |
| Last departure | Last departure no earlier than 1900. | | | Last departure no earlier than 2000. | | | | |
| Pinchpoints | | | | | | | | |
| Whitton, | 1025 - 1225 | 60 minutes | Teddington, | 1030 - 1230 | 60 minutes | | | |
| Nelson Road | | | Hogarth, | | | | | |
| | | | Broad Street | | | | | |

Tenderers must identify the cost of the Boxing Day element of this service separately.

4) OPERATIONAL CONSIDERATIONS

- 4.1) Route No. 481 should interwork with other bus services where possible
- 4.2) Route No. 481 can suffer from the effects of traffic congestion, making some form of route control essential in order to achieve or better the minimum performance standards for this route.
- 5) ROUTE RECORD, CURRENT PERFORMANCE, QSI BY TIME OF DAY, IBUS MILEAGE & QSI POINTS
- 5.1) ROUTE RECORD
 As per Busnet printout.
- 5.2) CURRENT PERFORMANCE As per current print out.
- 5.3) QSI BY TIME OF DAY As per current print out.
- 5.4) IBUS MILEAGE & QSI POINTS As per current print out.

LONDON BUSES - ROUTE DESCRIPTION

ROUTE 481: Kingston, Cromwell Road Bus Station - Isleworth, West Middlesex Hospital

Date of Structural Change: 7 May 2016.

Date of Service Change: 7 May 2016.

Reason for Issue: New Tender.

STREETS TRAVERSED

Towards Isleworth, West Middlesex Hospital: Cromwell Road Bus Station, Cromwell Road, Contraflow Bus Lane, Wood Street, Clarence Street, Horse Fair, Kingston Bridge, Hampton Wick High Street, Hampton Court Road, Church Grove, Park Road, Sandy Lane, Park Road, Broad Street, Stanley Road, South Road, Sixth Cross Road, Fielding Avenue, Staines Road, Hospital Bridge Road, Hospital Bridge Road, Hospital Bridge Road, Nelson Road, Kneller Road, Whitton Road, Rugby Road, Mogden Lane, Tesco Access Road, Tesco Access Road Roundabout, Tesco Access Road, Mogden Lane, Twickenham Road, Private Road In West Middlesex Hospital Grounds, Bus Lay-By In West Middlesex Hospital Grounds.

Towards Kingston, Cromwell Road Bus Station:

Hospital Grounds, Private Road In West Middlesex Hospital Grounds, Twickenham Road, Mogden Lane, Tesco Access Road, Tesco Access Road Roundabout, Tesco Access Road, Mogden Lane, Rugby Road, Whitton Road, Kneller Road, Nelson Road, Hospital Bridge Road, Hospital Bridge Road, Sixth Cross Road, South Road, Stanley Road, Broad Street, Park Road, Sandy Lane, Park Road, Church Grove, Hampton Court Road, Hampton Wick High Street, A308, Hampton Wick High Street, Kingston Bridge, Horse Fair, Clarence Street, Wood Street, Kingsgate Road, Sopwith Way, Richmond Road, Cromwell Road.

AUTHORISED STANDS, CURTAILMENT POINTS, & BLIND DESCRIPTIONS

Please note that only stands, curtailment points, & blind descriptions as detailed in this contractual document may be used.

KINGSTON, CROMWELL ROAD BUS STATION

Private stand for 12 buses in marked bays in Cromwell Road Bus Station on north side of Cromwell Road. Buses to stand as follows:

Bays A5/A6 - Route 285,

Bays A7/A8 - Route 111,

Bay A9 - Route 216,

Bay A10 - Route 411,

Bay A11 - other operators,

Bay A12 - Route 481 and other operators,

Bay A13 - Route K1,

Bays A14/A15 - Route 71,

Bay A16 - Route 465.

Buses proceed from Cromwell Road via Cromwell Road Bus Station to stand, departing to Cromwell Road Bus Station. Set down in Cromwell Road, at Stop A2 (BP1084 - Cromwell Road Bus Station, Last Stop on LOR: BP1084 - Cromwell Road Bus Station) and pick up in Cromwell Road Bus Station, at Stop A12 (BP1127 - Cromwell Road Bus Station, First Stop on LOR: BP1127 - Cromwell Road Bus Station).

AVAILABILITY: At any time.

OPERATING RESTRICTIONS: No more than 1 bus on Route 481 should be scheduled

to stand at any one time.

MEAL RELIEFS: No meal relief vehicles to stand at any time. FERRY VEHICLES: No ferry vehicles to park on stand at any time.

BLIND DISPLAY: Kingston.

OTHER INFORMATION: Toilet facilities available.

<u>TEDDINGTON, PARK ROAD, POLICE STATION (from Kingston, Cromwell Road Bus Station)</u>

Public stand for one bus on east side of Park Road, north of the junction with Adelaide Road and outside the Clarence Hotel.

Buses proceed from Park Road direct to stand, departing via Park Road, The Causeway and Broad Street to Park Road. Set down in Park Road, at Stop G (15907 - Teddington Police Station, Last Stop on LOR: 15907 - Teddington Police Station) and pick up in Park Road, at Stop H (R0274 - Teddington Police Station, First Stop on LOR: R0274 - Teddington Police Station).

AVAILABILITY: At any time.

OPERATING RESTRICTIONS: Unscheduled curtailments only

MEAL RELIEFS: No meal relief vehicles to stand at any time. FERRY VEHICLES: No ferry vehicles to park on stand at any time.

BLIND DISPLAY: Teddington.

FULWELL, OLD TRAM DEPOT

Private stand for two buses in marked bays within grounds of Fulwell Old Tram Depot.

From Isleworth, West Middlesex Hospital.

Buses proceed from South Road via Stanley Road and Fulwell Old Tram Depot to stand, departing via Fulwell Old Tram Depot and Stanley Road to South Road. Set down in South Road, at Stop G (34832 - South Road / Fulwell, Last Stop on LOR: 34832 - South Road / Fulwell) and pick up in South Road, at Stop F (FW21 - South Road / Fulwell, First Stop on LOR: FW21 - South Road / Fulwell).

From Kingston, Cromwell Road Bus Station.

Buses proceed from Stanley Road via Fulwell Old Tram Depot to stand, departing via Fulwell Old Tram Depot to Stanley Road. Set down in Stanley Road, at Stop C (20683 - Fulwell Station #, Last Stop on LOR: 20683 - Fulwell Station #) and pick up in Stanley Road, at Stop D (20682 - Fulwell Station #, First Stop on LOR: 20682 - Fulwell Station #).

AVAILABILITY: At any time.

OPERATING RESTRICTIONS: Unscheduled curtailments only

MEAL RELIEFS: No meal relief vehicles to stand at any time. FERRY VEHICLES: No ferry vehicles to park on stand at any time.

BLIND DISPLAY: Fulwell, Stanley Road.

WEST MIDDLESEX HOSPITAL

Private stand for two buses in bus parking area at far end of hospital grounds behind the West London Mental Health Unit.

Buses proceed from Bus Lay-By In West Middlesex Hospital Grounds direct to stand, departing to Bus Lay-By In West Middlesex Hospital Grounds. Set down in Bus Lay-by In West Middlesex Hospital Grounds, at Stop HE (BP4200 - West London Mental Health Trust, Last Stop on LOR: BP4200 - West London Mental Health Trust) and pick up in Bus Lay-by In West Middlesex Hospital Grounds, at Stop HE (BP4200 - West London Mental Health Trust, First Stop on LOR: BP4200 - West London Mental Health Trust).

AVAILABILITY: At any time.

OPERATING RESTRICTIONS: No more than 1 bus on Route 481 should be scheduled

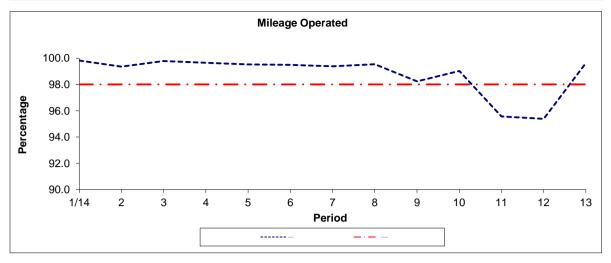
to stand at any one time.

MEAL RELIEFS: No meal relief vehicles to stand at any time. FERRY VEHICLES: No ferry vehicles to park on stand at any time.

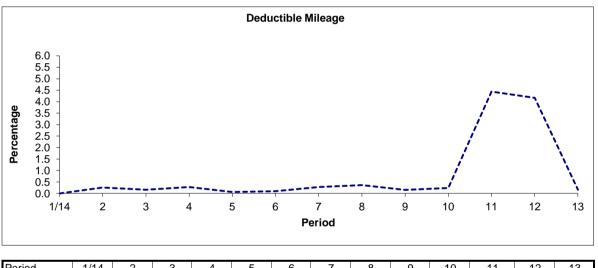
BLIND DISPLAY: West Middlesex Hospital.

OTHER INFORMATION: Toilet facilities availabe within hospital.

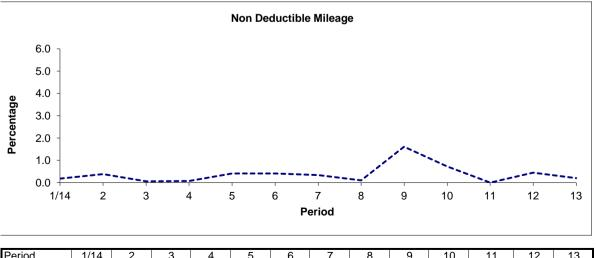
PART B - PERFORMANCE STATISTICS Route 481



| Period | 1/14 | 2 | 3 | 4 | 5 | 6 | 7 | 8 | 9 | 10 | 11 | 12 | 13 |
|--------------|-------|-------|-------|-------|-------|-------|-------|-------|-------|-------|-------|-------|-------|
| 2014/2015 | 99.82 | 99.36 | 99.78 | 99.65 | 99.53 | 99.49 | 99.38 | 99.54 | 98.24 | 99.03 | 95.56 | 95.38 | 99.64 |
| Min Standard | 98.00 | 98.00 | 98.00 | 98.00 | 98.00 | 98.00 | 98.00 | 98.00 | 98.00 | 98.00 | 98.00 | 98.00 | 98.00 |

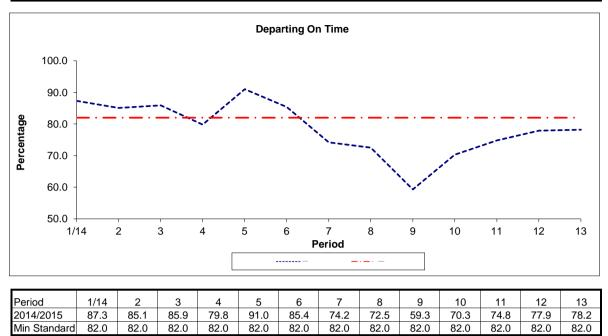


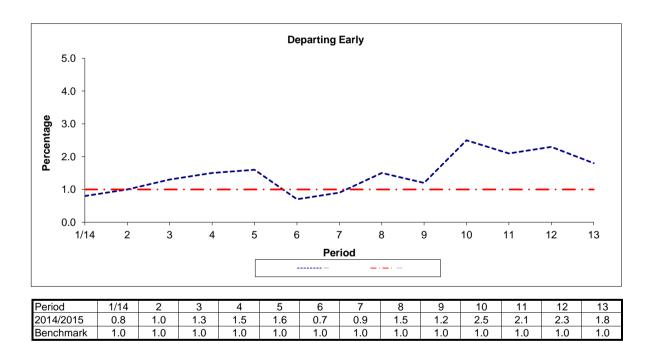
| Period | 1/14 | 2 | 3 | 4 | 5 | 6 | 7 | 8 | 9 | 10 | 11 | 12 | 13 |
|-----------|------|------|------|------|------|------|------|------|------|------|------|------|------|
| 2014/2015 | 0.00 | 0.26 | 0.16 | 0.28 | 0.06 | 0.10 | 0.28 | 0.36 | 0.15 | 0.24 | 4.44 | 4.17 | 0.16 |



| Period | 1/14 | 2 | 3 | 4 | 5 | 6 | 7 | 8 | 9 | 10 | 11 | 12 | 13 |
|-----------|------|------|------|------|------|------|------|------|------|------|------|------|------|
| 2014/2015 | 0.18 | 0.38 | 0.06 | 0.07 | 0.41 | 0.41 | 0.34 | 0.10 | 1.61 | 0.73 | 0.00 | 0.45 | 0.20 |

PART B - PERFORMANCE STATISTICS Route 481





Note: Reliability is actual performance under full iBus (4 weeks data).

Minimum Standards and Benchmarks are those applicable under the new contract.

ROUTE 481 - FULL IBUS RESULTS BY TIME OF DAY QUARTERS 1 TO 4 14/15 (01/04/14 - 31/03/15)

MONDAY - FRIDAY

| Time Period | Expected Buses | On AVL (%) | Linked (%) | Departing On Time (%) | Non Arrival / Not Linked (%) | Departing 8 - 2.5 mins Early (%) | Departing 5 - 15 mins Late (%) |
|-------------|-------------------|------------|------------|-----------------------------|------------------------------------|---|---|
| 0500 - 0700 | 467. | 41.5 | 96.1 | 78.7 | 3.7 | 0.0 | 17.6 |
| 0700 - 1000 | 9,442. | 101.3 | 90.0 | 69.0 | 10.9 | 2.0 | 18.1 |
| 1000 - 1300 | 9,938. | 99.6 | 96.8 | 85.9 | 3.1 | 0.5 | 10.5 |
| 1300 - 1600 | 9,900. | 99.5 | 97.7 | 86.9 | 2.3 | 1.4 | 9.4 |
| 1600 - 1900 | 9,973. | 98.6 | 93.6 | 69.3 | 6.2 | 1.5 | 23.0 |
| 1900 - 2200 | 5,010. | 99.6 | 94.9 | 82.8 | 4.7 | 1.6 | 10.9 |
| Summary | 44,730. | 99.1 | 94.6 | 77.6 | 5.6 | 1.4 | 15.4 |

SATURDAY

| Time Period | Expected Buses | On AVL (%) | Linked (%) | Departing On Time (%) | Non Arrival / Not Linked (%) | Departing 8 - 2.5 mins Early (%) | Departing 5 - 15 mins Late (%) |
|-------------|-------------------|------------|------------|-----------------------------|------------------------------------|---|---|
| | | , , | . , | , , | , , | , , | |
| 0700 - 1000 | 2,067. | 99.4 | 99.3 | 95.7 | 0.6 | 2.8 | 0.8 |
| 1000 - 1300 | 2,071. | 99.4 | 97.7 | 87.5 | 2.3 | 0.9 | 9.4 |
| 1300 - 1600 | 2,063. | 99.4 | 96.1 | 79.0 | 3.8 | 1.4 | 15.8 |
| 1600 - 1900 | 2,069. | 97.5 | 92.5 | 81.3 | 7.2 | 2.7 | 8.8 |
| 1900 - 2200 | 1,043. | 101.0 | 89.5 | 82.4 | 9.8 | 3.7 | 4.1 |
| Summary | 9,313. | 99.2 | 95.6 | 84.3 | 4.3 | 2.0 | 9.3 |

GOOD FRIDAY (NO SUNDAY SERVICE)

| Time Period | Expected Buses | On AVL (%) | Linked (%) | Departing On Time (%) | Non Arrival / Not Linked (%) | Departing 8 - 2.5 mins Early (%) | Departing 5 - 15 mins Late (%) |
|-------------|-------------------|------------|------------|-----------------------------|------------------------------------|---|---|
| 0700 - 1000 | 42. | 100.0 | 100.0 | 100.0 | 0.0 | 0.0 | 0.0 |
| 1000 - 1300 | 42. | 100.0 | 100.0 | 100.0 | 0.0 | 0.0 | 0.0 |
| 1300 - 1600 | 42. | 100.0 | 100.0 | 100.0 | 0.0 | 0.0 | 0.0 |
| 1600 - 1900 | 42. | 100.0 | 100.0 | 100.0 | 0.0 | 0.0 | 0.0 |
| 1900 - 2200 | 21. | 100.0 | 100.0 | 100.0 | 0.0 | 0.0 | 0.0 |
| Summary | 189. | 100.0 | 100.0 | 100.0 | 0.0 | 0.0 | 0.0 |

ALL DAYS

| Time Period | Expected Buses | On AVL (%) | Linked (%) | Departing On Time (%) | Non Arrival / Not Linked (%) | Departing 8 - 2.5 mins Early (%) | Departing 5 - 15 mins Late (%) |
|-------------|-------------------|------------|------------|-----------------------------|------------------------------------|---|---|
| 0500 - 0700 | 467. | 42.2 | 96.1 | 78.7 | 3.7 | 0.0 | 17.6 |
| 0700 - 1000 | 11,551. | 101.0 | 91.7 | 71.5 | 9.9 | 2.1 | 16.5 |
| 1000 - 1300 | 12,051. | 99.5 | 97.0 | 86.2 | 2.9 | 0.6 | 10.3 |
| 1300 - 1600 | 12,005. | 99.5 | 97.5 | 85.6 | 2.5 | 1.4 | 10.4 |
| 1600 - 1900 | 12,084. | 98.4 | 93.4 | 70.8 | 6.3 | 1.6 | 21.3 |
| 1900 - 2200 | 6,074. | 99.8 | 94.0 | 82.8 | 5.4 | 1.9 | 9.9 |
| Summary | 54,232. | 99.1 | 94.8 | 78.6 | 5.4 | 1.5 | 14.6 |

metres

miles

Route 481 TRANCHE 519

 Service change
 24206

 Date
 18/11/2011

 Reason for Issue
 Mileage Update

metres miles

QSI Points are highlighted

| | | OUT DIRECTION | | |
|----------------------|----------------|---------------------------------|--------|-------|
| Timing Point Code | Stop Number | Stop Name | Metres | Miles |
| KINGCB | BP1127 | Cromwell Road Bus Station | | |
| | R0691 | Kingston Station | 329 | 0.20 |
| | BP497 | Wood Street | 280 | 0.17 |
| | BP5452 | Church Grove / the King's Field | 539 | 0.33 |
| | BP5453 | Park Road | 247 | 0.15 |
| | BP1643 | Vicarage Road | 357 | 0.22 |
| | FW15 | Bushy Park Road | 354 | 0.22 |
| SANLHG | FW17 | Shaef Way | 466 | 0.29 |
| | BP5454 | Avenue Road | 405 | 0.25 |
| | FW19 | Maddison Close | 320 | 0.20 |
| | 15907 | Teddington Police Station | 277 | 0.17 |
| TEDDHG | 19484 | Broad Street | 322 | 0.20 |
| | 27534 | Teddington Memorial Hospital | 321 | 0.20 |
| | 27364 | Gloucester Road | 323 | 0.20 |
| | 27363 | Princes Road | 322 | 0.20 |
| FWELSN | 20683 | Fulwell Station | 358 | 0.22 |
| | FW21 | South Road / Fulwell | 230 | 0.14 |
| | 34064 | Fielding Avenue | 359 | 0.22 |
| | 34065 | Staines Road | 527 | 0.33 |
| HPBRCR | 16183 | Willow Way | 399 | 0.25 |
| | 26244 | Heathfield Library | 271 | 0.17 |
| | BP5361 | Longford Road | 236 | 0.15 |
| | BP5359 | Ashley Drive | 243 | 0.15 |
| | BP5357 | Vincam Close | 467 | 0.29 |
| | BP2297 | Constance Road | 307 | 0.19 |
| WHITNR | FW25 | Whitton Library | 351 | 0.22 |
| | 15572 | Whitton / Admiral Nelson | 147 | 0.09 |
| | 25809 | Kneller Road | 353 | 0.22 |
| KNLRAG | 15568 | Kneller Hall | 518 | 0.32 |
| | 15566 | Tayben Avenue | 414 | 0.26 |
| | FW28 | Rugby Road | 221 | 0.14 |
| | BP5023 | Twickenham Trading Est | 278 | 0.17 |
| | FW29 | Varsity Drive | 204 | 0.13 |
| TWICTS | BP1009 | Twickenham Tesco | 188 | 0.12 |
| | 10001 | Trevor Close | 665 | 0.41 |
| | 6411 | Woodstock Avenue | 257 | 0.16 |
| | 6410 | Lynton Close | 299 | 0.19 |
| | 6372 | Isleworth Library | 323 | 0.20 |
| | 20514 | Worton Road | 207 | 0.13 |
| | 3724 | Isleworth War Memorial | 223 | 0.14 |
| | 6368 | Mandeville Road | 298 | 0.19 |
| | BP4199 | West Middlesex Hospital | 388 | 0.24 |
| WMDXHP | BP4200 | West London Mental Health Trust | 199 | 0.12 |
| | | | 10700 | 0.57 |
| TOTA | L ROUTE M | ILEAGE - OUT DIRECTION | 13792 | 8.57 |
| | | | metres | miles |

| | | BACK DIRECTION | | |
|--------------------------------------|----------------|---------------------------------|--------|-------|
| Timing Point Code | Stop Number | Stop Name | Metres | Miles |
| WMDXHP | BP4200 | West London Mental Health Trust | | |
| | BP1557 | West Middlesex Hospital | 945 | 0.59 |
| | 6461 | West Middlesex Hospital | 159 | 0.10 |
| | 6405 | Mandeville Road | 418 | 0.26 |
| | 15225 | Isleworth War Memorial | 201 | 0.12 |
| | 20513 | Isleworth Library | 371 | 0.23 |
| | 27558 | Brantwood Avenue | 225 | 0.14 |
| | 6373 | Lynton Close | 274 | 0.17 |
| | R0871 | Briar Close | 350 | 0.22 |
| TWICTS | BP1009 | Twickenham Tesco | 576 | 0.36 |
| | FW30 | Varsity Drive | 266 | 0.17 |
| | BP5022 | Twickenham Trading Estate | 265 | 0.16 |
| | 15565 | Twickenham Stadium | 280 | 0.17 |
| | 15567 | Tayben Avenue | 238 | 0.15 |
| KNLRAG | 15569 | Kneller Hall | 291 | 0.18 |
| | 25810 | Kneller Road | 638 | 0.40 |
| | 25823 | Whitton / Admiral Nelson | 233 | 0.14 |
| WHITNR | FW26 | Whitton Library | 222 | 0.14 |
| | BP2298 | Constance Road | 455 | 0.28 |
| | BP5356 | Montrose Avenue | 452 | 0.28 |
| | BP5358 | Ashley Drive | 186 | 0.12 |
| | BP5360 | Longford Road | 221 | 0.14 |
| | 26226 | Heathfield Library | 259 | 0.16 |
| HPBRCR | 16182 | Willow Way | 460 | 0.29 |
| | 34066 | Staines Road | 263 | 0.16 |
| | 34063 | Fielding Avenue | 524 | 0.33 |
| | 34832 | South Road / Fulwell | 317 | 0.20 |
| FWELSN | 20682 | Fulwell Station | 340 | 0.21 |
| | 27349 | Princes Road | 334 | 0.21 |
| | 27365 | Gloucester Road | 308 | 0.19 |
| | 6919 | Teddington Memorial Hospital | 269 | 0.17 |
| TEDDHG | R0653 | Broad Street | 296 | 0.18 |
| | R0274 | Teddington Police Station | 314 | 0.20 |
| | BP1642 | Maddison Close | 304 | 0.19 |
| | BP5450 | Avenue Road | 327 | 0.20 |
| SANLHG | FW18 | Shaef Way | 312 | 0.19 |
| | FW16 | Bushy Park Road | 490 | 0.30 |
| | BP1644 | Vicarage Road | 371 | 0.23 |
| | BP5451 | Park Road | 414 | 0.26 |
| | 19569 | Church Grove / the King's Field | 285 | 0.18 |
| 1411000 | R0872 | Wood Street | 518 | 0.32 |
| KINGCB | BP1084 | Cromwell Road Bus Station | 734 | 0.46 |
| | | | | |
| 14705 9.14 | | | | |
| TOTAL ROUTE MILEAGE - BACK DIRECTION | | | metres | miles |