7. Service Specification

Route: 549 Contract Reference: QC55806

This Service Specification forms section 7 of the ITT and should be read in conjunction with the ITT document, Version 1 dated 29 September 2011.

You are formally invited to tender for the provision of the bus service detailed below and in accordance with this Service Specification. Tenderers must ensure that a Compliant Tender is submitted and this will only be considered for evaluation if all parts of the Tender documents, as set out in section 11, have been received by the Corporation by the Date of Tender. The Tender must be fully completed in the required format, in accordance with the Instructions to Tenderers. A Compliant Tender must comply fully with the requirements of the Framework Agreement; adhere to the requirements of the Service Specification; and reflect the price of operating the Services with new vehicles.

Terminus Points	South Woodford Station to Loughton Station
Contract Basis	Incentivised
Commencement Date	11 th March 2017
Vehicle Type	60 capacity, dual door, single deck, minimum 10.8m
	long
Current Maximum Approved	10.8 metres long and 2.44 metres wide
Dimensions	
New Vehicles Mandatory	Yes
Hybrid Price Required	Yes
Sponsored Route	No
Advertising Rights	Operator
Minimum Performance Standard	Departing on Time - No less than 86.00%
Extension Threshold	Departing on Time Threshold - 88.00%
Minimum Operated Mileage	No less than 98.00%
Standard	

The Date of Tender for this ITT is: No later than 12 Noon on Monday 6th June 2016

Tenderers should refer to section 3 of Part A for the Service Specification Explanatory Notes and Appendix B of section 5 for the Example Service Specification of the ITT document.

SERVICE SPECIFICATION

- 1) SERVICE SPEC ROUTE SPECIFICATION INFORMATION
- 2) NOTES
- 3) SCHEDULE REQUIREMENTS & PINCHPOINTS
- 4) OPERATIONAL CONSIDERATIONS
- 5) ROUTE RECORD, CURRENT PERFORMANCE, QSI BY TIME OF DAY, IBUS MILEAGE & QSI POINTS

2) NOTES

Proposed Changes:

At this time, no changes are proposed to the existing service for introduction prior to the commencement of the new Route Agreement for Route No. 549.

Tenderers should note that the following alterations (subject to consultation) are proposed as part of this Service Specification for introduction with the new Route Agreement:

 Mondays to Saturdays daytime frequencies are reduced from every 60 minutes to every 70 minutes.

Requirements for Registration:

The section of Route No. 549 between Hainault, The Lowe and the Essex County Boundary at Fencepiece Road / Tudor Crescent will need to be registered with the Traffic Commissioner for the Eastern Traffic Area 56 days before the operation commences. The registration should be sent to:

Office of the Traffic Commissioner (East of England)
Hillcrest House
386 Harehills Lane
LEEDS
LS9 6NF

Copies of the registration should be sent to:

Essex County Council
Environment Sustainability and Highways
County Hall
Chelmsford, Essex
CM1 1QH

e-mail: publictransport@essex.gov.uk

and to:

Bus and Coach Licensing Team Strategy and Planning TfL Surface Transport 10th Floor, Zone G4 Palestra 197 Blackfriars Road London

SE1 8NJ

e-mail: lsp@tfl.gov.uk

The cost of this and any future variation to this registration are to be met by the Operator.

Operators should provide the following prices:

- 1. Annual diesel price based on minimum 5 year contract.
- Annual hybrid price based on minimum 5 year contract.
 Annual hybrid price with upfront payment of capital difference between diesel and hybrid for 5 year contract.

3) SCHEDULE REQUIREMENTS & PINCHPOINTS

3.1) MONDAY TO SATURDAY SCHEDULE REQUIREMENTS

South Woodfo	rd Station to Loughton	Loughton Stat	ion to South Woodford					
Station	G	Station						
0630, 0740,	Twelve journeys	0700, 0810,	Twelve journeys					
0850, 1000,		0920, 1030,						
1110, 1220,		1140, 1250,						
1330, 1440,		1400, 1510,						
1550, 1700,		1620, 1730,						
1810, 1920		1840, 1950						

4) OPERATIONAL CONSIDERATIONS

4.1) Route No. 549 can suffer unpredictable traffic delays in the South Woodford and Loughton areas.

5) ROUTE RECORD, CURRENT PERFORMANCE, QSI BY TIME OF DAY, IBUS MILEAGE & QSI POINTS

- 5.1) ROUTE RECORD
 As per Busnet printout.
- 5.2) CURRENT PERFORMANCE As per current print out.
- 5.3) QSI BY TIME OF DAY As per current print out.
- 5.4) IBUS MILEAGE & QSI POINTS As per current print out.

LONDON BUSES - ROUTE DESCRIPTION

ROUTE 549: South Woodford Station - Loughton Station

Date of Structural Change: 11 March 2017.

Date of Service Change: 11 March 2017.

Reason for Issue: New Tender.

STREETS TRAVERSED

<u>Towards Loughton Station:</u> Cowslip Road, George Lane, Chigwell Road, Charlie Brown's Roundabout, Chigwell Road, Broadmead Road, St Barnabas Road, Hillside Avenue, Buckhurst Way, Albert Road, Palmerston Road, Victoria Road, Buckhurst Hill Station Forecourt, Victoria Road, Palmerston Road, Buckhurst Hill High Road, Loughton High Road, Old Station Road, Loughton Station Forecourt.

<u>Towards South Woodford Station:</u> Loughton Station Forecourt, Old Station Road, Loughton High Road, Buckhurst Hill High Road, Palmerston Road, Victoria Road, Buckhurst Hill Station Forecourt, Victoria Road, Palmerston Road, Albert Road, Buckhurst Way, Hillside Avenue, St Barnabas Road, Broadmead Road, Chigwell Road, Charlie Brown's Roundabout, Chigwell Road, George Lane.

AUTHORISED STANDS, CURTAILMENT POINTS, & BLIND DESCRIPTIONS

Please note that only stands, curtailment points, & blind descriptions as detailed in this contractual document may be used.

SOUTH WOODFORD, MULBERRY WAY

Public stand for two buses facing west in bus-only link road between Mulberry Way and Primrose Road.

Buses proceed from George Lane via Mulberry Way and Bus Standing Area to stand, departing via Bus Standing Area, Primrose Road, Mulberry Way and Daisy Road to Cowslip Road. Set down in George Lane, at Stop E (7509 - South Woodford Station <>>, Last Stop on LOR: 7509 - South Woodford Station <>>) and pick up in Cowslip Road, at Stop C (29463 - South Woodford Station <>>, First Stop on LOR: 29463 - South Woodford Station <>>).

AVAILABILITY: At any time.

OPERATING RESTRICTIONS: No more than 1 bus on Route 549 should be scheduled

to stand at any one time.

MEAL RELIEFS: No meal relief vehicles to stand at any time. FERRY VEHICLES: No ferry vehicles to park on stand at any time.

BLIND DISPLAY: South Woodford.

OTHER INFORMATION: No toilet facilities available.

BUCKHURST HILL STATION

From Loughton Station.

Buses proceed from Victoria Road via Buckhurst Hill Station Forecourt departing to Victoria Road. Set down in Buckhurst Hill Station Forecourt (BP4836 - Buckhurst Hill Station <>, Last Stop on LOR: BP4695 - Roebuck Lane) and pick up in Buckhurst Hill Station Forecourt (BP4836 - Buckhurst Hill Station <>, First Stop on LOR: BP4836 - Buckhurst Hill Station <>).

From South Woodford Station.

Buses proceed from Victoria Road via Buckhurst Hill Station Forecourt departing to Victoria Road. Set down in Buckhurst Hill Station Forecourt (BP4836 - Buckhurst Hill Station <>, Last Stop on LOR: BP4703 - Buckhurst Court) and pick up in Buckhurst Hill Station Forecourt (BP4836 - Buckhurst Hill Station <>, First Stop on LOR: BP4836 - Buckhurst Hill Station <>).

AVAILABILITY: At any time.

OPERATING RESTRICTIONS: Turning Point Only - Buses must not stand

BLIND DISPLAY: Buckhurst Hill.

LOUGHTON STATION

Private (offside) stand for three buses in west side of approach road on Loughton LUL Station forecourt.

Buses proceed from Loughton Station Forecourt direct to stand, departing to Loughton Station Forecourt. Set down in Loughton Station Forecourt (BP5044 - Loughton Station <>, Last Stop on LOR: BP5044 - Loughton Station <>) and pick up in Loughton Station Forecourt, at stop C (BP4835 - Loughton Station <>, First Stop on LOR: BP4835 - Loughton Station <>).

AVAILABILITY: At any time.

OPERATING RESTRICTIONS: No more than 1 bus on Route 549 should be scheduled

to stand at any one time.

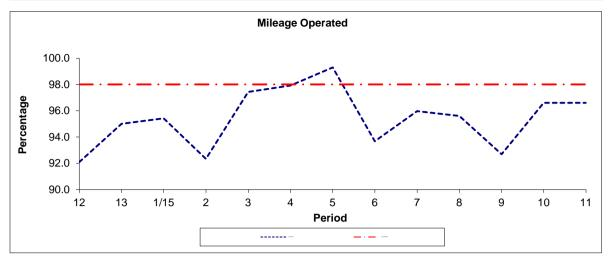
MEAL RELIEFS: No meal relief vehicles to stand at any time. FERRY VEHICLES: No ferry vehicles to park on stand at any time.

BLIND DISPLAY: Loughton.

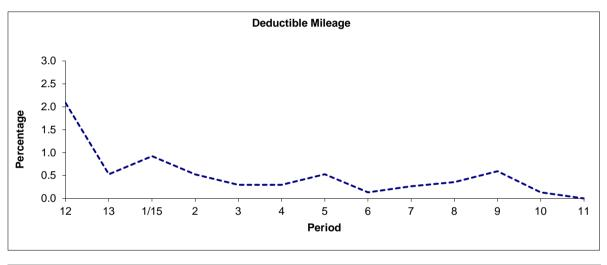
OTHER INFORMATION: Sainsbury's toilets available.

PART B - PERFORMANCE STATISTICS

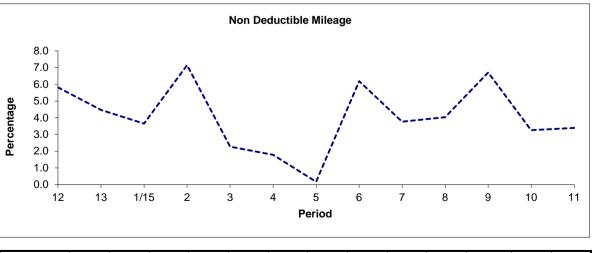
Route 549



Period	12	13	1/15	2	3	4	5	6	7	8	9	10	11
2014/2015	92.10	95.00	95.43	92.34	97.43	97.92	99.30	93.68	95.97	95.61	92.70	96.61	96.61
Min Standard	98.00	98.00	98.00	98.00	98.00	98.00	98.00	98.00	98.00	98.00	98.00	98.00	98.00

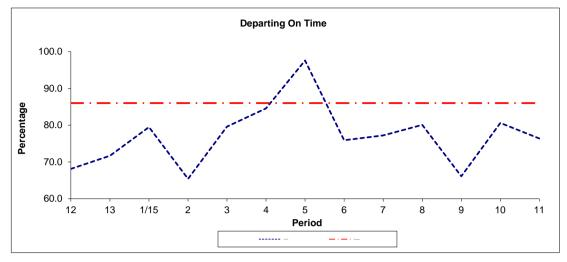


Period	12	13	1/15	2	3	4	5	6	7	8	9	10	11
2014/2015	2.08	0.53	0.92	0.52	0.30	0.30	0.53	0.13	0.27	0.36	0.60	0.13	0.00

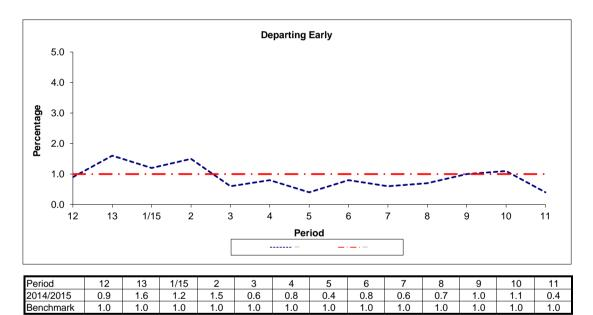


Period	12	13	1/15	2	3	4	5	6	7	8	9	10	11
2014/2015	5.82	4.47	3.65	7.14	2.27	1.78	0.17	6.19	3.76	4.04	6.71	3.26	3.39

PART B - PERFORMANCE STATISTICS Route 549



Period	12	13	1/15	2	3	4	5	6	7	8	9	10	11
2014/2015	68.1	71.7	79.5	65.4	79.6	84.6	97.6	75.9	77.2	80.1	66.1	80.6	76.4
Min Standard	86.0	86.0	86.0	86.0	86.0	86.0	86.0	86.0	86.0	86.0	86.0	86.0	86.0



0.8

0.4

0.8

0.6

1.1

Note: Reliability is actual performance under full iBus (4 weeks data). Minimum Standards and Benchmarks are those applicable under the new contract.

0.6

1.5 1.0

1.6

2014/2015

Benchmark

1.2

ROUTE 549 - FULL IBUS RESULTS BY TIME OF DAY QUARTER 4 14/15 TO QUARTER 3 15/16 (03/01/15 - 08/01/16)

MONDAY - FRIDAY

	Expected	Observed	Observed	Linked Buses		Non Arrival / Not Linked		
Time Range	Buses	Buses	Buses (%)	(%)	On Time (%)	(%)	Early (%)	Late (%)
05:00 - 07:00	1,012.	972.	96.0	98.9	96.7	1.4	1.1	0.8
07:00 - 10:00	4,135.	3,985.	96.4	87.7	75.4	11.4	0.6	12.7
10:00 - 13:00	4,456.	4,454.	100.0	96.6	92.8	3.2	0.4	3.5
13:00 - 16:00	4,448.	4,227.	95.0	97.2	89.0	3.2	0.9	6.9
16:00 - 19:00	4,257.	3,641.	85.5	59.7	42.0	39.8	1.1	17.0
19:00 - 22:00	2,328.	2,253.	96.8	93.1	89.0	6.2	1.1	3.7
All	20,636.	19,532.	94.7	87.1	74.9	14.5	0.8	9.7
Locations								

SATURDAY

Time Range	Expected Buses	Observed Buses	Observed Buses (%)	Linked Buses (%)	On Time (%)	Non Arrival / Not Linked (%)	Early (%)	Late (%)
05:00 - 07:00	184.	183.	99.5	100.0	97.8	0.0	0.0	2.2
07:00 - 10:00	902.	905.	100.3	98.8	96.2	1.1	1.1	1.6
10:00 - 13:00	933.	868.	93.0	90.7	79.8	9.7	0.6	9.9
13:00 - 16:00	894.	858.	96.0	92.1	80.4	8.0	2.5	9.1
16:00 - 19:00	925.	913.	98.7	94.5	88.8	5.7	1.4	4.1
19:00 - 22:00	485.	454.	93.6	97.3	94.2	3.3	1.8	0.6
All	4,323.	4,181.	96.7	94.6	86.1	6.3	1.5	6.1
Locations								

BANK HOLIDAY (NO SUNDAY SERVICE)

	Expected	Observed	Observed	Linked Buses		Non Arrival / Not Linked		
Time Range	Buses	Buses	Buses (%)	(%)	On Time (%)	(%)	Early (%)	Late (%)
05:00 - 07:00	3.	3.	100.0	100.0	100.0	0.0	0.0	0.0
07:00 - 10:00	18.	18.	100.0	100.0	100.0	0.0	0.0	0.0
10:00 - 13:00	18.	18.	100.0	100.0	93.8	0.0	6.2	0.0
13:00 - 16:00	18.	18.	100.0	100.0	94.6	0.0	5.4	0.0
16:00 - 19:00	18.	18.	100.0	100.0	94.9	0.0	5.1	0.0
19:00 - 22:00	9.	9.	100.0	100.0	100.0	0.0	0.0	0.0
All Locations	84.	84.	100.0	100.0	95.9	0.0	4.1	0.0

ALL DAYS

Time Range	Expected Buses	Observed Buses	Observed Buses (%)	Linked Buses (%)	On Time (%)	Non Arrival / Not Linked (%)	Early (%)	Late (%)
05:00 - 07:00	1,199.	1,158.	96.6	99.1	96.9	1.3	1.0	0.9
07:00 - 10:00	5,055.	4,908.	97.1	89.8	77.1	10.5	0.6	11.8
10:00 - 13:00	5,407.	5,340.	98.8	95.6	90.5	4.4	0.4	4.7
13:00 - 16:00	5,360.	5,103.	95.2	96.3	87.6	4.0	1.2	7.2
16:00 - 19:00	5,200.	4,572.	87.9	66.0	48.2	35.3	1.1	15.3
19:00 - 22:00	2,822.	2,716.	96.2	93.8	89.8	5.7	1.2	3.2
All Locations	25,043.	23,797.	95.0	88.4	76.5	13.4	0.9	9.2

Transport for London - QSI Points and Live Mileage List

Route 549 Service change 19027

25 September 2009 Date

QSI Points are highlighted

		OUT DIRECTION		
iming Point Code	S top Number	S top Name	Metres	Miles
S WDFMW S	SWDFMW S OL	TH WOODFORD, MULBERRY W	'AY	
SWDFSN	29463	S outh Woodford S tation	0	0.00
	15501	C hig well R oad	188	0.12
	35166	Onslow Gardens	221	0.14
	R 0499	Southend Road	362	0.22
	35170	Raven Road	358	0.22
	35172	Maybank Road	288	0.18
	BP2504	C higwell R oad	504	0.31
	BP2505	Orchard Estate	315	0.20
	29222	S pring Gardens	336	0.21
WDFDSN	29221	Woodford Station	439	0.27
	29218	Hillside Close	414	0.26
	29216	Heronway	341	0.21
	29214	Bush Road	362	0.22
	BP4700	Monkhams Inn	385	0.24
	BP4701	Oak Rise	386	0.24
	BP4702	C edar C lose	347	0.22
	BP4703	B uckhurs t C ourt	207	0.13
BUCKSN	BP4836	Buckhurst Hill Station	303	0.19
	BP4704	R oebuck Lane	323	0.20
	BP4705	Westbury Road	318	0.20
	BP4706	The Green	321	0.20
	BP4724	Russell Road	129	0.08
	BP4725	C ricket G round	432	0.27
	BP4832	North Farm	841	0.52
	BP4726	S pring Grove	435	0.27
	BP4931	Upper Park	302	0.19
	BP4727	The Crown	343	0.21
LGTNSN	BP5044	Loughton S tation	262	0.16
LGTNS N S	LGTNS N S	LOUGHTON STATION	0	0.00
			9462	5.88
TO	TAL ROUTE MILE	9462	5.88	

metres

miles

		BACK DIRECTION		
iming Point Code	Stop Number	Stop Name	Metres	Miles
LGTNSNS	LGTNS N S	LOUGHTON STATION	Menes	Milles
LGTNSN	BP4835	Loughton Station	0	0.00
EGINSIN	BP 4728	S a insbury's	238	0.15
	RP4828	The Crown	238	0.13
	BP 4830	The Crescent	358	0.22
	BP 4770	S pring Grove	249	0.15
	BP 4833	North Farm	428	0.27
	BP 4771	Cricket Ground	724	0.45
	BP 4772	Russell Road	348	0.73
	BP 4693	The Green	310	0.19
	BP 4694	Westbury Road	356	0.13
	BP 4695	Roebuck Lane	331	0.21
BUCKSN	BP 4836	Buckhurst Hill Station	257	0.16
BOCKSIV	BP 4696	Beatrice Court	390	0.24
	BP 4697	Cedar Close	208	0.13
	BP 4698	Birch Close	270	0.17
	BP 4699	Monkhams Inn	387	0.17
	29213	Bush Road	366	0.24
	29217	Heronway	369	0.23
	29219	S pencer Close	365	0.23
WDFDSN	29220	Woodford Station	268	0.23
WDFD3N	29223	S t Anthony's Avenue	378	0.23
	BP 2503	S pring Gardens	190	0.12
	BP 2506	Orchard Estate	422	0.26
	15494	Broadmead Road	348	0.22
	35173	Maybank Road	473	0.29
	35173	Charlie Browns	249	0.15
	R 0498	S outhend Road	292	0.18
	35167	Onslow Gardens	241	0.15
	15500	Hermon Hill	294	0.18
SWDESN	7509	South Woodford Station	224	0.14
WDFMW S		OUTH WOODFORD, MULBERRY WA	0	0.00
AT DE IVIV 3	2 ANDLIAIN 2 (JOHN WOODFORD, MOEBERRY WA	U	0.00
TOT	AL BOUTE ME	EAGE - BACK DIRECTION	9560	5.94
101	AL KUUTE MILI	EAGE - BACK DIKECTION		

metres

TOTAL ROUTE MILEAGE - BACK DIRECTION

TRANCHE 558