7. Service Specification

Route: N20 QC41802

This Service Specification forms section 7 of the ITT and should be read in conjunction with the ITT document, Version 1 dated 29 September 2011.

You are formally invited to tender for the provision of the bus service detailed below and in accordance with this Service Specification. Tenderers must ensure that a Compliant Tender is submitted and this will only be considered for evaluation if all parts of the Tender documents, as set out in section 11, have been received by the Corporation by the Date of Tender. The Tender must be fully completed in the required format, in accordance with the Instructions to Tenderers. A Compliant Tender must comply fully with the requirements of the Framework Agreement; adhere to the requirements of the Service Specification; and reflect the price of operating the Services with new vehicles.

Terminus Points	Barnet High Street, Barnet Church and Trafalgar
	Square
Contract Basis	Incentivised
Commencement Date	27 th July 2013
Vehicle Type	87 capacity, dual door, double deck buses
Current Maximum Approved	10.1 metres long and 2.55 metres wide
Dimensions	
New Vehicles Mandatory	No
Hybrid Price Required	No
Sponsored Route	No
Departing on Time	No less than 82.00%
Advertising Rights	Operator
Minimum Operated Mileage	No less than 99.00%
Standard	

The Date of Tender for this ITT is: No later than 12 Noon on 9th July 2012.

Tenderers should refer to section 3 of Part A for the Service Specification Explanatory Notes and Appendix B of section 5 for the Example Service Specification of the ITT document.

SERVICE SPECIFICATION

- 1) SERVICE SPEC ROUTE SPECIFICATION INFORMATION
- 2) NOTES
- 3) SCHEDULE REQUIREMENTS
- 4) OPERATIONAL CONSIDERATIONS
- 5) ROUTE RECORD, CURRENT PERFORMANCE, QSI BY TIME OF DAY, IBUS MILEAGE & QSI POINTS

2) NOTES

Proposed Changes:

At this time, no changes are proposed to the existing service for introduction prior to the commencement of the new Route Agreement for Route No. N20.

Tenderers should note that the following alterations (subject to consultation) are proposed as part of this Service Specification for introduction with the new Route Agreement:

Weekend night frequencies are increased from every 12 minutes to every 10 minutes.

3) SCHEDULE REQUIREMENTS

3.1) SUNDAY NIGHTS/MONDAY MORNINGS

Barnet High St	reet, Barnet Church and	Trafalgar Square, East Side to Barnet High					
Trafalgar Squa	re, Whitehall	Street, Barnet Church					
First departure	no later than 2330.	First departure no later than 0005.					
2325 - 0505	Every 30 minutes	2400 - 0540 Every 30 minutes					
Last departure	no earlier than 0500.	Last departure no earlier than 0535.					

3.2) MONDAY NIGHTS/TUESDAY MORNINGS TO THURSDAY NIGHTS/ FRIDAY MORNINGS

Barnet High St	reet, Barnet Church and	Trafalgar Square, East Side to Barnet High					
Trafalgar Squa	re, Whitehall	Street, Barnet Church					
First departure	no later than 2400.	First departure no later than 0035.					
2355 - 0505	Every 30 minutes	0030 - 0540 Every 30 minutes					
Last departure	no earlier than 0500.	Last departure no earlier than 0535.					

3.3) FRIDAY NIGHTS/SATURDAY MORNINGS

Barnet High St	reet, Barnet Church and	Trafalgar Square, East Side to Barnet High				
Trafalgar Squa	re, Whitehall	Street, Barnet Church				
First departure	e no later than 2400.	First departure no later than 0035.				
2355 - 0430	Every 10 minutes	0030 - 0540	Every 10 minutes			
0431 - 0505	Every 15 minutes					
Last departure	e no earlier than 0500.	Last departure no earlier than 0535.				

3.4) SATURDAYS NIGHTS/SUNDAYS MORNINGS

Barnet High St	reet, Barnet Church and	Trafalgar Square, East Side to Barnet High				
Trafalgar Squa	re, Whitehall	Street, Barnet Church				
First departure	no later than 2400.	First departure no later than 0035.				
2355 - 0430	Every 10 minutes	0030 - 0535 Every 10 minutes				
0431 - 0500	Every 15 minutes	0536 - 0605 Every 15 minutes				
0501 - 0635	Every 30 minutes	0606 - 0710 Every 30 minutes				
Last departure	no earlier than 0630.	Last departur	e no earlier than 0705.			

4) OPERATIONAL CONSIDERATIONS

- 4.1) Route No. N20 should co-ordinate with the finish and start times of the High Barnet branch of the Northern line where possible.
- 4.2) Route No. N20 can suffer unpredictable traffic delays in the Camden Town, Charing Cross Road and Trafalgar Square areas.
- 4.3) As a result of a higher number of passengers at Trafalgar Square, loading times may be longer.

5) ROUTE RECORD, CURRENT PERFORMANCE, QSI BY TIME OF DAY, IBUS MILEAGE & QSI POINTS

- 5.1) ROUTE RECORD
 As per Busnet Printout.
- 5.2) CURRENT PERFORMANCE As per current print out.
- 5.3) QSI BY TIME OF DAY As per current print out.
- 5.4) IBUS MILEAGE & QSI POINTS As per current print out.

Printed On: 10 May 2012 14:25:13

LONDON BUSES - ROUTE DESCRIPTION

ROUTE N20: Barnet Church - Trafalgar Square

Date of Structural Change: 27 July 2013. Date of Service Change: 27 July 2013.

Reason for Issue: New Tender.

STREETS TRAVERSED

Towards Trafalgar Square: Barnet High Street, Barnet Hill, Great North Road, Station Road, Great North Road, Whetstone High Road, North Finchley High Road, Tally Ho Bus Station, Ballards Lane, Regent's Park Road, East End Road, East Finchley High Road, Great North Road, Archway Road, St John's Way, Junction Road, Fortess Road, Kentish Town Road, Camden Street, Camden Road, Bayham Street, Crowndale Road, Eversholt Street, Euston Bus Station, Euston Road, Gower Street, Bedford Square, Bloomsbury Street, Shaftesbury Avenue, High Holborn, Shaftesbury Avenue, Charing Cross Road, St Martin's Place, Trafalgar Square (East Side), Charing Cross, Whitehall.

Towards Barnet Church: Trafalgar Square (East Side), St Martin's Place, Charing Cross Road, St Giles High Street, New Oxford Street, Tottenham Court Road, Euston Road, Euston Bus Station, Eversholt Street, Lidlington Place, Harrington Square, Hampstead Road, Camden High Street, Kentish Town Road, Fortess Road, Junction Road, Highgate Hill, Tollhouse Way, Archway Road, Bakers Lane, North Hill, Great North Road, High Road East Finchley, East End Road, Regent's Park Road, Ballards Lane, North Finchley High Road, Whetstone High Road, Great North Road, Barnet Hill, Barnet High Street.

AUTHORISED STANDS, CURTAILMENT POINTS, & BLIND DESCRIPTIONS

Please note that only stands, curtailment points, & blind descriptions as detailed in this contractual document may be used.

BARNET, HIGH STREET

Public stand for 3 buses on west side of Barnet High Street commencing 15 metres south of Fitzjohn Avenue and extending 36.2 metres south.

Buses proceed from Barnet High Street direct to stand, departing via Barnet High Street, High Street and Wood Street Slip Road to Barnet High Street. Set down in Barnet High Street, at Stop M (9926 - Fitzjohn Avenue, Last Stop on LOR: 9926 - Fitzjohn Avenue) and pick up in Barnet High Street, at Stop G (4127 - Barnet High Street / Barnet Church, First Stop on LOR: 4127 - Barnet High Street / Barnet Church).

AVAILABILITY: At any time.

OPERATING RESTRICTIONS: No more than 2 buses on Route N20 should be

scheduled to stand at any one time.

MEAL RELIEFS: No meal relief vehicles to stand at any time. FERRY VEHICLES: No ferry vehicles to park on stand at any time.

BLIND DISPLAY: Barnet Church.

OTHER INFORMATION: No toilet facilities currently available.

TOTTERIDGE & WHETSTONE STATION (from TRAFALGAR SQUARE)

Private stand for 1 bus in Allum Way on east side of marked turning circle at entrance to main car park area of Totteridge & Whetstone Station.

Buses proceed from Whetstone High Road via Totteridge Lane, Allum Way and Totteridge Station Car Park to stand, departing via Totteridge Station Car Park, Allum Way and Totteridge Lane to Whetstone High Road. Set down in Whetstone High Road, at Stop I (9909 - Oakleigh Road North, Last Stop on LOR: 9909 - Oakleigh Road North) and pick up in Whetstone High Road, at Stop E (9910 - Oakleigh Road North, First Stop on LOR: 9910 - Oakleigh Road North).

AVAILABILITY: At any time.

OPERATING RESTRICTIONS: Unscheduled curtailments only.

MEAL RELIEFS: No meal relief vehicles to stand at any time. FERRY VEHICLES: No ferry vehicles to park on stand at any time.

BLIND DISPLAY: Totteridge & Whetstone.

NORTH FINCHLEY, KINGSWAY (from TRAFALGAR SQUARE)

Public stand for 1 bus on north side of Kingsway outside North Finchley Bus Station commencing 13 metres east of lamp standard No. 2 and extending 13 metres west. Buses proceed from Ballards Lane via Kingsway to stand, departing via Kingsway and North Finchley High Road to Tally Ho Bus Station. Set down in Kingsway, at Stop S (BP4376 - North Finchley Bus Station, Last Stop on LOR: 6117 - Woodberry Grove) and pick up in Tally Ho Bus Station, at Stop P (OC568 - North Finchley Bus Station, First Stop on LOR: OC568 - North Finchley Bus Station).

AVAILABILITY: At any time.

OPERATING RESTRICTIONS: Unscheduled curtailments only

MEAL RELIEFS: No meal relief vehicles to stand at any time. FERRY VEHICLES: No ferry vehicles to park on stand at any time.

BLIND DISPLAY: North Finchley.

EAST FINCHLEY STATION FORECOURT (from TRAFALGAR SQUARE)

Private stand for one bus on east side of station forecourt, commencing outside the entrance of the Underground Station and extending 12 metres.

Buses proceed from East Finchley High Road via East Finchley Station Forecourt to stand, departing via East Finchley Station Forecourt to East Finchley High Road. Set down in East Finchley High Road, at Stop E (14632 - East Finchley Station <>, Last Stop on LOR: 14632 - East Finchley Station <>) and pick up in East Finchley High Road, at Stop G (27477 - East Finchley Station <>).

AVAILABILITY: At any time.

OPERATING RESTRICTIONS: Unscheduled curtailments only.

MEAL RELIEFS: No meal relief vehicles to stand at any time. FERRY VEHICLES: No ferry vehicles to park on stand at any time.

BLIND DISPLAY: East Finchley.

EAST FINCHLEY STATION, GREAT NORTH ROAD (from Barnet Church)

Public stand on west side of Great North Road, commencing at a point 7 metres north of the southern flank wall of No. 6 Wellington Place and extending 18 metres south. Buses proceed from East Finchley High Road via The Bishops Avenue, Aylmer Road and Great North Road to stand, departing to Great North Road. Set down in East Finchley High Road, at Stop G (27477 - East Finchley Station <>, Last Stop on LOR: 27477 - East Finchley Station <>) and pick up in Great North Road, at Stop D (9878 - The Bishops Avenue, First Stop on LOR: 9878 - The Bishops Avenue).

AVAILABILITY: At any time.

OPERATING RESTRICTIONS: Unscheduled curtailments only.

MEAL RELIEFS:

No meal relief vehicles to stand at any time.

FERRY VEHICLES:

No ferry vehicles to park on stand at any time.

BLIND DISPLAY: East Finchley.

ARCHWAY STATION, MACDONALD ROAD

Private stand for up to 16 buses in Bus Parking Area between east side of MacDonald Road and north side of Vorley Road.

From Barnet Church.

Buses proceed from St John's Way via Highgate Hill, Macdonald Road and Bus Parking Area to stand, departing via Bus Parking Area and Vorley Road to Junction Road. Set down in Macdonald Road, at Alighting Point (26434 - Archway Station <> / Macdonald Road, Last Stop on LOR: 67 - Whittington Hospital) and pick up in Junction Road, at Stop V (12619 - Archway Station <> / Junction Road).

From Trafalgar Square.

Buses proceed from Junction Road via Highgate Hill, Macdonald Road and Bus Parking Area to stand, departing via Bus Parking Area, Vorley Road, Junction Road, Highgate Hill, Tollhouse Way, Archway Road and St John's Way to Junction Road. Set down in Junction Road, at Stop V (12619 - Archway Station <> / Junction Road, Last Stop on LOR: 12619 - Archway Station <> / Junction Road) and pick up in Junction Road, at Stop W (33985 - Archway Station <>).

AVAILABILITY: At any time.

OPERATING RESTRICTIONS: Unscheduled curtailments only.

MEAL RELIEFS: No meal relief vehicles to stand at any time. FERRY VEHICLES: No ferry vehicles to park on stand at any time.

BLIND DISPLAY: Archway.

CAMDEN TOWN, CAMDEN GARDENS (from TRAFALGAR SQUARE)

Public stand for three buses on north side of Camden Gardens, commencing 3 metres west of Camden Street and extending 31 metres west to a point 3 metres east of Kentish Town Road.

Buses proceed from Kentish Town Road via Camden Gardens to stand, departing via Camden Gardens and Camden Street to Camden Road. Set down in Kentish Town Road, at Stop L (20407 - Camden Town / Kentish Town Road, Last Stop on LOR: 20407 - Camden Town / Kentish Town Road) and pick up in Camden Road, at Stop S (324 - Camden Town Station <>, First Stop on LOR: 324 - Camden Town Station <>).

AVAILABILITY: At any time.

OPERATING RESTRICTIONS: Unscheduled curtailments only.

MEAL RELIEFS: No meal relief vehicles to stand at any time. FERRY VEHICLES: No ferry vehicles to park on stand at any time.

BLIND DISPLAY: Camden Town.

CAMDEN TOWN, BAYHAM STREET (from Barnet Church)

Public stand on east side of Bayham Street, commencing opposite the party wall of "The Laurel Tree"/AFCO 95-111 and extending 26 metres south.

.

Buses proceed from Camden Road via Bayham Street to stand, departing via Bayham Street and Pratt Street to Camden High Street. Set down in Camden Road, at Stop S (324 - Camden Town Station <>, Last Stop on LOR: 324 - Camden Town Station <>) and pick up in Camden High Street, at Stop Y (34182 - Camden Town Station <>, First Stop on LOR: 34182 - Camden Town Station <>).

AVAILABILITY: At any time.

OPERATING RESTRICTIONS: Unscheduled curtailments only.

MEAL RELIEFS:

No meal relief vehicles to stand at any time.

FERRY VEHICLES:

No ferry vehicles to park on stand at any time.

BLIND DISPLAY: Camden Town.

MORNINGTON CRESCENT STATION (from Barnet Church)

Public stand for two buses on east side (offside) of Hampstead Road, commencing 49 metres south of Harrington Square (north arm) and extending 26 metres south. Buses proceed from Crowndale Road via Hampstead Road, Harrington Square (East And South Sides) and Hampstead Road to stand, departing to Hampstead Road. Set down in Hampstead Road, at Stop D (33290 - Mornington Crescent Station <>, Last Stop on LOR: 36859 - Pratt Street) and pick up in Hampstead Road, at Stop A (14639 - Mornington Crescent Station <>, First Stop on LOR: 14639 - Mornington Crescent Station <>).

AVAILABILITY: At any time.

OPERATING RESTRICTIONS: Unscheduled curtailments only.

MEAL RELIEFS: No meal relief vehicles to stand at any time. FERRY VEHICLES: No ferry vehicles to park on stand at any time.

BLIND DISPLAY: Mornington Crescent.

EUSTON BUS STATION, REAR STAND (from Barnet Church)

Private stand for two buses on Route 476 in rear corner of Euston Bus Station. Buses proceed from Eversholt Street via Euston Bus Station to stand, departing to Euston Bus Station. Set down in Eversholt Street, at Stop B (8341 - Euston Station <> #, Last Stop on LOR: 8341 - Euston Station <> #) and pick up in Euston Bus Station, at Stop C (36512 - Euston Station <> #, First Stop on LOR: 36512 - Euston Station <> #).

AVAILABILITY: At any time.

OPERATING RESTRICTIONS: No more than 1 bus on Route N20 should be scheduled

to stand at any one time.

MEAL RELIEFS:

No meal relief vehicles to stand at any time.

FERRY VEHICLES:

No ferry vehicles to park on stand at any time.

BLIND DISPLAY: Euston.

WARREN STREET STATION (from Barnet Church)

Buses proceed from Euston Road via Gower Street and Grafton Way departing to Tottenham Court Road. Set down in Euston Road, at Stop P (672 - Euston Square Station <>, Last Stop on LOR: 672 - Euston Square Station <>) and pick up in Tottenham Court Road, at Stop X (8348 - Warren Street Station <>, First Stop on LOR: 8348 - Warren Street Station <>).

AVAILABILITY: At any time.

OPERATING RESTRICTIONS: Turning Point Only - Buses must not stand

BLIND DISPLAY: Warren Street.

TRAFALGAR SQUARE, NORTHUMBERLAND AVENUE, SOUTH SIDE

Public stand for four buses on south side of Northumberland Avenue in 2 parts:

- 1. For two buses commencing at a point 16 metres east of the centre-line of Great Scotland Yard, extending 25 metres east;
- 2. For two buses commencing at a point 55 metres west of centre-line of Whitehall Place, extending 25 metres east.

Buses proceed from Whitehall via Whitehall Place and Northumberland Avenue to stand, departing via Northumberland Avenue and Charing Cross to Trafalgar Square (East Side). Set down in Whitehall, at Stop N (152 - Whitehall / Trafalgar Square, Last Stop on LOR: 152 - Whitehall / Trafalgar Square) and pick up in Trafalgar Square (east Side), at Stop C (BP3504 - Trafalgar Sq / Charing Cross Stn <> #, First Stop on LOR: BP3504 - Trafalgar Sq / Charing Cross Stn <> #).

AVAILABILITY: At any time.

OPERATING RESTRICTIONS: No more than 2 buses on Route N20 should be

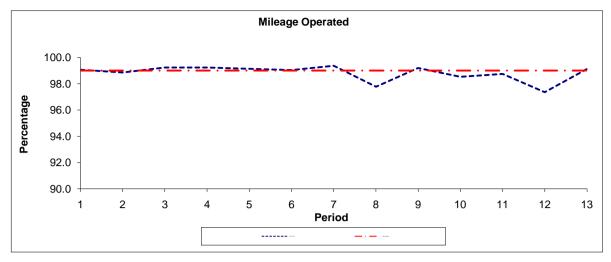
scheduled to stand at any one time.

MEAL RELIEFS: No meal relief vehicles to stand at any time. FERRY VEHICLES: No ferry vehicles to park on stand at any time.

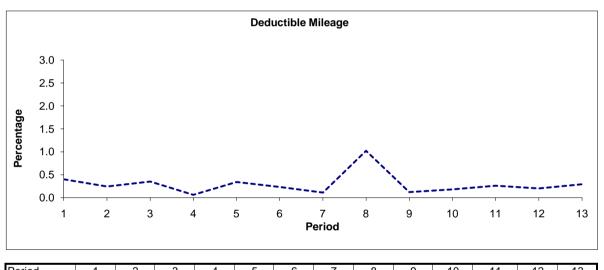
BLIND DISPLAY: Trafalgar Square.

OTHER INFORMATION: Toilet facilities available (24 hours).

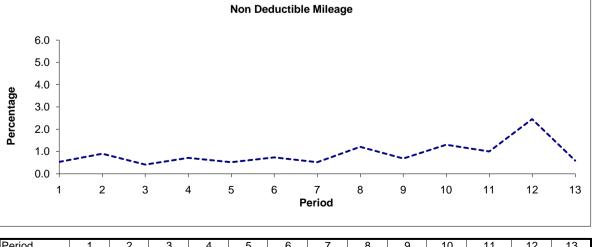
PART B - PERFORMANCE STATISTICS Route N20



Period	1	2	3	4	5	6	7	8	9	10	11	12	13
2011/2012	99.07	98.86	99.24	99.23	99.14	99.04	99.37	97.77	99.20	98.52	98.74	97.35	99.12
Min Standard	99.00	99.00	99.00	99.00	99.00	99.00	99.00	99.00	99.00	99.00	99.00	99.00	99.00



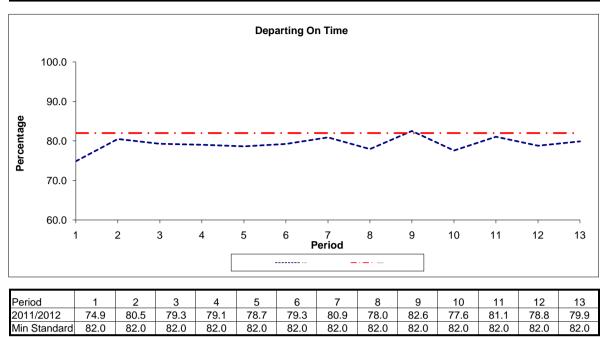
2011/2012 0.4	0.24											
2011/2012 0.1	0.24	0.35	0.06	0.34	0.23	0.11	1.02	0.12	0.18	0.26	0.20	0.29

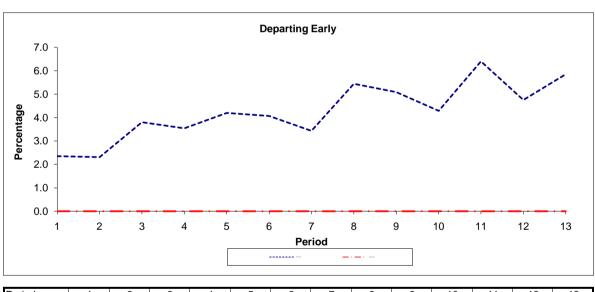


Period	1	2	3	4	5	6	7	8	9	10	11	12	13
2011/2012	0.53	0.90	0.41	0.71	0.52	0.73	0.52	1.21	0.68	1.30	1.00	2.45	0.59

Note: Mileage is based on 4 weeks data

PART B - PERFORMANCE STATISTICS Route N20





Period	1	2	3	4	5	6	7	8	9	10	11	12	13
2011/2012	2.4	2.3	3.8	3.5	4.2	4.1	3.4	5.4	5.1	4.3	6.4	4.8	5.9
Benchmark	0.0	0.0	0.0	0.0	0.0	0.0	0.0	0.0	0.0	0.0	0.0	0.0	0.0

Note: Reliability is actual performance under full iBus (4 weeks data).

Minimum Standards and Benchmarks are those applicable under the new contract.

ROUTE N20 - FULL IBUS RESULTS BY TIME OF DAY

QUARTERS 1 to 4 2011/12 (01/04/11 - 31/03/12)

MONDAY - FRIDAY

0000 - 0500 Summary	54,682. 54,682 .	100.5	98.5 98.5	82.5	` '	5.1	10.1
Time Period	Expected Buses	On AVL (%)	Linked (%)	Departing On Time (%)	Non Arrival / Not Linked (%)	Departing 8 - 2.5 mins Early (%)	Departing 5 - 15 mins Late (%)

SATURDAY

Time Period	Expected Buses	On AVL (%)	Linked (%)	Departing On Time (%)	Non Arrival / Not Linked (%)	Departing 8 - 2.5 mins Early (%)	Departing 5 - 15 mins Late (%)
0000 - 0500	27,963.	98.5	94.5	79.6	5.1	3.6	11.7
Summary	27,963.	98.5	94.5	79.6	5.1	3.6	11.7

SUNDAY AND BANK HOLIDAYS

Time Period	Expected Buses	On AVL (%)	Linked (%)	Departing On Time (%)	Non Arrival / Not Linked (%)	Departing 8 - 2.5 mins Early (%)	Departing 5 - 15 mins Late (%)
0000 - 0500	28,136.	99.5	92.8	72.5	7.6	3.1	16.9
Summary	28,136.	99.5	92.8	72.5	7.6	3.1	16.9

ALL DAYS

Time Period	Expected Buses	On AVL (%)	Linked (%)	Departing On Time (%)	Non Arrival / Not Linked (%)	Departing 8 - 2.5 mins Early (%)	Departing 5 - 15 mins Late (%)
0000 - 0500	110,781.	99.8	96.0	` ,	` ,	4.3	12.1
Summary	110,781.	99.8	96.0	79.4	4.3	4.3	12.1

 Route
 N20

 Service change
 24527

 Date
 20/09/2011

Reason for Issue Mileage Update

Locations shaded in blue denote QSI points under Full iBus

MRAISN	Code	Stop Number	Stop Name	Metres	Miles
1992 Fortier Lane 422 0.26 1992 Potter Lane 422 0.26 1933 Barnet Odeon 130 0.08 1937 Diusdale Gardens 334 0.21 1937 Walfield Avenue 191 0.12 19915 Friem Mount Drive 344 0.21 19917 Walfield Avenue 191 0.12 19918 Abrilled Avenue 315 0.20 19919 Ocableigh Road North 254 0.16 19908 Friem Barnet Lane 233 0.14 19908 Friem Barnet Lane 233 0.14 19908 Derwent Crescent 321 0.20 1956 Finchley Park 407 0.25 18008 Ravensdale Avenue 261 0.16 19901 Tally Ho Comer 327 0.20 18008 Ravensdale Avenue 261 0.16 1901 Tally Ho Comer 327 0.20 1817 Tally Ho Comer 327 0.20 1818 Ocale Tally Ho Comer 327 0.20 1819 Comer 327 0.20 1810 Comer 328 0.20 1810	BRNTHS	4127	Barnet High Street / Barnet Church		
	HBARSN	1478	Meadway / High Barnet Station	225	0.14
				340	0.21
1333 Barnet Odeon 130 0.08 9919 Dindside Gardens 334 0.21 1378 Lyonsdown Road 421 0.26 19917 Walfeld Avenue 191 0.12 19915 Frierm Mount Drive 344 0.21 19915 Frierm Mount Drive 344 0.21 19915 Frierm Mount Drive 345 0.20 19916 Oakleigh Road North 254 0.16 19906 Derwent Crescent 321 0.20 19906 Derwent Crescent 322 0.16 19906 Derwent Crescent 327 0.20 19906 Derwent Crescent 328 0.22 0.22 19906 Derwent Crescent 337 0.25 19906 Derwent Crescent 339 0.22 19906 Derwent Crescent 339 0.22 19906 Derwent Crescent 339 0.25 19906 Derwent Crescent 339 0.25 19906 Derwent Crescent 339 0.25 19906 Derwent Crescent 339 0.21 19906 Derwent Crescent 339 0.22 0.15 1990			· ·		
9917 Walfield Avenue 191 0.12 9915 Firem Mount Drive 344 0.21 9916 Chank Avenue 315 0.20 9916 Chank Avenue 315 0.20 9910 Oakleigh Road North 254 0.16 9906 Derwent Crescent 321 0.20 9906 Ravensdale Avenue 261 0.16 9901 Tally Ho Comer 327 0.20 9911 Tally Ho Comer 327 0.20 6114 Christchurch Avenue 432 0.27 6112 Granville Road 140 0.09 6108 Esex Park 348 0.22 2758 Long Lane 394 0.24 6108 Esex Park 348 0.22 778 Long Lane 397 0.25 789 Long Lane 397 0.25 780 Long Lane 397					
WHETGF 4623 Chandos Avenue 315 0.20 WHETGF 4623 Athenaeum Road 338 0.21 WHETGF 4623 Athenaeum Road 338 0.21 19906 Derwent Crescent 231 0.14 19906 Derwent Crescent 321 0.20 1556 Finchley Park 407 0.25 80008 Ravensdale Avenue 261 0.16 9901 Tally Ho Corner 327 0.20 NTFYS OC568 North Finchley Bus Station 318 0.20 NEVEX 6114 Christhurth Avenue 432 0.27 6112 Granville Road 140 0.09 1618 Essex Park 348 0.22 2775 Long Lane 394 0.24 FNCHCS 2760 Finchley Perrial Station 288 0.38 15677 Hendon Lane 397 0.25 127 0.21 15678 Bast End Road 203 <		3778		421	0.26
MHETGF		9917	Walfield Avenue	191	0.12
WHETGF 4653 Athenaeum Road 338 0.21 9910 Oskielgin Road North 254 0.16 9906 Derwent Crescent 321 0.20 1556 Friem Barnet Lane 231 0.20 80008 Ravensdale Avenue 261 0.16 9901 Tally Ho Corner 327 0.20 6114 Christhruch Avenue 432 0.27 6112 Granville Road 140 0.09 6112 Granville Road 140 0.09 6118 Essex Park 348 0.22 2758 Long Lane 394 0.24 FNCHCS 2760 Fischley Central Station 288 0.18 15677 Hendon Lane 397 0.25 2297 East End Road 203 0.13 34043 Holimwood Gardens 577 0.36 16504 Manor View 172 0.11 16505 Basing Way 244 0.15 <tr< td=""><td></td><td>9915</td><td>Friern Mount Drive</td><td>344</td><td>0.21</td></tr<>		9915	Friern Mount Drive	344	0.21
P910		9913	Chandos Avenue	315	0.20
9908 Friem Barnet Lane 233 0.14 9906 Derwent Crescent 321 0.20 1556 Finchley Park 407 0.25 80008 Ravensdale Avenue 261 0.16 9901 Tally Ho Corner 327 0.20 16114 Christchurch Avenue 432 0.27 6114 Christchurch Avenue 432 0.27 6112 Granville Road 140 0.09 6108 Essex Park 348 0.22 2758 Long Lane 394 0.24 15677 Hendon Lane 397 0.25 15677 Hendon Lane 397 0.25 15677 Hendon Lane 397 0.25 1297 East End Road 203 0.13 34043 Holimwood Garders 507 0.36 16504 Manor View 172 0.11 16506 Basing Way 244 0.15 16508 Ossulton Way 285 0.18 16510 Trinity Avenue 343 0.21 16511 Stanley Road 242 0.15 16512 High Road East Frinchley 519 0.32 1034 Fast Frinchley Road 242 0.15 16511 Stanley Road 242 0.15 19877 The Bishops Avenue 215 0.13 19871 North Hill 373 0.23 19871 North Hill 373 0.23 19871 North Hill 373 0.23 19861 Waterlow Road 256 0.16 1998 Misswell Hill Road 252 0.16 HIGHSN 9431 Highpate Station 226 0.16 HIGHSN 9431 Highpate Station 226 0.16 HIGHSN 9431 Highpate Station 254 0.16 1149 Personal Road 277 0.17 17FKSN 198 Kentsh Town Road 277 0.17 17FKSN 199 Kentsh Town Road 277 0.17 17FKSN 198 Kentsh Town Station 256 0.16 1669 Kentsh Town Road 51 Andrew's Church 260 0.16 1675 Royal College Street 193 0.12 11409 Fortess Walk 262 0.16 KENTSN 1078 Kentsh Town Station 256 0.16 1699 Kentsh Town Station 250 0.16 1699 Kentsh Town Station 260 0.16 1699 Kentsh Town Station 260 0.16 1699 Kentsh Town Station 260 0.16 1699 Ke	WHETGF	4653	Athenaeum Road	338	0.21
9908 Friem Barnet Lane 233 0.14 9906 Derwent Crescent 221 0.20 1556 Finchley Park 407 0.25 80008 Ravensdale Avenue 261 0.16 9901 Tally ho Comer 327 0.20 NTFYBS 0C568 North Finchley bus Station 318 0.20 16114 Christchurch Avenue 432 0.27 61112 Granville Road 410 0.09 6108 Essex Park 348 0.22 2758 Long Lane 394 0.24 15677 Hendon Lane 397 0.25 15677 Hendon Lane 397 0.25 15677 Hendon Lane 397 0.25 12977 East End Road 203 0.13 16504 Manor View 172 0.11 16506 Basing Way 244 0.15 16508 Ossulton Way 285 0.18 16508 Ossulton Way 285 0.18 16510 Trinity Avenue 343 0.21 16511 Stanley Road 242 0.15 16512 Trinity Avenue 343 0.21 16513 Stanley Road 242 0.15 16742 Fairlawn Avenue 215 0.13 19877 The Bishops Avenue 215 0.13 19877 The Bishops Avenue 215 0.13 19871 North Hill 373 0.23 19871 North Hill 373 0.23 19873 Wootside Avenue 282 0.16 10660 Southwood Avenue 282 0.16 10799 Highgate Station 226 0.16 10799 Northwood Road 277 0.17 17999 Highgate Station 226 0.16 10799 Northwood Road 277 0.17 17999 Northwood Road 277 0.17 1799 Northwood Road 277 0.17 1799 Northwood Road 277 0.17 1797 Turllel Park Station 226 0.16 10860 Kentish Town Station 260 0.16 1099 Kentish Town Station 261 0.16 1099 Kentish Town Station 262 0.16 1099 Kentish Town Station 262 0.16 1091 Fortess Walk 262 0.16 1091 Road Fast Station 263 0.16 1092 Kentish Town Station 263 0.16 1094 Kentish Town Station 262 0.16 1097 Road 1.16 1.16 1.16 1.16 1098 Kentish Town Station 263 0.16 1098 Kentish Town Station 262 0.16 1097 Charles Station 262 0.16 1098 Kentish Town Station 262 0		9910	Oakleigh Road North	254	0.16
					0.14
1556 Finchley Park 207 0.25					
NTEYBS OCS88 North Finchley Bus Station 318 O.20					
NTFYBS OC568 North Finchley Bus Station 318 0.20 6114 Christchurch Avenue 432 0.27 6118 Essex Park 348 0.22 2758 Long Lane 394 0.24 FNCHCS 2760 Finchley Central Station 288 0.18 15677 Hendon Lane 397 0.25 2297 East End Road 203 0.13 34043 Holmwood Gardens 577 0.36 16504 Manor View 172 0.11 16506 Basing Way 244 0.15 33333 East Finchley Cemetery 337 0.21 16508 Ossulton Way 285 0.18 16511 Stanley Road 242 0.15 16512 High Road East Finchley 519 0.32 16513 Stanley Road 242 0.15 1674 Heigh Road East Finchley 519 0.32 1884125 Hijs Road East Finchley 519			Ravensdale Avenue	261	0.16
		9901	Tally Ho Corner	327	0.20
6112 Granville Road 140 0.09 6108 Essex Park 348 0.22 2758 Long Lane 394 0.24 15677 Hendon Lane 397 0.25 2297 East End Road 203 0.13 34043 Holmwood Gardens 577 0.36 16504 Manor View 172 0.11 16506 Basing Way 244 0.15 16508 Ossulton Way 285 0.18 16510 Trinitly Avenue 337 0.21 16511 Stahlep Road 242 0.15 16511 Stahlep Road 242 0.15 16512 High Road East Finchley 519 0.32 16513 Trinitly Avenue 109 0.07 16711 Park Park Park Park 16712 Park Park Park Park 16713 Park Park Park 16714 Park Park Park 16715 Park Park Park 16716 Park Park Park 16716 Park Park Park 16716 Park Park Park 16717 Park Park Park 16717 Park Park Park 16717 Park Park Park 16718 Park Park Park 16718 Park Park Park 16719 Park Park Park Park 16719 Park Park Park Park 16720 Park Park Park Park 16730 Park Park Park Park 16740 Park Park Park Park 16750 Park Park Park Park 16751 Park Park Park Park Park 16751 Park Park Park Park Park 16752 Park Park Park Park Park 16753 Park Park Park Park Park 16754 Park Park Park Park Park 16755 Park Park Park Park Park Park 16750 Park Park Park Park Park Park 16751 Park Park Park Park Park Park Park 16751 Park Park Park Park Park Park Park 16752 Park Park Park Park Park Park Park 16754 Park Park Park Park Park Park Park 16	NTFYBS	OC568	North Finchley Bus Station	318	0.20
6112 Granville Road 140 0.09 6108 Essex Park 348 0.22 2758 Long Lane 394 0.24 15677 Hendon Lane 397 0.25 2297 East End Road 203 0.13 34043 Holmwood Gardens 577 0.36 16504 Manor View 172 0.11 16506 Basing Way 244 0.15 16508 Ossulton Way 285 0.18 16510 Trinitly Avenue 337 0.21 16511 Stahlep Road 242 0.15 16511 Stahlep Road 242 0.15 16512 High Road East Finchley 519 0.32 16513 Trinitly Avenue 109 0.07 16711 Park Park Park Park 16712 Park Park Park Park 16713 Park Park Park 16714 Park Park Park 16715 Park Park Park 16716 Park Park Park 16716 Park Park Park 16716 Park Park Park 16717 Park Park Park 16717 Park Park Park 16717 Park Park Park 16718 Park Park Park 16718 Park Park Park 16719 Park Park Park Park 16719 Park Park Park Park 16720 Park Park Park Park 16730 Park Park Park Park 16740 Park Park Park Park 16750 Park Park Park Park 16751 Park Park Park Park Park 16751 Park Park Park Park Park 16752 Park Park Park Park Park 16753 Park Park Park Park Park 16754 Park Park Park Park Park 16755 Park Park Park Park Park Park 16750 Park Park Park Park Park Park 16751 Park Park Park Park Park Park Park 16751 Park Park Park Park Park Park Park 16752 Park Park Park Park Park Park Park 16754 Park Park Park Park Park Park Park 16		6114	Christchurch Avenue	432	0.27
FNCHCS 2768					
PRICHCS 2760 Finchley Central Station 288 0.18					
FNCHCS 2760					
15677					
2297	FNCHCS				
16504 Manor View 172 0.11					
16504		2297	East End Road	203	0.13
16506 Basing Way 244 0.15		34043	Holmwood Gardens	577	0.36
16506 Basing Way 244 0.15		16504	Manor View	172	0.11
16508 Ossulton Way 285 0.18					
16508					
16510					
16511			•		
BP4125					
10242		16511		242	0.15
PRIVIS 19877 Past Finchley Station 254 0.16 9877		BP4125	High Road East Finchley	519	0.32
9877 The Bishops Avenue 215 0.13 9873		10242	Fairlawn Avenue	109	0.07
9873 Woodside Avenue 314 0.20 9871 North Hill 373 0.23 4709 Highgate Wood 265 0.16 9869 Muswell Hill Road 262 0.16 10860 Southwood Avenue 282 0.18 11909 Northwood Road 277 0.17 9863 Langdon Park Road 234 0.15 9861 Waterlow Road 370 0.23 67 Whittington Hospital 186 0.12 ARCHJR 33985 Archway Station 344 0.21 11419 Pemberton Gardens 329 0.20 11417 Monnery Road 267 0.17 TFPKSN 4717 Tufnell Park Station 255 0.16 11413 Lady Somerset Road 332 0.21 11409 Fortess Walk 262 0.16 KENTSN 1078 Kentish Town Station 263 0.16 KENTSN 11392 Kentish Town Post Office 223 0.14 669 Kentish Town Road / St Andrew's Church 260 0.16 2675 Royal College Street 193 0.12 2675 Royal College Street 193 0.12 2675 Royal College Street 193 0.12 2676 Camden Gardens 272 0.17 CDTNSN 324 Camden Town Station 308 0.19 2666 Mornington Crescent Station 319 0.21 EUSTSN BP4524 Euston Bus Station 205 0.13 EUSTSN 29735 Great Russell Street 379 0.24 EUSTSN 3824 Leicster Square Station 205 0.13 EUSTSN 29735 Great Russell Street 379 0.24 EUSTSN 29735 Great Russell Street 379 0.24 EUSTSN 3824 Leicster Square Station 205 0.13 EUSTSN 3824 Leicster Square Station 205 0.13 EUSTSN 3824 Leicster Square Station 205 0.13 EUSTSN 29735 Great Russell Street 379 0.24 EUSTSN 3824 Leicster Square Station 256 0.16 EUSTSN 3824 Leicster Square	EFLYSN	27477	East Finchley Station	254	0.16
9873 Woodside Avenue 314 0.20 9871		9877	The Bishops Avenue	215	0.13
9871 North Hill 373 0.23 4709		9873			
HIGHSN 9869 Muswell Hill Road 265 0.16					
MIGHSN 9431					
HIGHSN 9431 Highgate Station 226 0.14 10860 Southwood Avenue 282 0.18 1909 Northwood Road 277 0.17 9863 Langdon Park Road 234 0.15 9861 Waterlow Road 370 0.23 67 Whittington Hospital 186 0.12 ARCHJR 33985 Archway Station 344 0.21 11419 Pemberton Gardens 329 0.20 11417 Monnery Road 267 0.17 TFPKSN 4717 Tufnell Park Station 255 0.16 11413 Lady Somerset Road 332 0.21 11409 Fortess Walk 262 0.16 KENTSN 1078 Kentish Town Post Office 223 0.14 669 Kentish Town Road / St Andrew's Church 260 0.16 669 Kentish Town Road / St Andrew's Church 260 0.16 669 Kentish Town Road / St Andrew's Church 260 0.16 669 Kentish Town Road / St Andrew's Church 260 0.16 669 Kentish Town Station 308 0.19 666 Mornington Crescent Station 308 0.19 666 Mornington Crescent Station 319 0.24 666 Mornington Crescent Station 339 0.21 EUSTSN 8P4524 Euston Bus Station 262 0.16 8341 Euston Station 339 0.21 EUSTSN 8P4524 Euston Bus Station 262 0.16 672 Euston Square Station 262 0.16 29674 University College Hospital 300 0.19 BP2167 Torrington Place 125 0.08 BP2167 Torrington Place 125 0.08 BP2167 Torrington Place 125 0.08 TCTRSN 29735 Great Russell Street 379 0.24 TCTRSN 8P5172 Cambridge Circus 631 0.39 LRSQSN 7824 Leicester Square Station 256 0.16 BP3536 St Martin's Place 209 0.13 LRSQSN 7824 Leicester Square Station 256 0.16 BP3536 St Martin's Place 209 0.13 TFSQWH 152 Whitehall / Trafalgar Square 224 0.14					
10860 Southwood Avenue 282 0.18					
1909 Northwood Road 277 0.17	HIGHSN	9431	Highgate Station	226	0.14
P863		10860	Southwood Avenue	282	0.18
Page		1909	Northwood Road	277	0.17
ARCHUR 33985 Archway Station 344 0.21 11419 Pemberton Gardens 329 0.20 11417 Monnery Road 267 0.17 TFPKSN 4717 Tufnell Park Station 255 0.16 11413 Lady Somerset Road 332 0.21 11409 Fortess Walk 262 0.16 KENTSN 1078 Kentish Town Station 263 0.16 KENTSN 1078 Kentish Town Post Office 223 0.14 669 Kentish Town Road / St Andrew's Church 260 0.16 2675 Royal College Street 193 0.12 33096 Camden Gardens 272 0.17 CDTNSN 324 Camden Gardens 272 0.17 CDTINSN 324 Camden Town Station 308 0.19 4666 Mornington Crescent Station 412 0.26 8341 Euston Station 339 0.21 EUSTSN BP4524 Euston Bus St		9863	Langdon Park Road	234	0.15
ARCHUR 33985 Archway Station 344 0.21 11419 Pemberton Gardens 329 0.20 11417 Monnery Road 267 0.17 TFPKSN 4717 Tufnell Park Station 255 0.16 11413 Lady Somerset Road 332 0.21 11409 Fortess Walk 262 0.16 KENTSN 1078 Kentish Town Station 263 0.16 KENTSN 11392 Kentish Town Post Office 223 0.14 669 Kentish Town Road / St Andrew's Church 260 0.16 33096 Camden Gardens 272 0.17 CDTNSN 324 Camden Gardens 272 0.17 CDTNSN 324 Camden Town Station 308 0.19 36859 Pratt Street 379 0.24 666 Mornington Crescent Station 412 0.26 8341 Euston Station 339 0.21 EUSTSN BP4524 Euston Bus Station <td></td> <td>9861</td> <td>Waterlow Road</td> <td>370</td> <td>0.23</td>		9861	Waterlow Road	370	0.23
ARCHUR 33985 Archway Station 344 0.21 11419 Pemberton Gardens 329 0.20 11417 Monnery Road 267 0.17 TFPKSN 4717 Tufnell Park Station 255 0.16 11413 Lady Somerset Road 332 0.21 11409 Fortess Walk 262 0.16 KENTSN 1078 Kentish Town Station 263 0.16 KENTSN 11392 Kentish Town Post Office 223 0.14 669 Kentish Town Road / St Andrew's Church 260 0.16 33096 Camden Gardens 272 0.17 CDTNSN 324 Camden Gardens 272 0.17 CDTNSN 324 Camden Town Station 308 0.19 36859 Pratt Street 379 0.24 666 Mornington Crescent Station 412 0.26 8341 Euston Station 339 0.21 EUSTSN BP4524 Euston Bus Station <td></td> <td>67</td> <td>Whittington Hospital</td> <td>186</td> <td>0.12</td>		67	Whittington Hospital	186	0.12
11419	ARCHIR				
TEPKSN			,,		
TFPKSN 4717 Tufnell Park Station 255 0.16 11413 Lady Somerset Road 332 0.21 11409 Fortess Walk 262 0.16 KENTSN 1078 Kentish Town Station 263 0.16 11392 Kentish Town Post Office 223 0.14 669 Kentish Town Road / St Andrew's Church 260 0.16 2675 Royal College Street 193 0.12 33096 Camden Gardens 272 0.17 CDTNSN 324 Camden Town Station 308 0.19 36859 Pratt Street 379 0.24 666 Mornington Crescent Station 412 0.26 8343 Aldenham Street 405 0.25 8341 Euston Station 339 0.21 EUSTSN BP4524 Euston Bus Station 205 0.13 672 Euston Bus Station 262 0.16 29674 University College Hospital 300 0.19 <					
11413	TERMO				
Tensor T	TFPKSN				
KENTSN 1078 Kentish Town Station 263 0.16 11392 Kentish Town Post Office 223 0.14 669 Kentish Town Road / St Andrew's Church 260 0.16 2675 Royal College Street 193 0.12 33096 Camden Gardens 272 0.17 CDTNSN 324 Camden Town Station 308 0.19 36859 Pratt Street 379 0.24 666 Mornington Crescent Station 412 0.26 8343 Aldenham Street 405 0.25 8341 Euston Station 339 0.21 EUSTSN BP4524 Euston Bus Station 205 0.13 672 Euston Square Station 262 0.16 BP2167 Torrington Place 125 0.08 29676 Chenies Street 229 0.14 TCTRSN 29735 Great Russell Street 379 0.24 TESQSN 7824 Leicester Square Station		11413	Lady Somerset Road	332	0.21
11392 Kentish Town Post Office 223 0.14		11409	Fortess Walk	262	0.16
CDTNSN 324 Camden Town Road / St Andrew's Church 260 0.16	KENTSN	1078	Kentish Town Station	263	0.16
2675 Royal College Street 193 0.12 33096 Camden Gardens 272 0.17 CDTNSN 324 Camden Town Station 308 0.19 36859 Pratt Street 379 0.24 666 Mornington Crescent Station 412 0.26 8343 Aldenham Street 405 0.25 8341 Euston Station 339 0.21 EUSTSN BP4524 Euston Bus Station 205 0.13 672 Euston Square Station 262 0.16 29674 University College Hospital 300 0.19 BP2167 Torrington Place 125 0.08 29676 Chenies Street 229 0.14 TCTRSN 29735 Great Russell Street 379 0.24 BP5172 Cambridge Circus 631 0.39 LRSQSN 7824 Leicester Square Station 256 0.16 BP3536 St Martin's Place 209 0.13 LRSQSN 143 Trafalgar Square / Charing Cross Stn 201 0.12 TFSQWH 152 Whitehall / Trafalgar Square 224 0.14		11392	Kentish Town Post Office	223	0.14
2675 Royal College Street 193 0.12 33096 Camden Gardens 272 0.17 CDTNSN 324 Camden Town Station 308 0.19 36859 Pratt Street 379 0.24 666 Mornington Crescent Station 412 0.26 8343 Aldenham Street 405 0.25 8341 Euston Station 339 0.21 EUSTSN BP4524 Euston Bus Station 205 0.13 672 Euston Square Station 262 0.16 29674 University College Hospital 300 0.19 BP2167 Torrington Place 125 0.08 29676 Chenies Street 229 0.14 TCTRSN 29735 Great Russell Street 379 0.24 BP5172 Cambridge Circus 631 0.39 LRSQSN 7824 Leicester Square Station 256 0.16 BP3536 St Martin's Place 209 0.13 LRSQSN 143 Trafalgar Square / Charing Cross Stn 201 0.12 TFSQWH 152 Whitehall / Trafalgar Square 224 0.14				260	
33096 Camden Gardens 272 0.17					
CDTNSN 324 Camden Town Station 308 0.19 36859 Pratt Street 379 0.24 666 Mornington Crescent Station 412 0.26 8343 Aldenham Street 405 0.25 8341 Euston Station 339 0.21 EUSTSN BP4524 Euston Bus Station 205 0.13 672 Euston Square Station 262 0.16 29674 University College Hospital 300 0.19 BP2167 Torrington Place 125 0.08 29676 Chenies Street 229 0.14 TCTRSN 29735 Great Russell Street 379 0.24 BP5172 Cambridge Circus 631 0.39 LRSQSN 7824 Leicester Square Station 256 0.16 BP3536 St Martin's Place 209 0.13 143 Trafalgar Square / Charing Cross Stn 201 0.12 TFSQWH 152 Whitehall / Trafalgar Square 22					
36859 Pratt Street 379 0.24	CDTMC				
BASSA Aldenham Street 405 0.25	CDINSN				
B343					
B341 Euston Station 339 0.21		666	Mornington Crescent Station	412	0.26
EUSTSN BP4524 Euston Bus Station 205 0.13 672 Euston Square Station 262 0.16 29674 University College Hospital 300 0.19 BP2167 Torrington Place 125 0.08 29676 Chenies Street 229 0.14 TCTRSN 29735 Great Russell Street 379 0.24 BP5172 Cambridge Circus 631 0.39 LRSQSN 7824 Leicester Square Station 256 0.16 BP3536 St Martin's Place 209 0.13 143 Trafalgar Square / Charing Cross Stn 201 0.12 TFSQWH 152 Whitehall / Trafalgar Square 224 0.14		8343	Aldenham Street	405	0.25
1		8341	Euston Station	339	0.21
1	EUSTSN	BP4524	Euston Bus Station	205	0.13
29674 University College Hospital 300 0.19 BP2167 Torrington Place 125 0.08 29676 Chenies Street 229 0.14 TCTRSN 29735 Great Russell Street 379 0.24 BP5172 Cambridge Circus 631 0.39 LRSQSN 7824 Leicester Square Station 256 0.16 BP3536 St Martin's Place 209 0.13 143 Trafalgar Square / Charing Cross Stn 201 0.12 TFSQWH 152 Whitehall / Trafalgar Square 224 0.14					
BP2167 Torrington Place 125 0.08 29676 Chenies Street 229 0.14 TCTRSN 29735 Great Russell Street 379 0.24 BP5172 Cambridge Circus 631 0.39 LRSQSN 7824 Leicester Square Station 256 0.16 BP3536 St Martin's Place 209 0.13 143 Trafalgar Square / Charing Cross Stn 201 0.12 TFSQWH 152 Whitehall / Trafalgar Square 224 0.14					
1967 Chenies Street 229 0.14					
TCTRSN 29735 Great Russell Street 379 0.24 BP5172 Cambridge Circus 631 0.39 LRSQSN 7824 Leicester Square Station 256 0.16 BP3536 St Martin's Place 209 0.13 143 Trafalgar Square / Charing Cross Stn 201 0.12 TFSQWH 152 Whitehall / Trafalgar Square 224 0.14					
LRSQSN 7824 Leicester Square Station 256 0.16 BP3536 St Martin's Place 209 0.13 143 Trafalgar Square / Charing Cross Stn 201 0.12 TFSQWH 152 Whitehall / Trafalgar Square 224 0.14					
LRSQSN 7824 Leicester Square Station 256 0.16 BP3536 St Martin's Place 209 0.13 143 Trafalgar Square / Charing Cross Stn 201 0.12 TFSQWH 152 Whitehall / Trafalgar Square 224 0.14	TCTRSN	29735	Great Russell Street	379	0.24
BP3536 St Martin's Place 209 0.13 143 Trafalgar Square / Charing Cross Stn 201 0.12 TFSQWH 152 Whitehall / Trafalgar Square 224 0.14		BP5172	Cambridge Circus	631	0.39
BP3536 St Martin's Place 209 0.13 143 Trafalgar Square / Charing Cross Stn 201 0.12 TFSQWH 152 Whitehall / Trafalgar Square 224 0.14	LRSQSN	7824	Leicester Square Station	256	0.16
143 Trafalgar Square / Charing Cross Stn 201 0.12 TFSQWH 152 Whitehall / Trafalgar Square 224 0.14					
TFSQWH 152 Whitehall / Trafalgar Square 224 0.14					
		143	managar square / Charling Cross Stfl	201	0.12
	TECOME		Militaball / Tarfalana	224	0.44
	TFSQWH		Whitehall / Trafalgar Square	224	0.14

		BACK DIRECTION		
Timing Point				
Code	Stop Number BP3504	Stop Name Trafalgar Sq / Charing Cross Stn	Metres	Miles
LRSQSN	7823	Leicester Square Station	286	0.18
	37643	Cambridge Circus	228	0.14
TCTRSN	29684 166	Denmark Street Tottenham Court Road Station	215 350	0.13
ICINSIN	BP2028	Percy Street	215	0.22
	660	Goodge Street Station	288	0.18
	8348	Warren Street Station	375	0.23
EUSTSN	673 36512	Euston Square Station Euston Station	221 455	0.14
LUSTSIN	8342	Euston Station / Eversholt Street	227	0.14
	8344	Aldenham Street	368	0.23
	14639	Mornington Crescent Station	534	0.33
	BP765 34182	Camden High Street Camden Town Station	255 234	0.16 0.15
CDTNSN	20407	Camden Town / Kentish Town Road	231	0.14
	2674	Hawley Road	244	0.15
	668	Prince Of Wales Road	443	0.28
KENTSN	11391 1077	Kentish Town Post Office Kentish Town Station	306 301	0.19
KENTON	11408	Fortess Walk	236	0.19
	11412	Lady Somerset Road	187	0.12
TFPKSN	79	Tufnell Park Station	150	0.09
	BP1345 11416	Junction Road Monnery Road	194 203	0.12
	11410	Pemberton Gardens	272	0.13
ARCHJR	12619	Archway Station / Junction Road	336	0.21
	36803	Archway Station / Highgate Hill	115	0.07
	33982 9862	Archway Road / Tollhouse Road Waterlow Road	195 190	0.12 0.12
	9864	Langdon Park Road	441	0.12
	1908	Northwood Road	276	0.17
HIGHSN	9432	Highgate Station	389	0.24
	4710 9872	Muswell Hill Road Talbot Road / North Hill	216 388	0.13 0.24
	9874	Woodside Avenue	528	0.33
	9878	The Bishops Avenue	488	0.30
EFLYSN	14632 4651	East Finchley Station Fairlawn Avenue	146 224	0.09 0.14
	16512	Abbots Gardens	546	0.14
	16509	Trinity Avenue	321	0.20
	16507	Ossulton Way	447	0.28
	33334 16505	East Finchley Cemetery Basing Way	174 401	0.11 0.25
	16503	Manor View	242	0.25
	34042	Holmwood Gardens	230	0.14
	16501	Church End	320	0.20
ENCHCS	2764	Hendon Lane	392	0.24
FNCHCS	2763 2761	Dollis Park Finchley Central Station	147 266	0.09
	2759	Long Lane	391	0.24
	6109	Essex Park	328	0.20
	6113 6117	Granville Road Woodberry Grove	244 350	0.15 0.22
NTFYBL	1023	Tally Ho Corner	327	0.20
	8745	Torrington Park	338	0.21
	9903	Ravensdale Avenue	141	0.09
	1555 BP247	Finchley Park Derwent Crescent	336 322	0.21 0.20
	9907	Swan Lane	242	0.15
	9909	Oakleigh Road North	244	0.15
WHETGF	3295 9912	Athenaeum Road Chandos Avenue	353 240	0.22
	9912 9914	Buckingham Avenue	265	0.15 0.16
	9916	Friern Mount Drive	190	0.12
	9918	Walfield Avenue	200	0.12
	1184 9920	Lyonsdown Road Dinsdale Gardens	391 261	0.24 0.16
	1334	Barnet Odeon	322	0.16
	9922	Underhill	405	0.25
HBARSN	35632	High Barnet Station	379	0.24
BRNTHS	9926	Fitzjohn Avenue	301	0.19
T	OTAL ROUTE MILE	AGE - BACK DIRECTION	21006	13.05
			metres	miles